


Combined and Separate Sewers

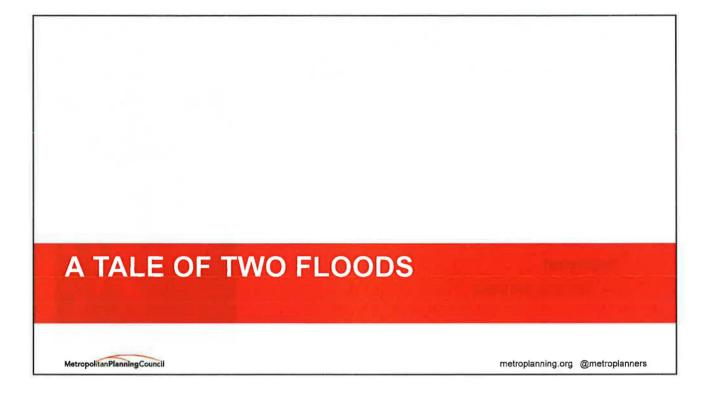
- Chicago = Mostly combined
- Suburbs = Mostly separated
- Combined
 - Overflows to rivers
 - Backups
 - Deep Tunnel System
- Separated
 - Infiltration and Inflow



MetropolitanPlanningCouncil

metroplanning.org @metroplanners

<section-header><section-header><section-header><image><image><image>

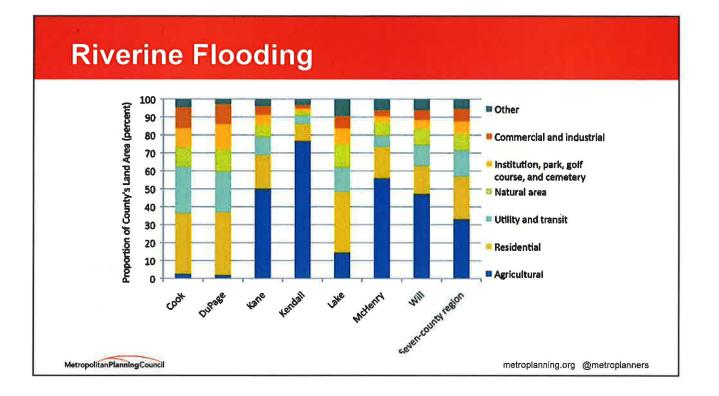


Riverine Flooding

- Natural = Flat & Clay
- Developed = Flat & Asphalt

MetropolitanPlanningCouncil





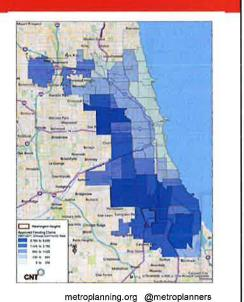


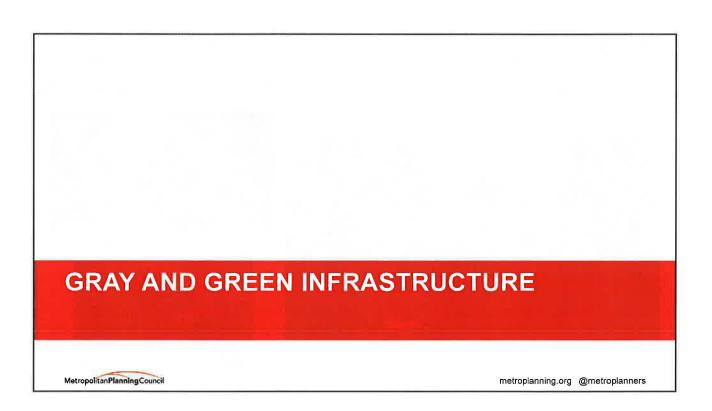
"Urban flooding"

- No relationship between flooding and "floodplain"
- Avg. claim of \$4,272

MetropolitanPlanningCouncil

 But many homes are not insured






Gray and Green in Chicago



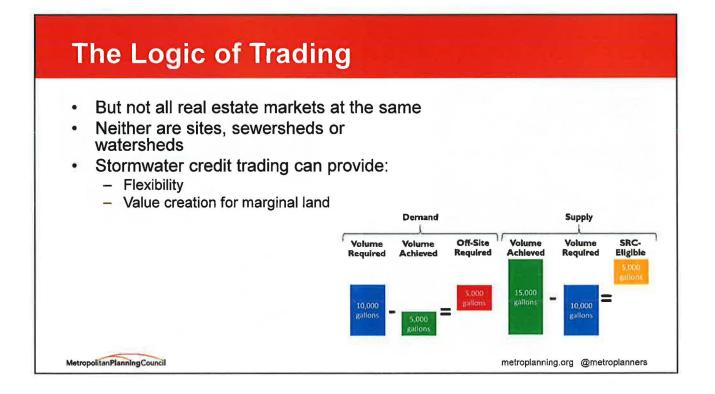
Leveraging Private Real Estate Development

 Stormwater ordinances compel green and gray infrastructure





metroplanning.org @metroplanners




Infrastructure is Infrastructure

Funding long-term maintenance vs. volunteers








Great Rivers Chicago


- A comprehensive vision for Chicago's three rivers
 - Inviting
 - Productive
 - Living

MetropolitanPlanningCouncil



metroplanning.org @metroplanners

Great Rivers Chicago



Great Rivers Chicago

Putting the Our in Our Great Rivers



