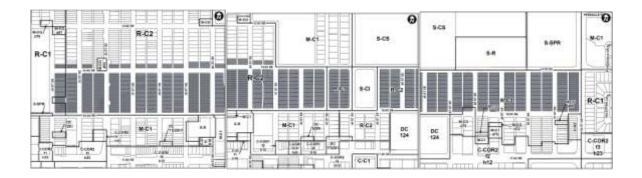
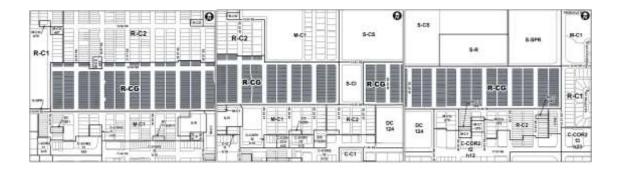
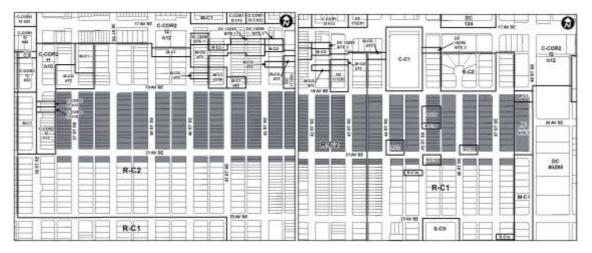
- From: Residential-One Dwelling (R-C1) District and Residential Contextual One / Two Dwelling (R-C2) District
- To: Residential Grade-Oriented Infill (R-CG) District



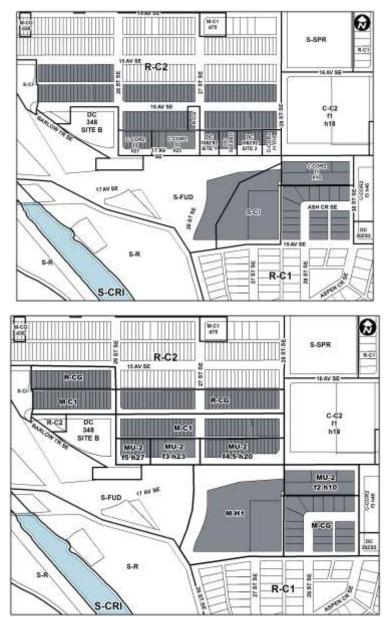


- From: Residential One Dwelling (R-C1) District, Residential Contextual One / Two Dwelling (R-C2) District and DC Direct Control District
- To: Residential Grade-Oriented Infill (R-CG) District and Multi-Residential Contextual Low Profile (M-C1) District

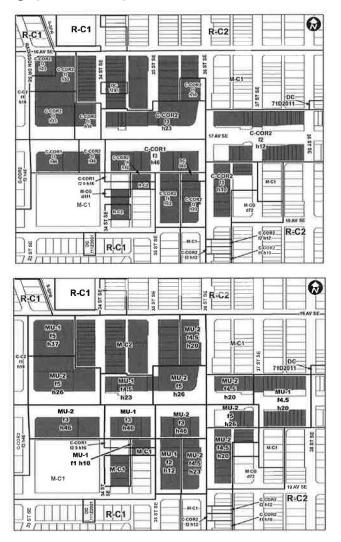


	C2		CCI	
¥CI 00081 -11- -312-	R-CG	R-CG		NAME OF
21 AV XL	RC2	8 9 9 9 9 9 9 9 9 9 9 9 9 9 9 9 9 9 9 9	Rect	2 5 5 5 6 2795

- From: Residential One Dwelling (R-C1) District, Residential Contextual One / Two Dwelling (R-C2) District, DC Direct Control District, Multi-Residential – Contextual-Oriented (M-CG) District, Commercial – Corridor 2 (C-COR2) District and Special Purpose – Community Institution District (S-C1) District
- To: Residential Grade-Oriented Infill (R-CG) District, Multi-Residential Contextual-Oriented (M-CG) District, Multi-Residential – Contextual Low Profile (M-C1) District, Multi-Residential – High Density Low Rise (M-H1) District, Mixed Use – Active Frontage (MU-2f2.0h10) District, Mixed Use – Active Frontage (MU-2f3.0h23) District, Mixed Use -Active Frontage (MU-2f3.0h27) District and Mixed Use - Active Frontage (MU-2f4.5h20) District



- From: Residential-Contextual One/Two Dwelling (R-C2) District, Multi-Residential Contextual Grade-Oriented (M-CG d111) District, Commercial Corridor 1 f3h46 (C-COR1 f3.0h46) District, Commercial Corridor 2 f1h10 (C-COR2 f1.0h10) District, Commercial Corridor 2 f1h12 (C-COR2 f1.0h12) District, Commercial Corridor 2 f2h23 (C-COR2 f2.0h23) District, Commercial Corridor 2 f3h23 (C-COR2 f3.0h23) District, Commercial Corridor 2 f3h33 (C-COR2 f3.0h33) District, Commercial Corridor 2 f3h46 (C-COR2 f3.0h46) District, Direct Control (DC7Z81) District
- To: Multi-Residential Contextual Low Profile (M-C1) District, Multi-Residential Contextual Medium Profile District (M-C2), Mixed Use - General (MU-1 f1.0h10) Mixed Use - General (MU-1 f2.0h12) District, Mixed Use - General (MU-1 f3.0h46) District, Mixed Use - General (MU-1 f4.5h20) District, Mixed Use - General (MU-1 f4.5h23) District, Mixed Use - General (MU-1 f5.0h37) District, Mixed Use - Active Frontage (MU-2 f3.0h46) District, Mixed Use - Active Frontage (MU-2 f4.5h20) District, Mixed Use - Active Frontage (MU-2 f4.5h23) District, Mixed Use - Active Frontage (MU-2 f5.0h26) District




Bylaw 5

 From: Residential-Contextual One/Two Dwelling (R-C2) District, Multi-Residential - Contextual Low Profile (M-C1) District, Multi-Residential - Contextual Low Profile (M-C1d55) District, Multi-Residential - Contextual Low Profile (M-C1d100) District, Multi-Residential - Contextual Grade-Oriented (M-CGd72) District, Commercial - Corridor 1 (C-COR1f2.0h12) District, Commercial -Corridor 1 (C-COR1f3.5h22) District, Commercial - Corridor 2 (C-COR2f2.0h12) District, Direct Control (DC13Z95) District, , Direct Control (DC117Z82) District, Direct Control (DC172Z81) District, Direct Control (DC71D2011) District, Direct Control (DC6Z99) District,

Commercial - Neighbourhood2(C-N2) District

To:Multi-Residential - Contextual Low Profile (M-C1) District, Mixed Use - General Frontage (MU-1f3.0h16) District, Mixed Use - General Frontage (MU-1 f4.5h20) District, Mixed Use - ActiveFrontage (MU-2 f4.5h20) District, Mixed Use - Active Frontage (MU-2 f4.5h22) District



- From: Residential One Dwelling (R-C1) District, Residential Contextual One / Two Dwelling (R-C2) District, Multi-Residential – Contextual-Oriented (M-CG) District, DC Direct Control District, Commercial – Neighbourhood 2 (C-N2) District and Commercial – Corridor 2 (C-COR2) District
- To: Multi-Residential Contextual Low Profile (M-C1) District, Mixed Use General (MU-1f3.0h16) District, Mixed Use - General (MU-1f4.5h20) District and Mixed Use - Active Frontage (MU-2f3.0h16) District

