

PUD2018-1282 ATTACHMENT 10

BYLAW NUMBER 92P2018

BEING A BYLAW OF THE CITY OF CALGARY TO AMEND THE ALBERT PARK/RADISSON HEIGHTS AREA REDEVELOPMENT PLAN BYLAW 15P88

WHEREAS it is desirable to amend the Albert Park/Radisson Heights Area Redevelopment Plan Bylaw 15P88, as amended;

AND WHEREAS Council has held a public hearing as required by Section 692 of the *Municipal Government Act*, R.S.A. 2000, c.M-26, as amended:

NOW, THEREFORE, THE COUNCIL OF THE CITY OF CALGARY ENACTS AS FOLLOWS:

- 1. The Albert Park/Radisson Heights Area Redevelopment Plan attached to and forming part of Bylaw 15P88, as amended, is hereby further amended as follows:
 - (a) In the Preface, after the last paragraph insert a new paragraph as follow.
 - "The Municipal Government Act (MGA) outlines the purpose and scope of powers for municipalities. The Forest Lawn Area Redevelopment Plan is a statutory document that designates an area within the city for redevelopment. The Forest Lawn Area Redevelopment Plan (referred to as 'this Plan') must be read in conjunction with the Municipal Development Plan (MDP) Volume 1 and Volume 2 Part 3: The Developed Areas Guidebook (the Guidebook) (see Map 1 for the area that is subject to the Guidebook), the Calgary Transportation Plan (CTP) and other City of Calgary policy and guiding documents, unless otherwise indicated. In the event of a discrepancy between this Plan and the Guidebook, the policy of the Guidebook will prevail."
 - (b) Delete Section 1.1 Study Boundaries in its entirety and replace with the following:
 - "The boundaries of the Albert Park/Radisson Heights Area Redevelopment Plan (A.R.P.) are illustrated on Map 1.
 - (c) Delete the existing Map 1 entitled "Action Plan" and the associated Action Plan boxes and text.
 - (d) Delete the existing Map 2 entitled "Study Area" and replace with the revised Map 1 entitled "Study Area", as attached as Schedule A.
 - (e) Delete the existing Map 3 entitled "Residential Character Areas" and replace with the revised Map 2 entitled "Residential Character Areas", as attached as Schedule B.

PROPOSED

BYLAW NUMBER 92P2018

- (f) Delete Section 2.1.1.2 Medium Density Residential in its entirety
- (g) Delete the existing Map 4 entitled "Commercial/Residential Boundary".
- (h) In Section 2.1 Delete the existing Map 5 entitled "Residential Sites Requiring Implementation Action" and replace with the revised Map 3 entitled "Land Use", as attached as Schedule C.
- (i) In Section 2.1.5 Implementation, following the Implementation Chart add a new Map 4 entitled "Residential Sites Requiring Implementation Action", as attached as Schedule D.
- (j) In Section 2.1.5 Implementation delete the words "Map 5" and replace with "Map 4".
- (k) In Section 2.1.5 Implementation Chart delete the text for sites 4 and 5.
- (I) Delete section 2.2 Commercial and all subsections in their entirety.
- (m) Delete the existing Map 6 entitled "Commercial Sites Requiring Implementation Action".
- (n) Delete existing Map 7 entitled "Traffic Shortcutting Route" and replace with the revised Map 5 entitled "Traffic Shortcutting Route", as attached as Schedule E.
- (o) Delete existing Map 8 entitled "Transportation System" and replace with the revised Map 6 entitled "Transportation System", as attached as Schedule F.
- (p) Delete existing Map 9 entitled "Sites Requiring Transportation Improvements" and replace with the revised Map 7 entitled "Sites Requiring Transportation Improvements", as attached as Schedule G.
- (q) Delete existing Map 10 entitled "Open Space Sites Requiring Implementation Action" and replace with the revised Map 8 entitled "Open Space Sites Requiring Implementation Action", as attached as Schedule H.



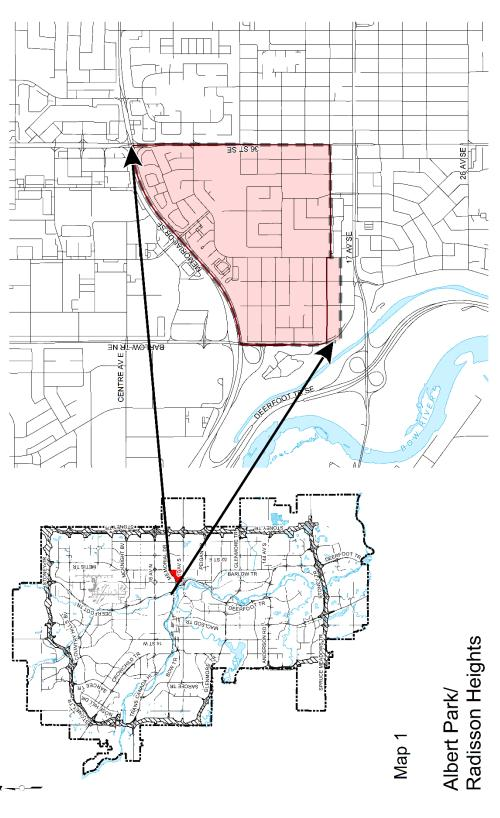
2. This Bylaw comes into force	e on the date it is passed.	
READ A FIRST TIME ON		
READ A SECOND TIME ON		
READ A THIRD TIME ON		
	MAYOR	
	SIGNED ON	
	CITY CLERK	
	SIGNED ON	

PROPOSED

BYLAW NUMBER 92P2018

SCHEDULE A

Approved: 15P88 Amended: 3P2013

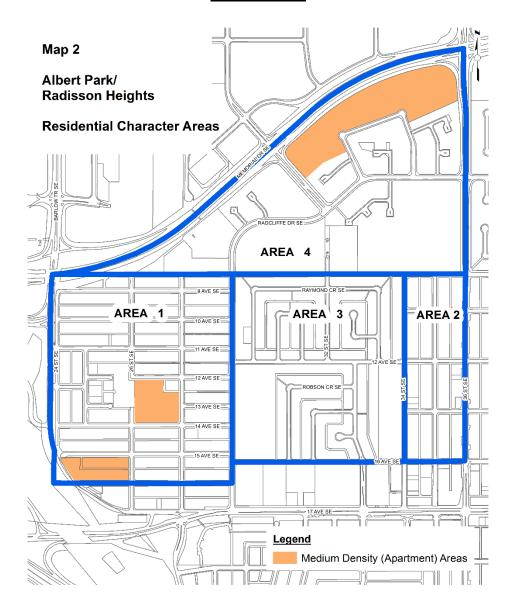


Study Area

This map is conceptual only. No measurements of distances or areas should be taken from this map.



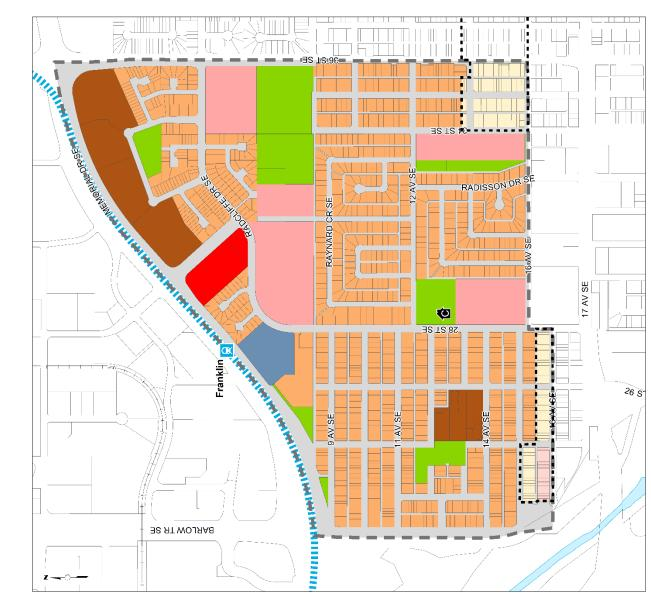
SCHEDULE B





SCHEDULE C

Radisson Heights Medium Density Residential --- Main Street Area Open Space, Park, School or Community Facility Low Density Residential Neighourhood - Limited Community - Mid-Rise Plan Area Boundary Albert Park / Community Hall IIII LRT Alignment 200 Metres Park 'n' Ride Land Use LRT Station Commercial Мар 3 100 Land Use Ø





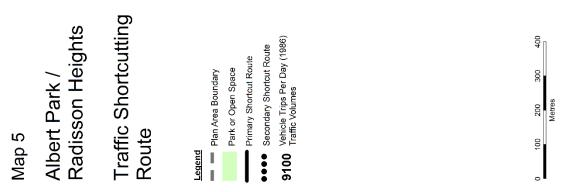
SCHEDULE D

Residential Sites Requiring Implementation Action 400 Radisson Heights Open Space, Park, School or Community Facility 300 Plan Area Boundary RM-4 & R-2 to R-1 R-2 & DC (RM-4/75) Special Policy Area Albert Park/ LRT Alignment 200 DC to R-2 R-1 to R-2 School 100 Legend





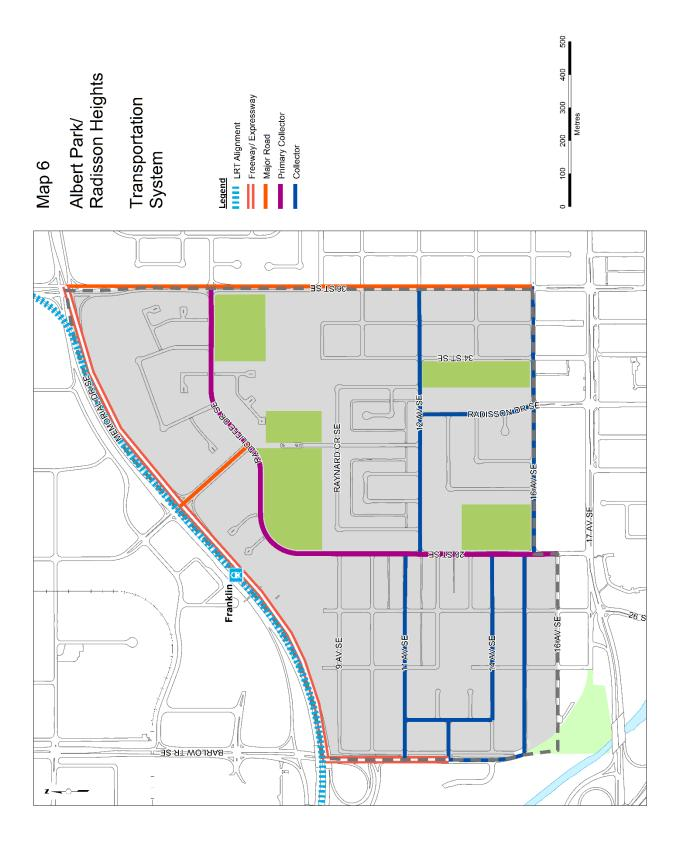
SCHEDULE E





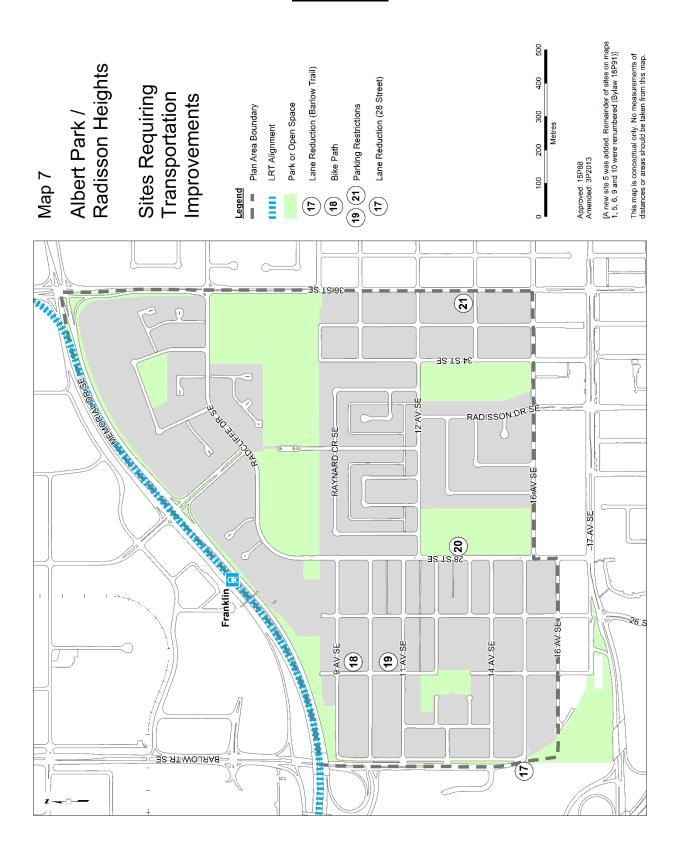


SCHEDULE F





SCHEDULE G





SCHEDULE H

