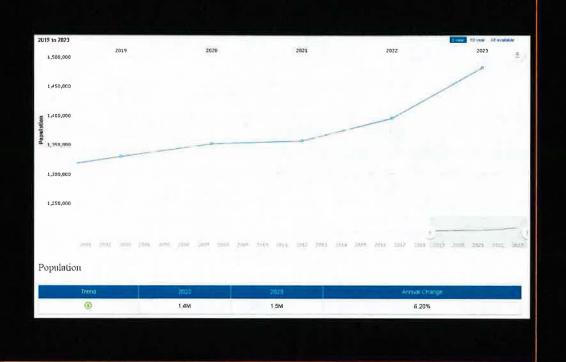
# Request for Council to Fund Traffic Calming in Garrison Woods

November 18, 2024

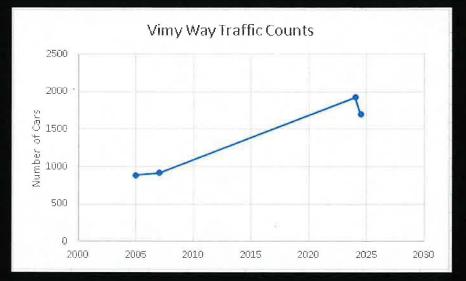
# Calgary's Population Growth

Calgary's population has grown 13.4% in the last 5 years.



# Garrison Woods Traffic Growth

- Inner city communities take a disproportionate amount of new densification and redevelopment to accommodate a population burst and traffic safety in these areas needs to be considered.
- For example, traffic counts on Vimy Way in Garrison Woods have increased 118% since 2005.



## **Garrison Woods**

- Garrison Woods is built on a former Canadian Forces Base and is a heritage community in Calgary that honours an important part of Canada's history.
- Garrison Woods is a small neighborhood that is home to 3 schools, numerous playgrounds and 2 elderly residential facilities. It also houses multiple green spaces, a sports facility and a museum.
- Garrison Woods has homes of all varieties, single family homes, condos/apartments, row houses, townhomes and refurbished former military houses.

## Garrison Woods Map



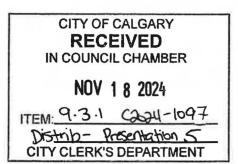
ĥ

Å

#### = School

- = Elderly residence
- = Playground
- = Sports facility
- ↑↑ = Museum





## **Garrison Woods**

- Garrison Woods is exactly the kind of community a city should be proud of.
  - It is home to single folks, families, seniors, students and countless dogs and cats (even the coyote and bobcat variety) and preserves an important part of Canada's history.
  - It was intended to be a bikeable, pedestrian friendly neighborhood, where people can enjoy the amenities and read the historical plaques without cars running them over.

## **Crowchild Trail Access from South Calgary**

- Crowchild Trail can be accessed via 33<sup>rd</sup> Avenue, 50<sup>th</sup>
  Avenue and Flanders Avenue (through Garrison Woods).
- 33<sup>rd</sup> and 50<sup>th</sup> Avenues have multiple traffic controls and are designed to handle busy traffic.
  - 33<sup>rd</sup> Avenue has been funded by Main Streets to improve traffic safety/walkability.
  - 50<sup>th</sup> Avenue is being funded by Mobility Safety and Community Improvements – Pathway and Bikeway Plan to improve traffic safety/walkability.
  - Businesses benefit from walking/vehicle/biking traffic.

# **Garrison Woods Cut Through**

- Garrison Woods has next to nothing for traffic controls/calming/slowing/reduction and as a result, it has become a throughfare of cut through traffic.
- Google Maps knows there is nothing to slow drivers down through this neighborhood cut through.
- Garrison Woods has its own challenges with the multiple schools in close proximity and high number of elderly/student pedestrians.
  - School 1 (grades 3-9) is for students with complex learning disabilities
  - Schools 2 and 3 (each large K-12) have undergone significant expansions
- Cut through traffic needs to be calmed/reduced to allow it to be useable for people without fear of being run down.
- High volumes of cut through traffic directed away from 33<sup>rd</sup> and 50<sup>th</sup> Avenues does not benefit a residential/school neighbourhood, it is an accident waiting to happen.

## **Request to Council**

- The houses on the stretch of Vimy Way between 20<sup>th</sup> street and St. Julien Dr. have signed a petition for traffic calming.
- Please fund traffic calming/reduction in Garrison Woods.
- Traffic calming in Garrison Woods would go a long way to restoring faith that the City is considering traffic safety in its growth plans.

