

Public Hearing of Council

Agenda Item: 7.2.26



LOC2022-0226 / CPC2023-0812 Land Use Amendment

October 3, 2023

CITY OF CALGARY

RECEIVED
IN COUNCIL CHAMBER

OCT 0 3 2023

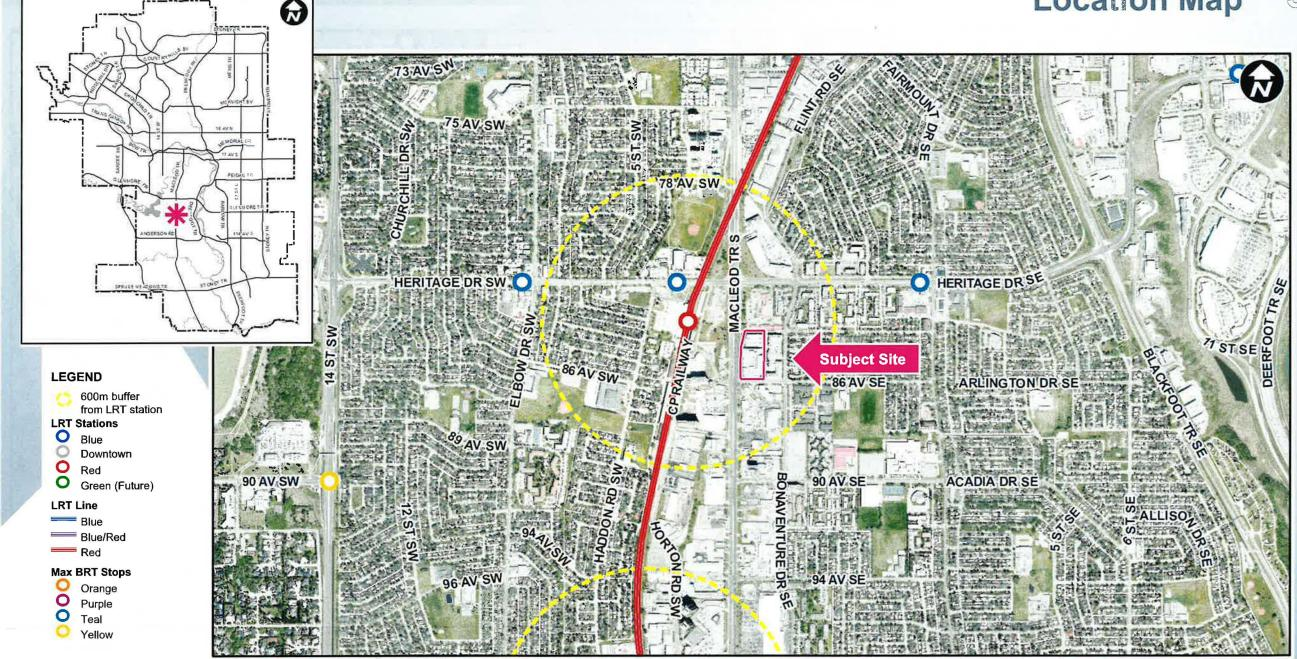
DISTRIB-Presentation
CITY CLERK'S DEPARTMENT

ISC: Unrestricted

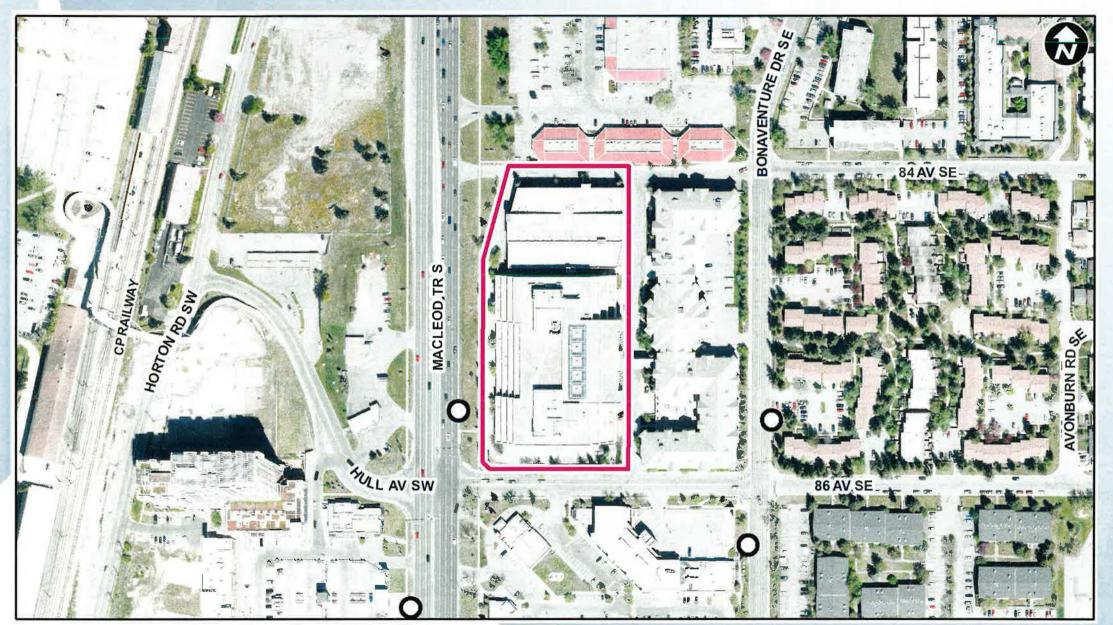
Calgary Planning Commission's Recommendation:

That Council:

Give three readings to **Proposed Bylaw 185D2023** for the redesignation of 1.84 hectares ± (4.55 acres ±) located at 8390 and 8500 Macleod Trail SE (Plan 8311110, Lot B; Plan 1233LK, Block B, Lot 4) from Commercial – Corridor 3 (C-COR3f1.54h19) District **to** Commercial – Corridor 1 (C-COR1f2.0h19) District.



Location Map



LEGEND

600m buffer from LRT station

LRT Stations

Blue

Downtown

Red

Green (Future)

LRT Line

Blue

Blue/Red

Red

Max BRT Stops

Orange

O Purple

O Teal

Yellow

O Bus Stop

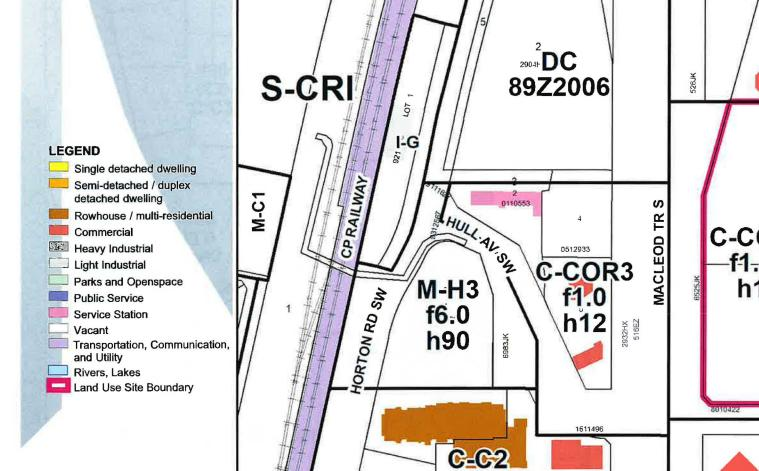
Parcel Size:

1.84 ha

Surrounding Land Use

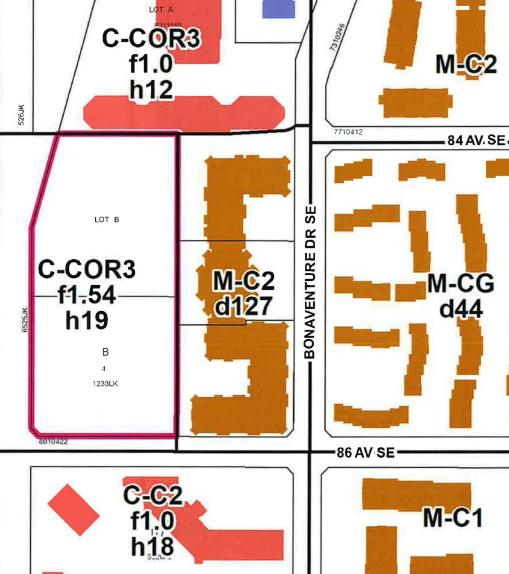


AVONBURN RD &

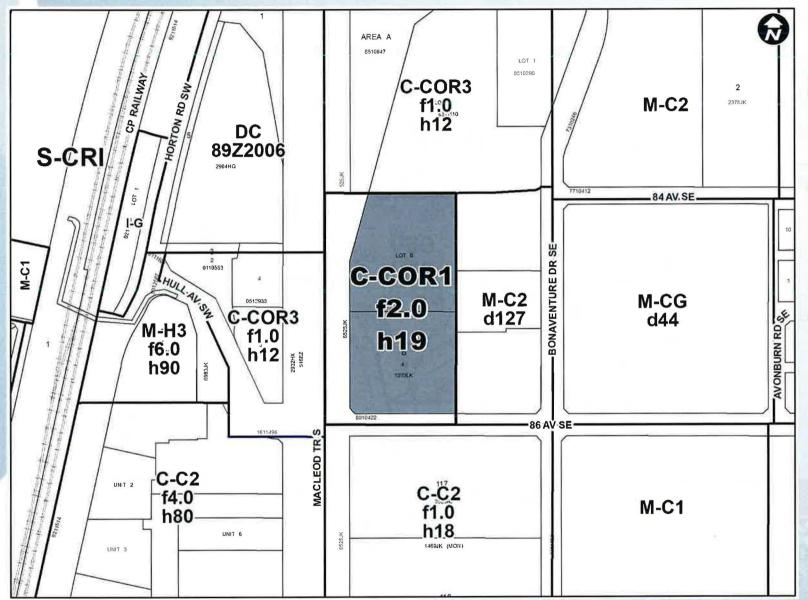


f4.0

h80



Proposed Land Use



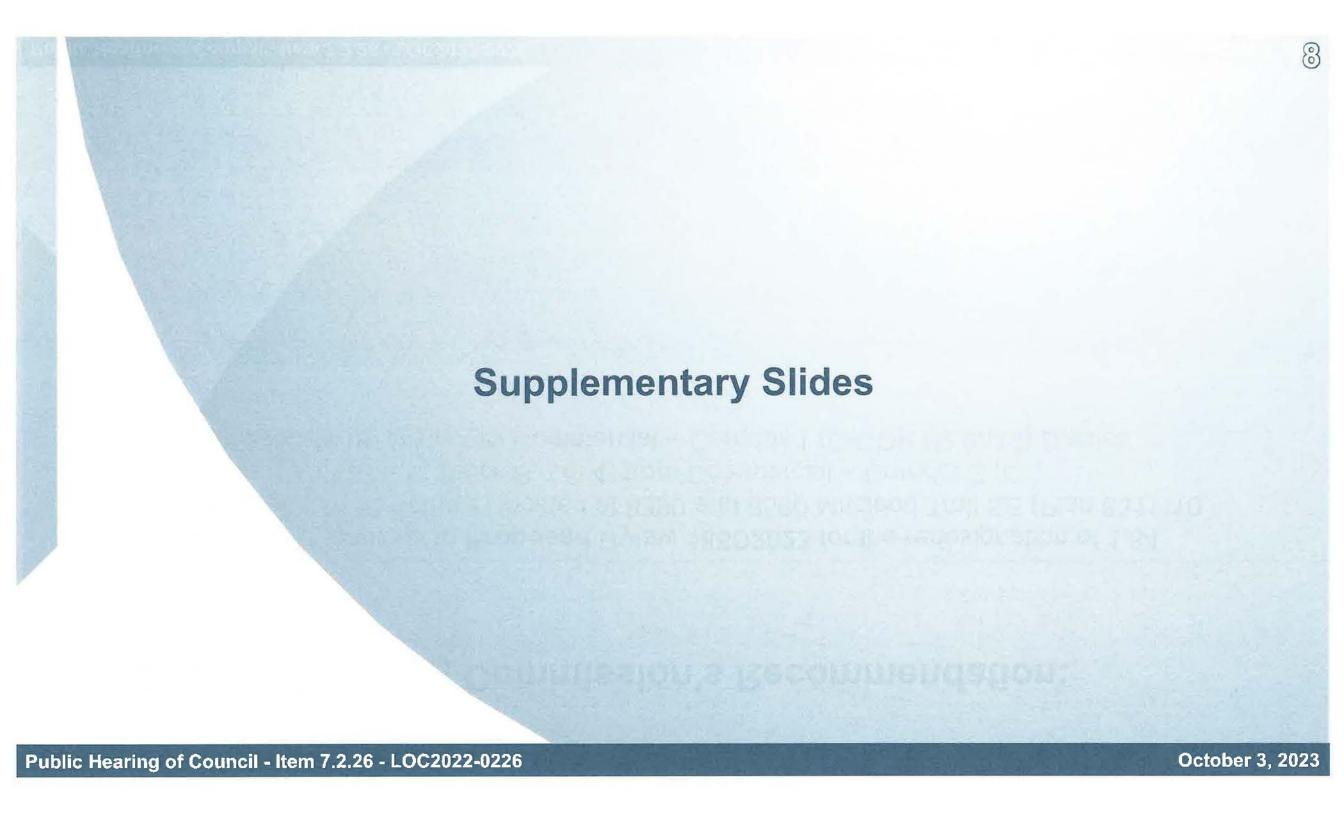
Proposed Commercial – Corridor 1 (C-COR1f2.0h19) District:

- Allows for mixed use development (commercial, office and residential uses)
- Maximum Floor Area Ratio (FAR) of 2.0
- Maximum building height of 19 metres

Calgary Planning Commission's Recommendation:

That Council:

Give three readings to **Proposed Bylaw 185D2023** for the redesignation of 1.84 hectares ± (4.55 acres ±) located at 8390 and 8500 Macleod Trail SE (Plan 8311110, Lot B; Plan 1233LK, Block B, Lot 4) from Commercial – Corridor 3 (C-COR3f1.54h19) District **to** Commercial – Corridor 1 (C-COR1f2.0h19) District.





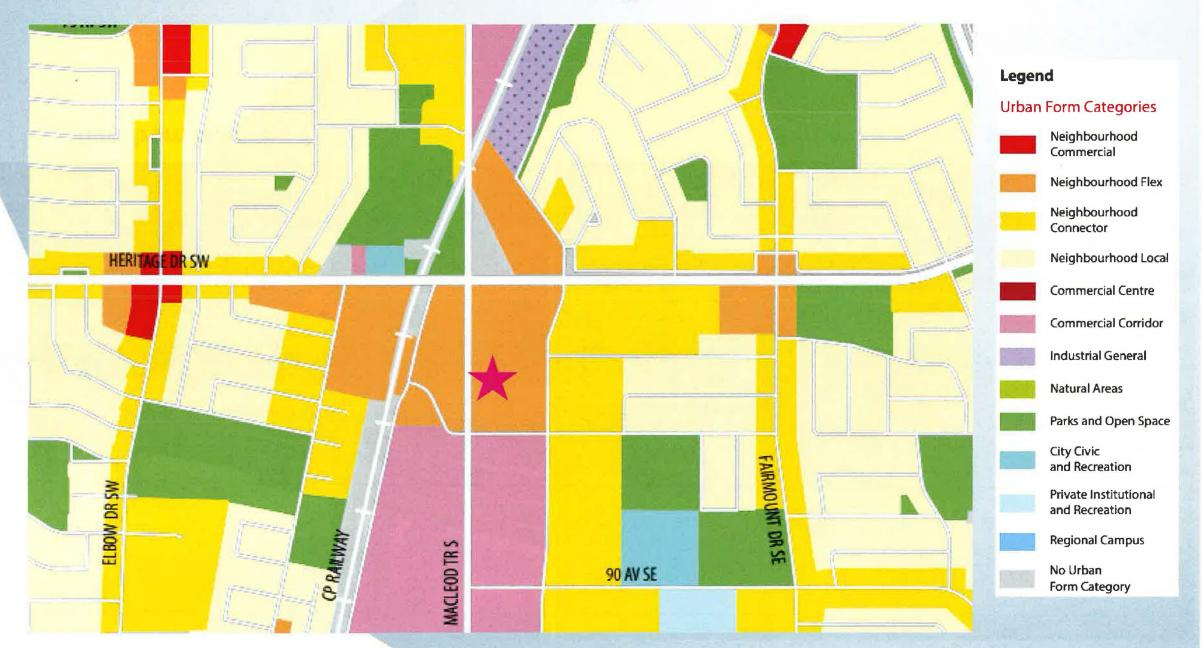


View from Macleod Trail SE

View from 86 Avenue SE







Heritage Communities Local Area Plan



