Public Hearing of Council Agenda Item: 7.2.10



LOC2023-0119 / CPC 2023-0694 Land Use Amendment

October 3, 2023

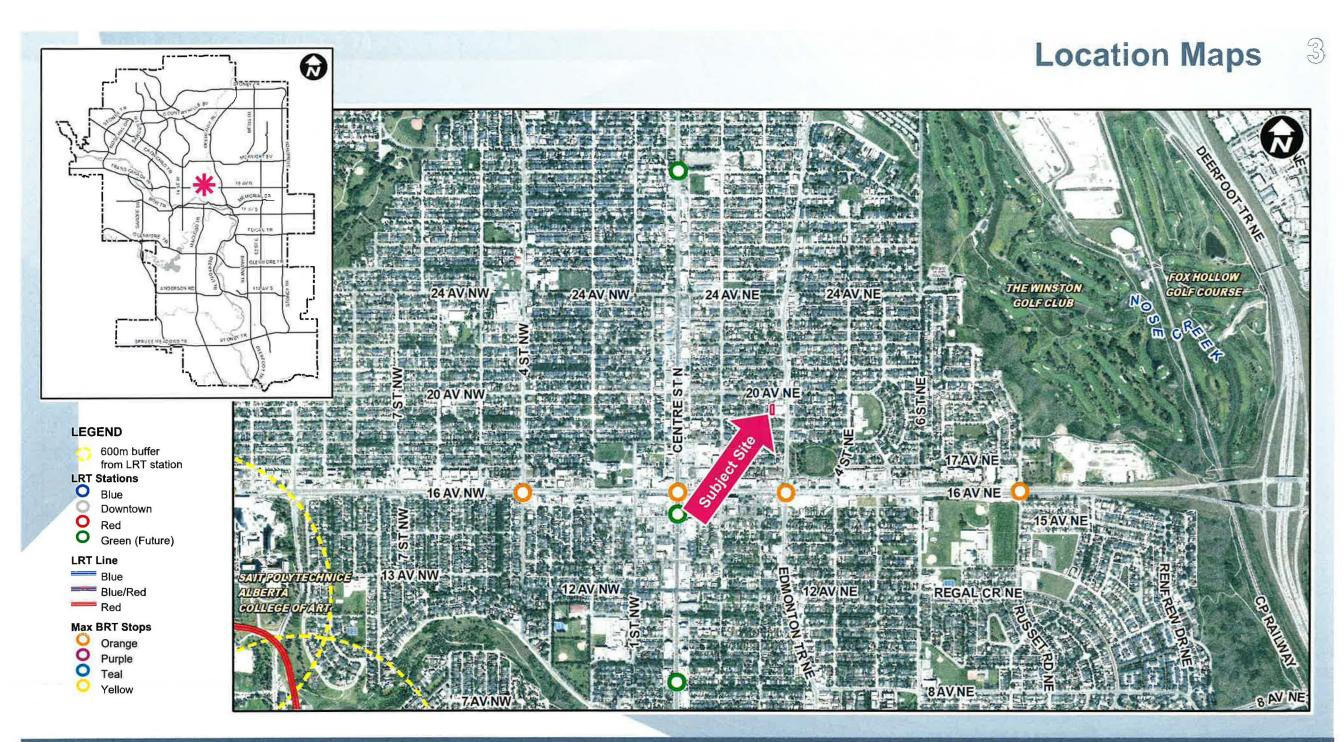
CITY OF CALGARY RECEIVED IN COUNCIL CHAMBER OCT 0 3 2023 ITEM: 7.2.10 CPC2023-0694 Distrib - 1900 - 0694 Distrib - 1900 - 0694 CITY CLERK'S DEPARTMENT 5

Calgary

Calgary Planning Commission's Recommendation:

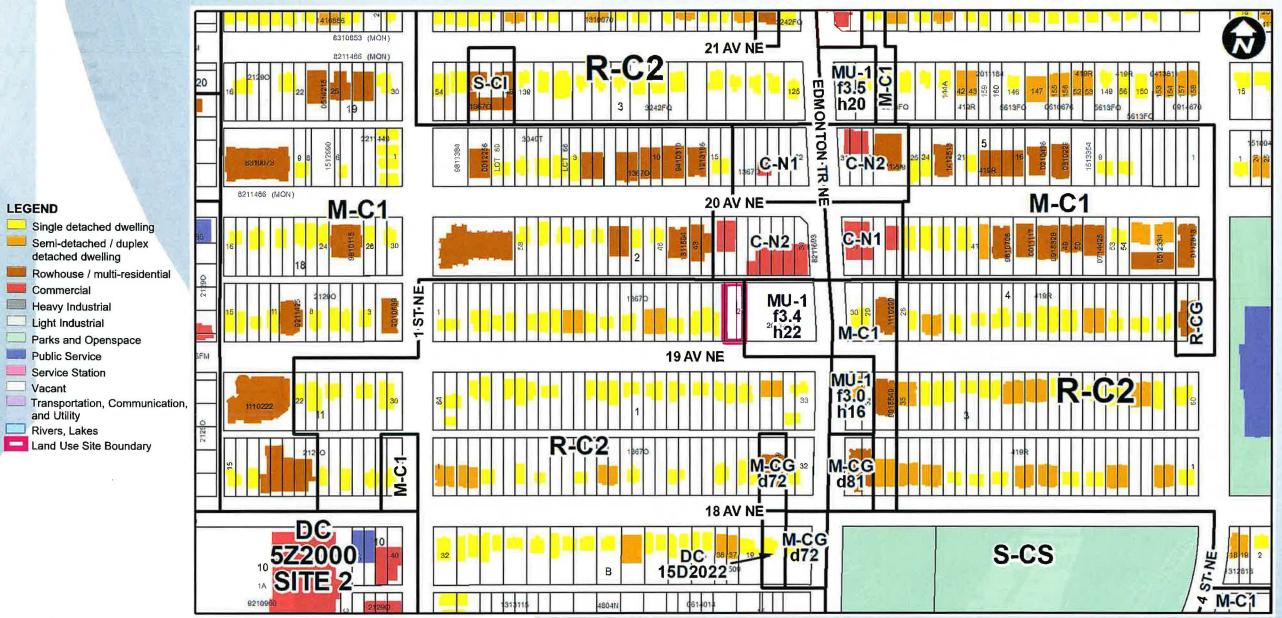
That Council:

Give three readings to **Proposed Bylaw 181D2023** for the redesignation of 0.05 hectares ± (0.12 acres ±) located at 252 – 19 Avenue NE (Plan 1367O, Block 2, Lot 26 and a portion of Lot 27) from Residential – Contextual One / Two Dwelling (R-C2) District to Multi-Residential – Contextual Grade-Oriented (M-CGd85) District.



October 3, 2023

Surrounding Land Use





Proposed Land Use Map

Proposed Multi-Residential – Contextual Grade-Oriented (M-CGd85) District:

- Allows for multi-residential development next to lowdensity housing
- Maximum height of 12 metres (approx. 3 storeys)
- Maximum density of 85 units per hectare (up to four units plus suites)

Calgary Planning Commission's Recommendation:

That Council:

Give three readings to **Proposed Bylaw 181D2023** for the redesignation of 0.05 hectares ± (0.12 acres ±) located at 252 – 19 Avenue NE (Plan 1367O, Block 2, Lot 26 and a portion of Lot 27) from Residential – Contextual One / Two Dwelling (R-C2) District to Multi-Residential – Contextual Grade-Oriented (M-CGd85) District. (5)

Supplementary Slides

20 AV NE --5 EDMONTON TR NE 19 AV NE

LEGEND O Bus Stop

Location Map

Parcel Size:

0.05 ha 13m x 38m


Public Hearing of Council - Item 7.2.10 - LOC2023-0119

October 3, 2023

Site Photos . 1 B en a

Public Hearing of Council - Item 7.2.10 - LOC2023-0119

October 3, 2023



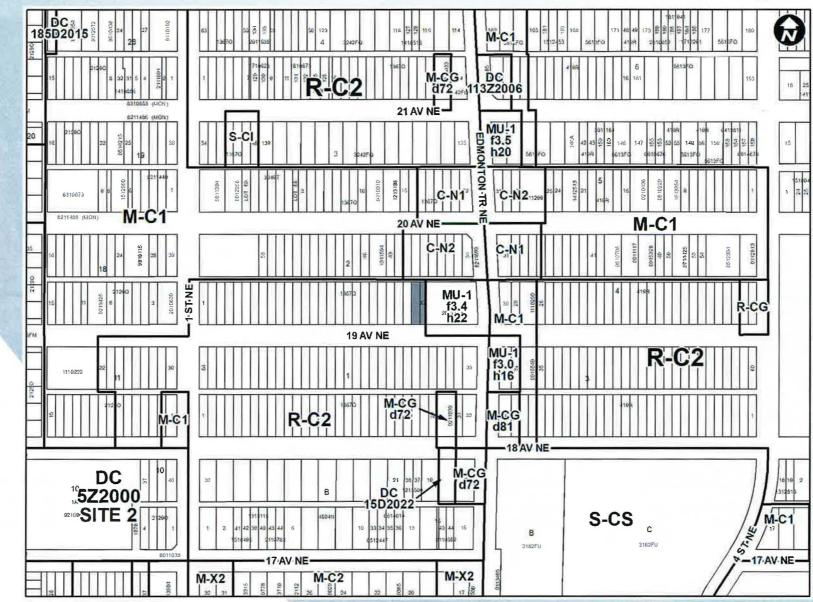
Public Hearing of Council - Item 7.2.10 - LOC2023-0119

October 3, 2023



Public Hearing of Council - Item 7.2.10 - LOC2023-0119

Existing Land Use Map 12



Public Hearing of Council - Item 7.2.10 - LOC2023-0119

October 3, 2023