BYLAW NUMBER 14D2014

BEING A BYLAW OF THE CITY OF CALGARY TO AMEND THE LAND USE BYLAW 1P2007 (LAND USE AMENDMENT LOC2013-0060)

WHEREAS it is desirable to amend the Land Use Bylaw Number 1P2007 to change the land use designation of certain lands within the City of Calgary;

AND WHEREAS Council has held a public hearing as required by Section 692 of the *Municipal Government Act*, R.S.A. 2000, c.M-26 as amended;

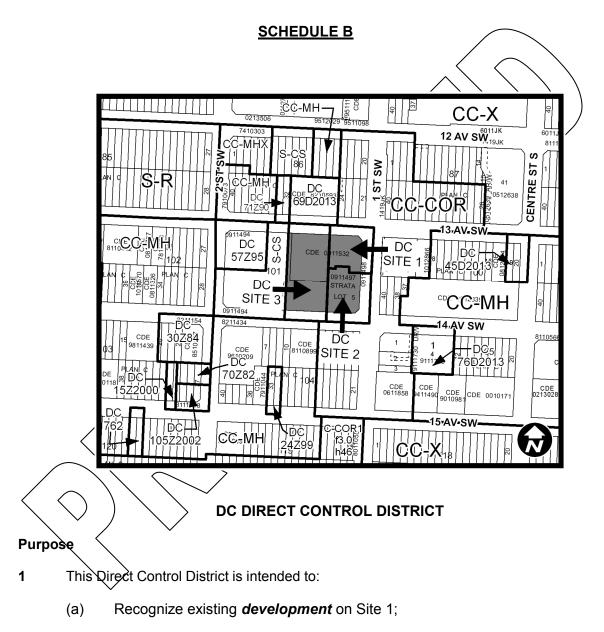
NOW, THEREFORE, THE COUNCIL OF THE CITY OF CALGARY ENACTS AS FOLLOWS:

1. The Land Use Bylaw, being Bylaw 1P2007 of the City of Calgary, is hereby amended by deleting that portion of the Land Use District Map shown as shaded on Schedule "A" to this Bylaw and substituting therefor that portion of the Land Use District Map shown as shaded on Schedule "B" to this Bylaw, including any land use designation, or specific land uses and development guidelines contained in the said Schedule "B".

2. This Bylaw comes into force on the	date it is passed
READ A FIRST TIME THIS DAY OF	2014.
	0F), 2014.
READ A THIRD TIME THIS DAY OF	, 2014. MAYOR SIGNED THIS DAY OF, 2014.
	CITY CLERK SIGNED THIS DAY OF, 2014.

<u>с</u>с-мн-29 9511098 37 6011 40 7 CC0213506 9512 12 AV SW11JK 7410303 сс-мнх Ş 811 R -CS 2.ST SW 11 | | S SW **CENTRE ST** 87 AN Letter CC-41 DC CDE 3210593 69D2013 COR 0512638 7910 [₽ 13,AV.SW ^cⁱ€C^yMH 11494 -DC 71290 DC 0612187 AR/W CDE 0910028 102 11532 57Z95 CDE 12866 PLAN 01 0911497 STRATA CDE 10 (367/0 08 11326 34 STRATA LO S-CS911496 LOT 5 9 0911494 DC¹¹⁵⁴ 8211434 14.AV SW DC 61Z2005⊧ SITE 2 30Z84 CDE 81105 1 -DC₅ 9811439 1 DC 9610209 DC 2:: 7602013 SITE 1 9111 PLAN ¢ ₀≋ DC 15Z2000, 70Z82 3 PL/)118 I≜∐ CDE 411490 21 CDE 0611858 CDE 0213028 99 CDE 9010981 CDE 0010171 15-AV-SW ||D¢||| 05Z2002 C=COR f3.000 h468 Ррс 24299 CC-X₈ СС-МН Ń 2011 THH

SCHEDULE A



- (b) allow for the *development* of a new residential tower; and
- (c) allow for the *development* of a private parking structure underneath a *City* park.

Compliance with Bylaw 1P2007

2 Unless otherwise specified, the rules and provisions of Parts 1, 2, 3 and 4 of Bylaw 1P2007 apply to this Direct Control District.

Reference to Bylaw 1P2007

3 Within this Direct Control District, a reference to a section of Bylaw 1P2007 is deemed to be a reference to the section as amended from time to time.

Defined Uses

- 4 In this Direct Control District:
 - (a) "Parking Lot Structure (below grade)" means a usex
 - (i) where *motor vehicle parking* stalls are provided for vehicles in a parking area designated in tiers of floors located entirely below *grade*.
 - (b) "Specialty Restaurant Licensed" means a use.
 - (i) where food is prepared and sold for consumption on the premises and may include the sale of prepared food for consumption off the premises;
 - (ii) where a specific license for the sale of liquor is issued by the Alberta Gaming and Liquor Commission, that allows minors on the premises at any time;
 - (iii) where the maximum *public area* is 375 square metres;
 - (iv) (that may have a maximum of 10.0 square metres of **public area** used for the purpose of providing entertainment; and
 - (v) where motor vehicle parking stalls are not required;

Site 1(+-0 132 hectares

Application

The provisions in sections 6 through 10 apply only to Site 1.

Permitted Uses

6 The *permitted uses* of the Centre City Commercial Corridor District (CC-COR) of Bylaw 1P2007 are the *permitted uses* in this Direct Control District.

Discretionary Uses

7 The *discretionary uses* of the Centre City Commercial Corridor District (CC-COR) of Bylaw 1P2007 are the *discretionary uses* in this Direct Control District.

Bylaw 1P2007 District Rules

8 Unless otherwise specified, the rules of the Centre City Commercial Corridor District (CC-COR) of Bylaw 1P2007 apply in this Direct Control District.

Development Plans

9 Comprehensive plans must be submitted to the **Development Authority** as part of a development permit application. In considering such an application, the **Development** Authority must ensure the development plans conform with the plans and renderings attached to this bylaw as Schedule "C".

Change of Use

10 The *Development Authority* may consider a *development permit* application for a change of *use*.

Site 2 (+- 0.173 hectares)

Application

11 The provisions in sections 12 through 16 apply only to Site 2.

Permitted Uses

- 12 The *permitted uses* of the Centre City Commercial Corridor District (CC-COR) of Bylaw 1P2007 are the *permitted uses* in this Direct Control District with the addition of:
 - (a) **Dwelling Unit**
 - (b) Office; and
 - (c) Specialty Restaurant Licensed.

Discretionary Uses

- 13 The **discretionary uses** of the Centre City Commercial Corridor District (CC-COR) of Bylaw (1P200) are the **discretionary uses** in this Direct Control District with the exception of:
 - (a) **Dwelling Unit**; and
 - (b) Office.

Bylaw 1P2007 District Rules

14 Unless otherwise specified, the rules of the Centre City Commercial Corridor District (CC-COR) of Bylaw 1P2007 apply in this Direct Control District.

Development Plans

15 Comprehensive plans must be submitted to the **Development Authority** as part of a **development permit** application. In considering such an application, the **Development Authority** must ensure the development plans conform with the plans and renderings attached to this bylaw as Schedule "C".

Change of Use

- 16 The *Development Authority* may consider a *development permit* application for a change of *use*.
- Site 3 (+- 1.1 hectares)

Application

17 The provisions in sections 18 through 21 apply only to Site 3.

Permitted Uses

18 The *permitted uses* of the Special Purpose - Community Service (S-CS) District of Bylaw 1P2007 are the *permitted uses* in this Direct Control/District.

Discretionary Uses


- **19** The **discretionary uses** of the Special Purpose Community Service (S-CS) District of Bylaw 1P2007 are the **discretionary uses** in this Direct Control District with the addition of:
 - (i) Parking Lot Structure (below grade)

Bylaw 1P2007 District Rules


20 Unless otherwise specified, the rules of the Special Purpose - Community Service (S-CS) District of Bylaw 1P2007 apply in this Direct Control District.


Development Plans


21 Comprehensive plans must be submitted to the **Development Authority** as part of a **development permit** application. In considering such an application, the **Development Authority** must ensure the development plans conform with the plans and renderings attached to this bylaw as Schedule "C".





SCHEDULE C

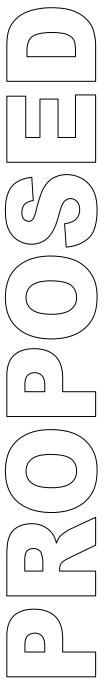





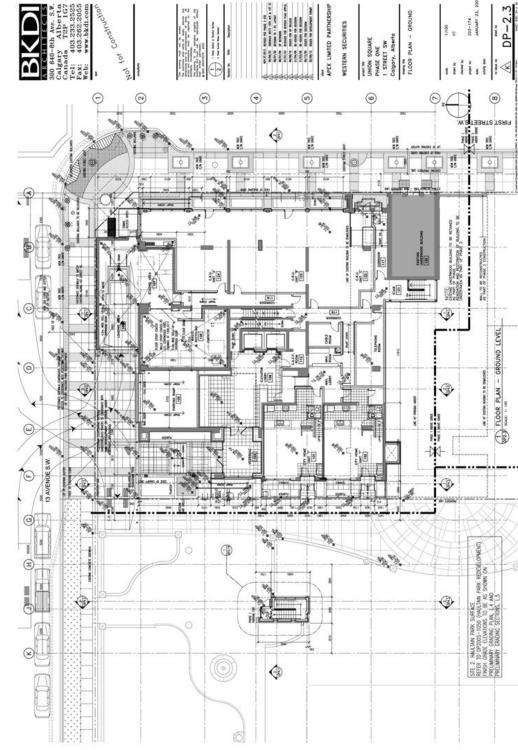





































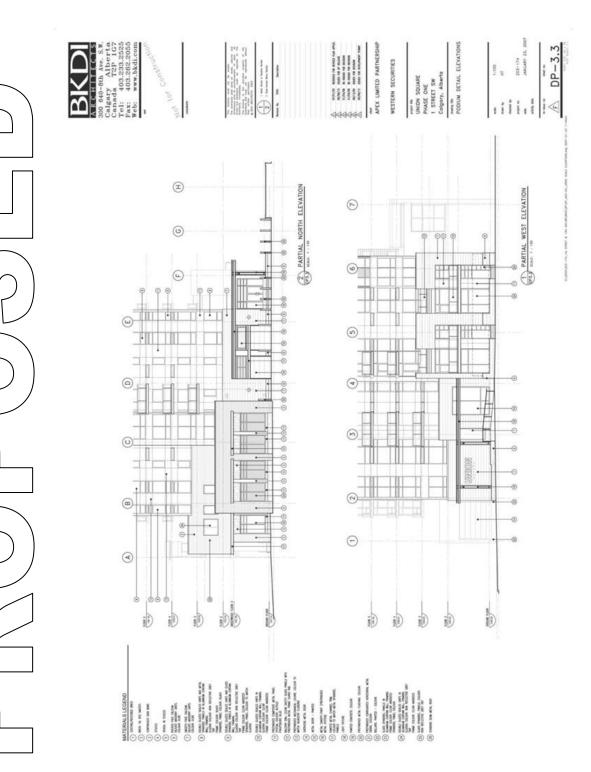
AMENDMENT LOC2013-0060 BYLAW NUMBER 14D2014











Page 24 of 54

DP-3.4 Albert T2P 16 403.233.252 403.262.200 www.bkdi.co APEX LIMITED PARTNES 1:100 HT 203-174 JANUARY 2 WESTERN SECURITIES PODIUM DETAIL ELEVA UNION SOUARE PHASE ONE I STREET SW Colgory, Alberto Calgary NOIND \mathbf{m} 1111114 PHASE [el: 444444 1 諭 1 1 霸) (1 m 前 銅 藉 PARTIAL SOUTH ELEVATION PLA PARTIAL EAST ELEVATION 06 (The second 6 99 0 ę \triangleleft . -11 m 0 (7) 00 0 e 0 6 00 • 0 000 -0 1 . -0 (18 6 6 • d 0 110 100 D 0 釰 T) contract the line) contract) contract of line) contract of line () contract of line Entry and the set of the set LALE PROFIL MELL REPORT OF A CARANT W. PROFIL PARK CARANT COMPLETE PROFIL COMPLETE PROFIL COMPLETE PROFILE C CARL PROPERTY NAME Extra transmission of the second Distance of the

AMENDMENT LOC2013-0060 **BYLAW NUMBER 14D2014**

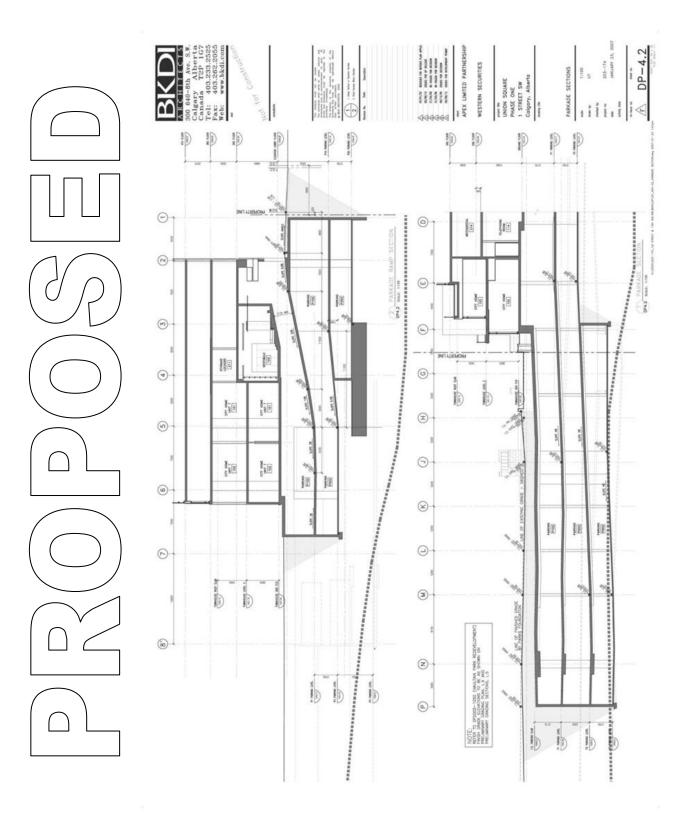
-N le.

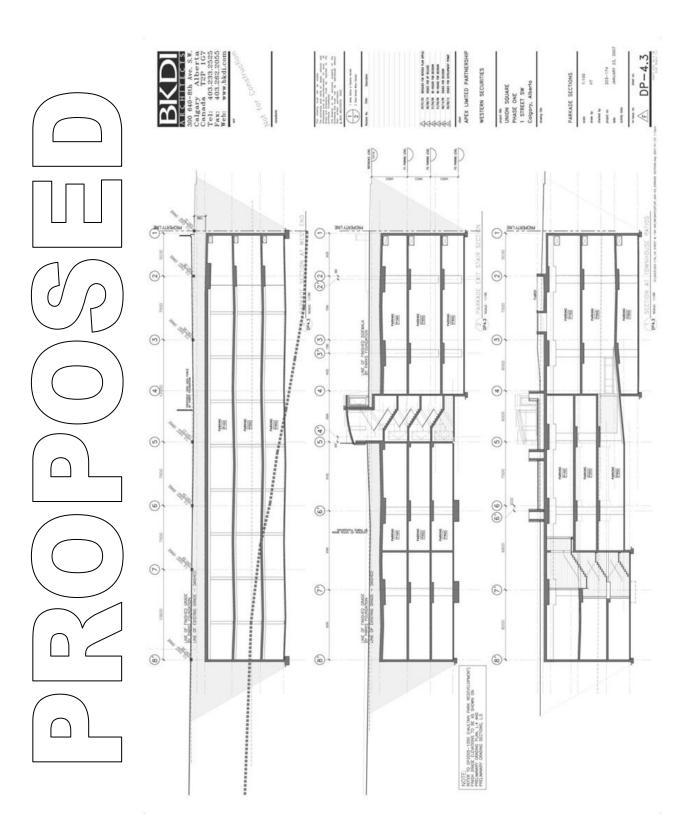
. 00

Construction Calgary Alberta Canada 72P 167 Tel: 403.2525 Fax: 403.262.2055 Fax: www.bkdi.com 1 DP-4. APEX LIMITED PARTNERS A statut and a sta 203-174 JANGMEY WESTERN SECURITIES BUILDING SECTIONS and the 1200 and the 200-174 and the 200-174 and the and met ta UNION SOUARE PHASE ONE 1 STREET SW Calgary, Alberta 640-8th BK 11 0,/w/m 10/0/10 10/0/10 10/0/10 \$ 101 TON KOV/NOWCK THE PARTY PARTY NAME OF CASE MOL MIL (1981) NAL THE LOCAL Mile FLOOM #2014 X100# HIM FLOOM TTHE ROOM tion P.008 time nuce April PLOCE 100 P 10 100 - AND 200 1100 1000 A PER BILL 1 ml (1995) 1 44 (1995) and Hill I ON HOR (11 THE (198 INNE ((00 INN (11) (((WIN INNE SECTION WEST OF GRID C Θ 1 TONE TONE A TTAN 0 0 • **erinin in in in** in 6 Z International International A IN MCRAMER, NON 0 35 6 (111.0.) 500 (101.0.) (111.0.) 1000 (101.0.) (111.0.) 500 (101.0.) 1001 KOMON UNIO TRATT IN MARKE LINE THE N HARD LET NOTI ON MUSIC (1941) DEUKO MON OVER ą 1000 SHORE SOLI MIT (KUR) 1001 200 PN FLOOR 1 HE (11) 1 MAR (1000) ONT (NUI) HALL BARL ---and Mart 1 OK MOR I NA COLOR or ani and and No. (High) DAK MAR THE ME 10.00 (IIIII -1124 (11 (INNI (MIN) 1 (1 1 1000 (100 3 A DOL . VILLE i fan fa de, de, 10 FILLE FOR 0 Ð 0 Towner and 5 6 100 ----SECTION SOUTH OF GRID 4 NAME 1 | 200 11 11 15 6 the free free LIULI SCROOKA 0 ADDA ADDA ADDA € King (1 (8 Θ 200 0 0 ta benera La benera La benera 3


AMENDMENT LOC2013-0060 **BYLAW NUMBER 14D2014**


.





Calgary Alberta Canada T2P 1G7 Tel: 403.233.2521 Fax: 403.262.2055 Web: www.bkdi.com L1.1 SITE LANDSCAPE PLAN 1:200 CK CK 203-17A January 2 APEX UNITED PARTNE WESTERN SECURITIES PHASE ONE PHASE ONE 1 STREET SW Colgory, Alberto 3 1111114 aaaaaa 0 Ģ Q 9 • 9 0 and then the 121 21865 2W CON DUCK THEOR SHIERD KEHR IS SHE BYERR SERVICE HILD HE BYERR SHIERD KHR SHERR BY THEOR KHR SHORE 3 0 0 0 9 THE DELA MER 2 5 4 1 . · 88 EDISTING SALES CENTRE PARKING TO REMAN DIGETING SALES DOUBLE TO REMAIN THE A PART OF A \odot TO, MAN FLOOR PAGE 1 TWO IS 1 0 on here A runnin like 5 3 Ĩ NAME OF IJ. . . . and the property of the state o 8 The state of the state Ð DONUTING 3 0 F 13th AVENUE S.W. 8 THE DEST N 13th Adjust Ste DISTING PLANNG FELD 1 PUPULATION NUMBER NCAL) 1: 298 @__ 10'11 a series of the RENADORS SCAPED AREA = 460 sq metres S-PLUE sile grodes ALLER AND ALLER AL GENERAL NOTES 10 6







NUE DECIMISALS

212-141 NEW WOLTI RESIDENTIAL CENERATING ROCKY MOUNTAIN RESORTS







A CHITCL A CHITCL A CHITCL Calgary Alberta Candar 72P 197 Canda 729 233 2252 Fat: 403 233 2252 Fat: 403 233 2252 Fat: 403 233 2252 Fat: 403 233 2352



era an areaso DP0.1

11111











A local set of the state of the

R.













ANOF




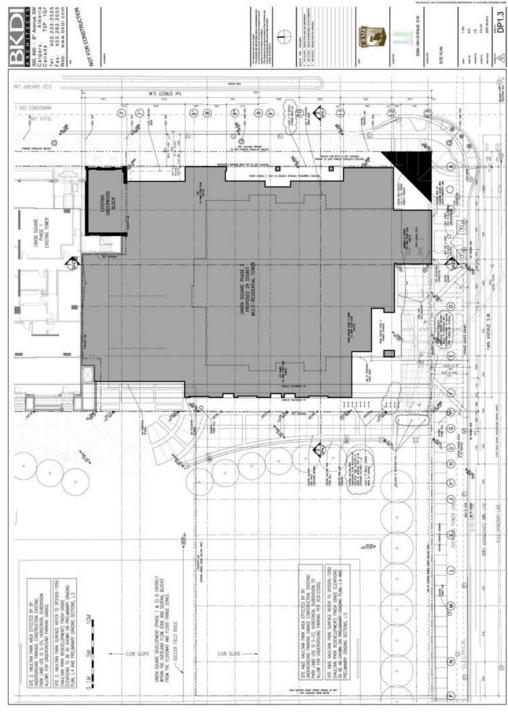
Page 33 of 54

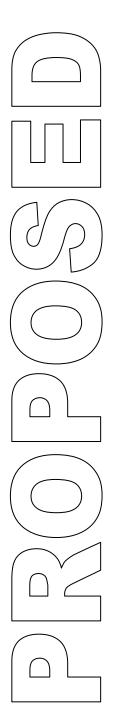


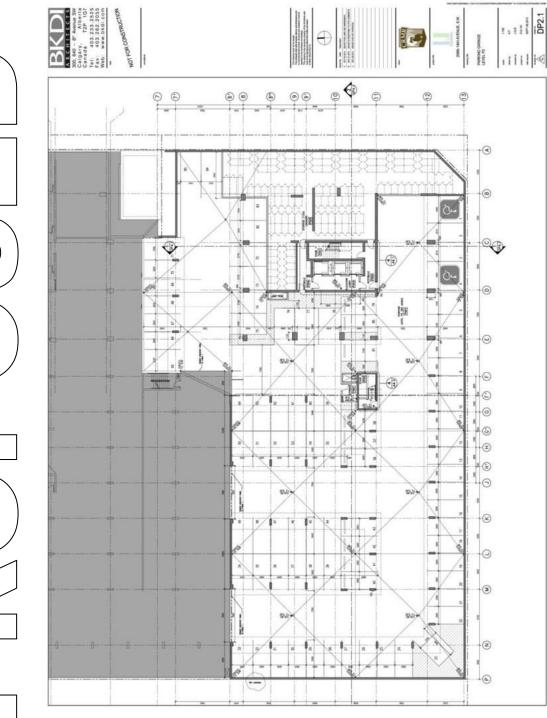
ada T2P 1G7 403.233.2525 403.262.2055 www.bkdi.com NOT FOR CONSTRUCTION can prove DP1.1 0 BKI Calgary Canada Tel: 4 Fax: 4 Web: w 1111 1 1 45 338 Ħ 133818 Nº 10 CALORE M'S 141 2 11 S.W. BUILDING 2 AVENUE BUILDING 10 5 101 STRATA 138 104 SSW 2 that AVENUE S.W. 2 0.00 AVENUI CONDOMNUM PLAN 1 3th PLAY CRASS International Party 9 0 BLAN C -and KA 13 101 STRATA LOT CONDOMINIUM PLAN 951 0209




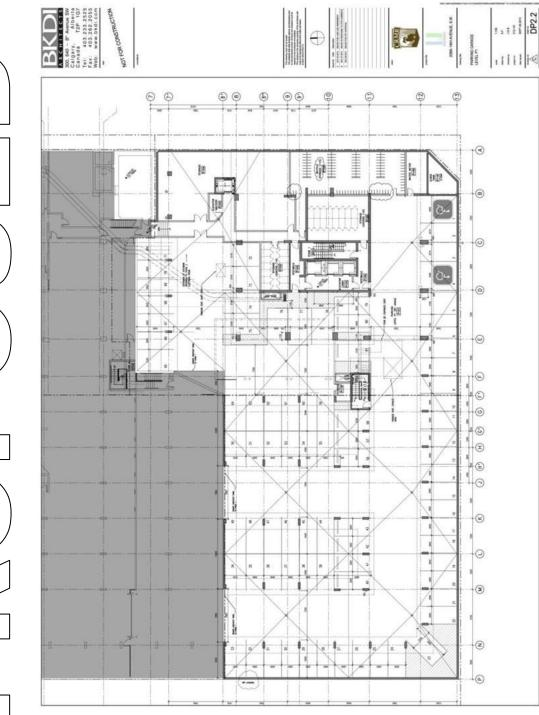





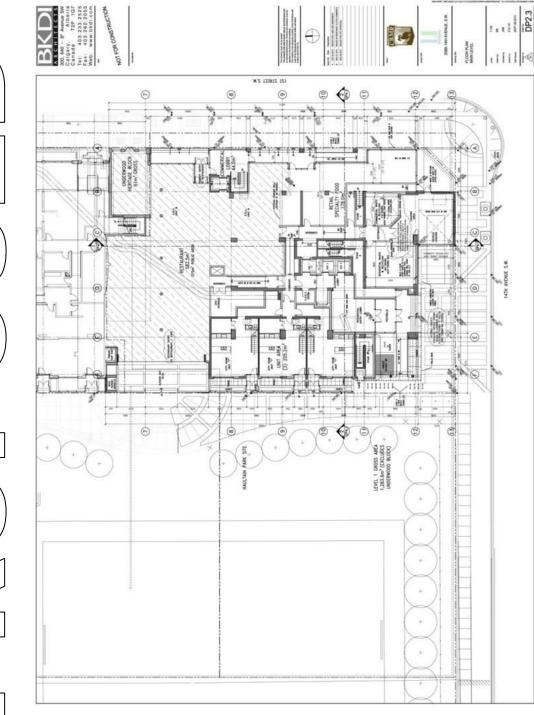































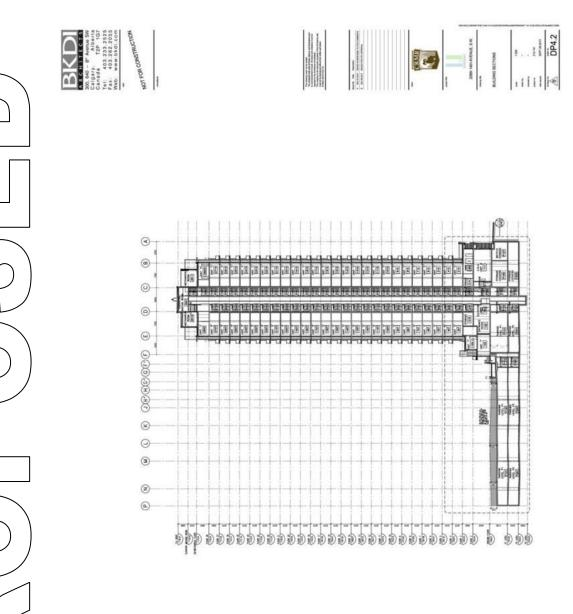



NOT FOR CONSTRUCTION 40 - 8' Avenue SW ary, Alberta da T2P 1G7 403.233.2525 403.262.2055 www.bkdi.com n neme neme neme DP3.1 6 BK 200,640 - F An Calgary Totanada Ti Canada Ti Canada Ti Canada Ti Canada 11111)) 0 . 0 . . -174 SOUTH ELEVAT EEE . 11 1 1 . • 0 . (91) EAST ELEVATION 1



















MATRIX

