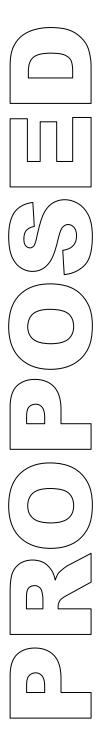
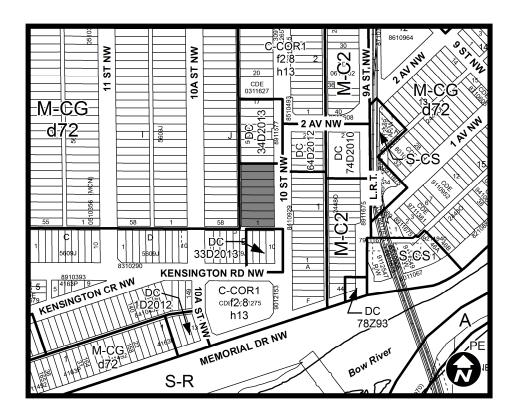
BYLAW NUMBER 22D2014

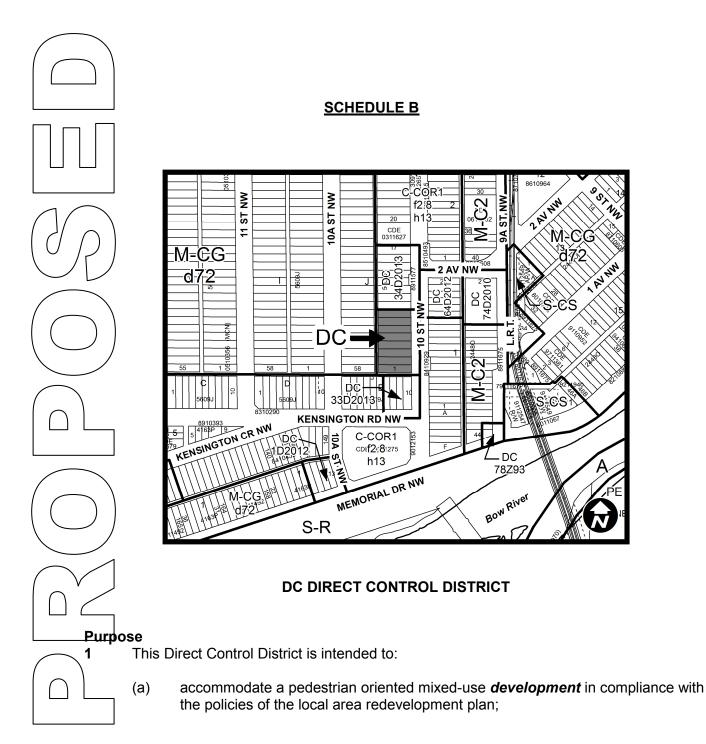
BEING A BYLAW OF THE CITY OF CALGARY TO AMEND THE LAND USE BYLAW 1P2007 (LAND USE AMENDMENT LOC2013-0055)

land us	WHEREAS it is desirable to amend to see designation of certain lands within	the Land Use Bylaw Number 1P2007 to change the the City of Calgary;
<u>Munici</u>	AND WHEREAS Council has held a pal Government Act, R.S.A. 2000, c.M	public hearing as required by Section 692 of the M-26 as amended:
FOLL	NOW, THEREFORE, THE COUNCI DWS:	L OF THE CITY OF CALGARY ENACTS AS
1.	deleting that portion of the Land Use this Bylaw and substituting therefor the shaded on Schedule "B" to this Bylaw	P2007 of the City of Calgary, is hereby amended by District Map shown as shaded on Schedule "A" to hat portion of the Land Use District Map shown as w, including any land use designation, or specific es contained in the said Schedule "B".
2.	This Bylaw comes into force on the	date it is passed.
READ A FIRST TIME THIS DAY OF, 2014.		
READ A SECOND TIME THIS DAY OF, 2014.		
READ A THIRD TIME THIS DAY OF, 2014.		
(MAYOR SIGNED THIS DAY OF, 2014.
		CITY CLERK SIGNED THIS DAY OF, 2014.



SCHEDULE A





- (b) accommodate a range of uses with development guidelines to maintain the existing small scale retail commercial character at grade along 10 Street N.W.; and
- (c) implement the provisions of the density bonus system in the applicable local area redevelopment plan.

Compliance with Bylaw 1P2007

2 Unless otherwise specified, the rules and provisions of Parts 1, 2, 3 and 4 of Bylaw 1P2007 apply to this Direct Control District.

Reference to Bylaw 1P2007

Within this Direct Control District, a reference to a section of Bylaw1P2007 is deemed to be a reference to the section as amended from time to time.

Permitted Uses

- The **permitted uses** of the Commercial-Corridor 1 (C-COR1) District of Bylaw 1P2007 are the **permitted uses** in this Direct Control District with the exclusion of the following when located on the floor closest to **grade**:
 - (a) Financial Institution;
 - (b) Fitness Centre;
 - (c) Pet Care Service; and
 - (d) Veterinary Clinic.

Discretionary Uses

- The **discretionary uses** of the Commercial-Corridor 1 (C-COR1) District of Bylaw 1P2007 are the **discretionary uses** in this Direct Control District with the addition of the following when locate on the floor closest to **grade**:
 - (a) Financial Institution;
 - (b) Fitness Centre:
 - (c) Pet Care Service; and
 - (d) Veterinary Clinic.

Bylaw 1P2007 District Rules

Unless otherwise specified, the rules of the Commercial-Corridor 1 (C-COR1) District of Bylaw 1P2007 apply in this Direct Control District.

Floor Area Ratio

- 7 (1) Unless otherwise referenced in subsection (2), the maximum *floor area ratio* is 2.8.
 - (2) The *floor area ratio* may be increased to a maximum of 4.0 in accordance with the bonus provisions contained in subsections (4) and (5).

(3) For the purposes of this section: "Cash Contribution Rate" for 2014 means: \$17.85 per square metre. The Cash Contribution Rate will be adjusted annually on January 1 by the **Development Authority**, based on the Statistics Canada Consumer Price Index for Calgary.

A density bonus may be earned by a contribution to the Hillhurst/Sunnyside Park Improvement Fund, such that:

Cash Contribution Amount = Cash Contribution Rate x total floor area in square metres above the *floor area ratio* of 2.8.

A density bonus may be earned by the provision of an off-site improvement in accordance with the Hillhurst/Sunnyside Area Redevelopment Plan, where the allowable bonus floor area in square meters is equal to the cost of construction of the off-site improvement divided by the Cash Contribution Rate, such that:

Allowable bonus floor area = Total construction cost of the off-site improvement/Cash Contribution Rate.

Total construction cost will not include any construction costs necessary to fulfill the infrastructure requirements of a **development permit** for a **development** equal to or less than a **floor area ratio** of \$2.8. Details of the construction cost will be determined through the **development permit** process.

Building Height

The maximum **building height** is 20.0 metres.

Location of Uses within Buildings

(f)

- 9 (1) The following **uses** must not be located on the ground floor of **buildings**:
 - (a) Addiction Treatment;
 - (b) Assisted Living
 - (c) Catering Service-Minor:
 - (d) Child Care Service;
 - (e) Cinema;
 - Counseling Service;
 - (g) Custodial Care;
 - (h) Health Services Laboratory-with clients:
 - Instructional Facility;
 - (j) / Medical Clinic;
 - (k) Office;
 - (X) Pawn Shop;
 - (m) Place of Worship-small;
 - (n) **Post-secondary learning institution**;
 - (o) Radio and Television Studio;
 - (p) Residential Care; and
 - (q) Social Organization.

- (2) Unless otherwise referenced in subsection (3) a minimum of 20.0 per cent of the **gross floor area** of **buildings** must contain "Commercial Uses".
- (3) "Commercial Uses" and Live Work Units:
 - (a) may be located on the same floor as **Addiction Treatment**, **Assisted Living, Custodial Care**, **Dwelling Units** and **Residential Care**; and
 - (b) should not share an internal hallway with Addiction Treatment,
 Assisted Living, Custodial Care, Dwelling Units or Residential Care
 unless an alternate solution for managing access can be provided to the
 satisfaction of the Approving Authority.
- (4) Where this section refers to "Commercial Uses," it refers to the listed permitted and discretionary uses of this Direct Control District, other than Addiction Treatment, Assisted Living, Custodial Care, Dwelling Unit, Live Work Unit and Residential Care.
- (5) The provisions of subsection (2) may be relaxed by the **Development Authority** provided both provisions of the Land Use Policies of the Hillhurst/Sunnyside Area Redevelopment Plan and the relaxation test of Land Use Bylaw 1P2007 are met.

Front Setback Area

- 10 (1) The **front setback area** must have a minimum depth of 1.8 metres and a maximum depth of 3.9 metres.
 - The **front setback area** may be relaxed by the **Development Authority** for floors above the ground floor to provide for articulation of the **building** façade in accordance with the massing guidelines of the Hillhurst/Sunnyside Area Redevelopment Plan, provided the relaxation test from Bylaw 1P2007 is met.

Rear Setback Area

11 The **rear setback area** must have a minimum depth of 5.0 metres.

Side Setback Area

12 There is no requirement for side setback areas.

Building Stepback

- 13 (1) The minimum *building* stepback at a *building height* of 12.0 metres is:
 - (a) 3.0 metres from the front façade of the **building** at the closest point to the **front setback area**; and,
 - (b) 3.0 metres from the rear façade of the *building* at the closes point to the *rear setback area*.

(2) There is no *building* stepback on *side setback areas*.

(3) **Building** stepbacks may be relaxed by the **Development Authority** to provide for articulation of the **building** façade in accordance with the massing guidelines of the Hillhurst/Sunnyside Area Redevelopment Plan, provided the relaxation test

from Bylaw 1P2007 is met.

