

Annual Flood Resilience Report - 2022 Update Community Development Committee 27 April 2023

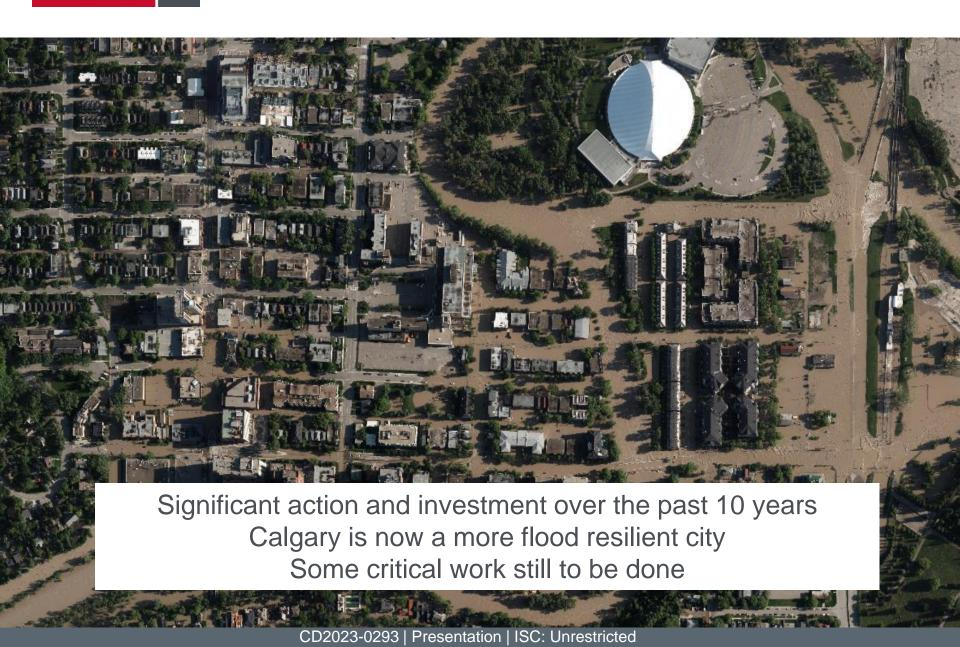
CD2023-0293
Attachment 5
ISC: Unrestricted

Administration Recommendations:

The Community Development Committee recommend that Council:

- Advocate for advancing the evaluation of a new upstream Bow River Reservoir and the timely release of updated Flood Hazard Area maps by:
 - a. Requesting the Mayor send a follow up letter to the Government of Alberta, and.
 - b. Directing Administration to pursue joint advocacy efforts with neighbouring municipalities and Alberta Municipalities.
- 2. Receive this report as the final annual flood resilience update.

10 Years Since the 2013 Flood

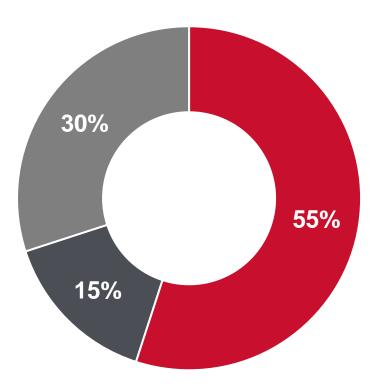




Calgary's Flood Resilience Plan



55% Flood Risk Mitigated So far

















70% Flood Risk Mitigated by 2025

Springbank Reservoir - SR1 (Government of Alberta)

Prevent overland flooding on Elbow River in a 2013 level flood

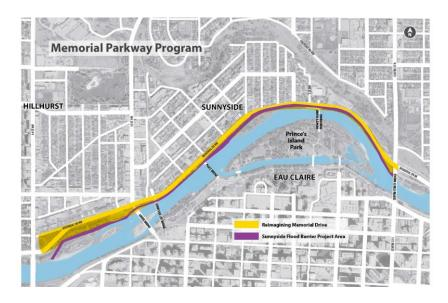
Operational 2024; complete 2025



Sunnyside flood barrier (Memorial Parkway Program)

Community engagement guiding design

Construction 2023 to 2025

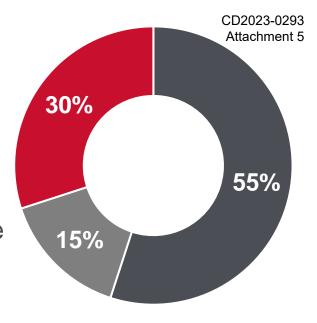




Work Still to be Done

New reservoir on the Bow River

- Critical for flood, drought and climate resilience
- Looking towards 2024 provincial decision



River valley land use policy and regulation update

- Continued delay in Provincial flood hazard maps release
- Calgary launching river valley engagement April 2023

Ongoing operational and citizen readiness

Administration Recommendations:

The Community Development Committee recommend that Council:

- Advocate for advancing the evaluation of a new upstream Bow River Reservoir and the timely release of updated Flood Hazard Area maps by:
 - a. Requesting the Mayor send a follow up letter to the Government of Alberta, and.
 - b. Directing Administration to pursue joint advocacy efforts with neighbouring municipalities and Alberta Municipalities.
- 2. Receive this report as the final annual flood resilience update.