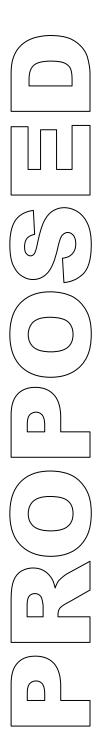
## **BYLAW NUMBER 28D2014**

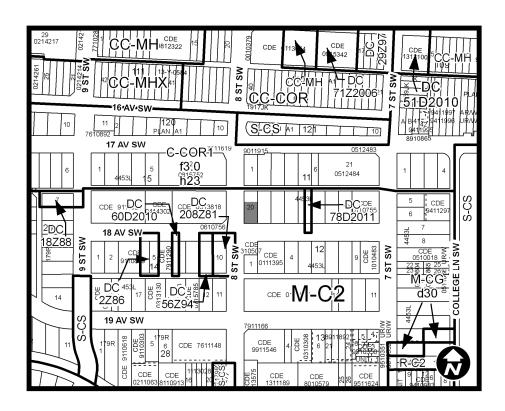
# BEING A BYLAW OF THE CITY OF CALGARY TO AMEND THE LAND USE BYLAW 1P2007 (LAND USE AMENDMENT LOC2013-0046)

land us	WHEREAS it is desirable to amend se designation of certain lands within	the Land Use Bylaw Number 1P2007 to change the the City of Calgary;
AND WHEREAS Council has held a public hearing as required by Section 692 of the Municipal Government Act, R.S.A. 2000, c.M-26 as amended;		
NOW, THEREFORE, THE COUNCIL OF THE CITY OF CALGARY ENACTS AS FOLLOWS:		
1.	deleting that portion of the Land Use this Bylaw and substituting therefor the shaded on Schedule "B" to this Bylat	P2007 of the City of Calgary, is hereby amended by a District Map shown as shaded on Schedule "A" to that portion of the Land Use District Map shown as w, including any land use designation, or specific es contained in the said Schedule "B".
2.	This Bylaw comes into force on the	date it is passed.
READ A FIRST TIME THIS		
READ	A SECOND TIME THIS DAY OF	, 2014.
READ A THIRD TIME THIS DAY OF		
		MAYOR SIGNED THIS DAY OF, 2014.
		CITY CLERK SIGNED THIS DAY OF, 2014.

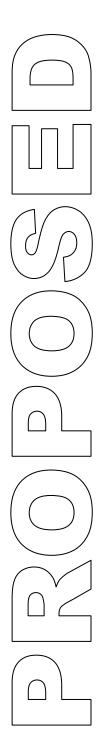
### AMENDMENT LOC2013-0046 BYLAW NUMBER 28D2014



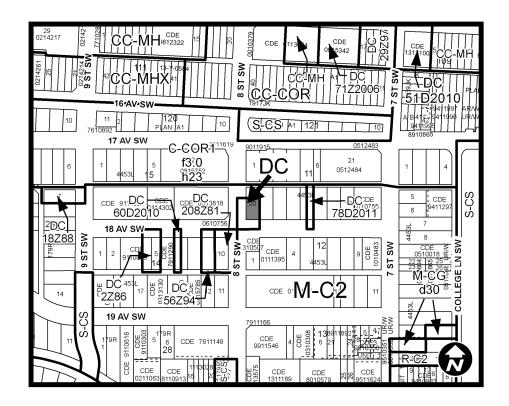
## **SCHEDULE A**



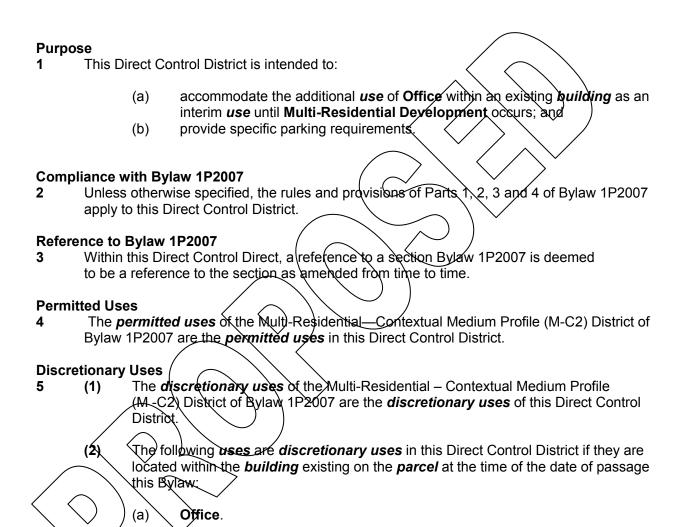
### AMENDMENT LOC2013-0046 BYLAW NUMBER 28D2014



## **SCHEDULE B**



#### DC DIRECT CONTROL DISTRICT



#### Bylaw 1P2007 District Rule

Unless otherwise specified, the rules of the Multi-Residential—Contextual Medium Profile (M-C2) District of Bylaw 1P2008 apply in this Direct Control District.

#### **Required Motor Vehicle Parking Stalls**

7 There is a maximum of 2.0 *motor vehicle parking stalls* in total for *uses* operating on the *parcel* when they are located within a *building* existing on the site at the date of passage of this Bylaw.