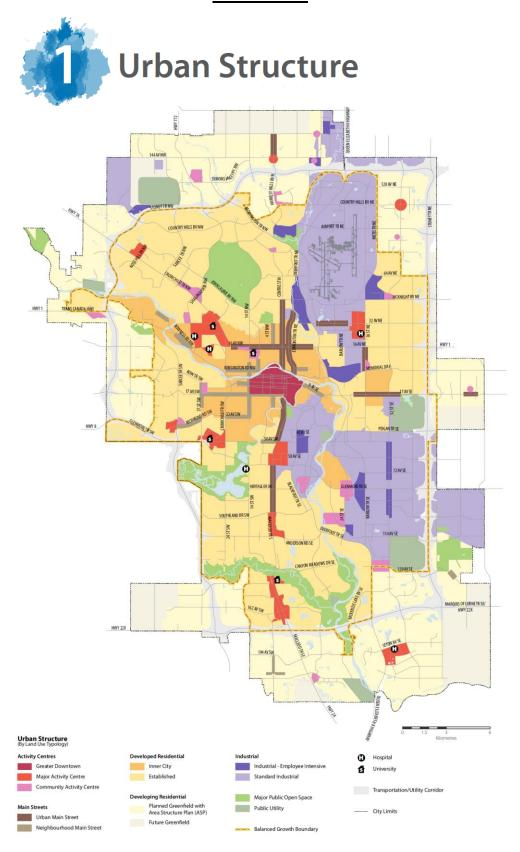
Proposed Amendments to the Municipal Development Plan

- 1. The Municipal Development Plan attached to and forming part of Bylaw 24P2009, as amended, is hereby amended as follows:
 - (a) In Municipal Development Plan: Volume 1, delete the existing Map 1 entitled "Urban Structure" and replace it with the revised Map 1 entitled "Urban Structure" as shown in Schedule A.
 - (b) In Municipal Development Plan: Volume 1, delete the existing Map 2 entitled "Primary Transit Network" and replace it with the revised Map 2 entitled "Primary Transit Network" as shown in Schedule B.
 - (c) In Municipal Development Plan: Volume 1, delete the existing Map 3 entitled "Road and Street Network" and replace it with the revised Map 3 entitled "Road and Street Network" as shown in Schedule C.
 - (d) In Calgary Transportation Plan: Volume 3, delete the existing Map 2 entitled "Primary Transit Network" and replace it with the revised Map 2 entitled "Primary Transit Network" as shown in Schedule D.
 - (e) In Calgary Transportation Plan: Volume 3, delete the existing Map 5 entitled "Primary Goods Movement Network" and replace it with the revised Map 5 entitled "Primary Goods Movement Network" as shown in Schedule E.
 - (f) In Calgary Transportation Plan: Volume 3, delete the existing Map 6 entitled "Primary HOV Network" and replace it with the revised Map 6 entitled "Primary HOV Network" as shown in Schedule F.
 - (g) In Calgary Transportation Plan: Volume 3, delete the existing Map 7 entitled "Road and Street Network" and replace it with the revised Map 7 entitled "Road and Street Network" as shown in Schedule G.

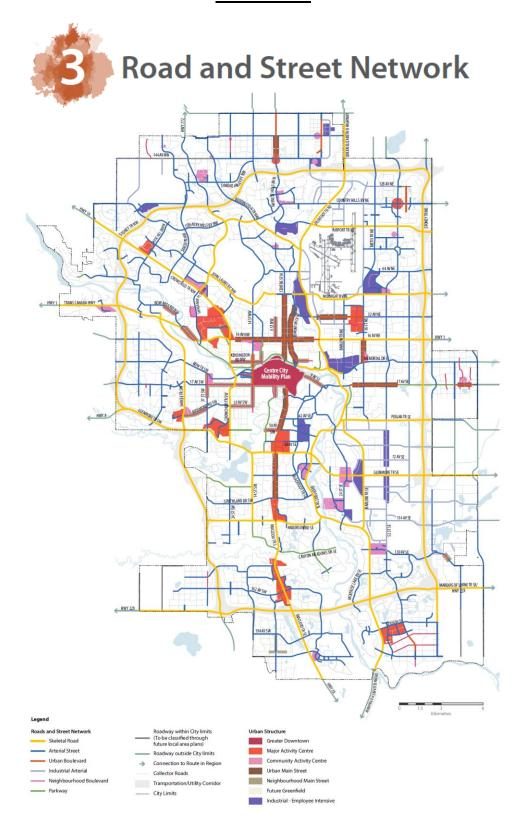
SCHEDULE A



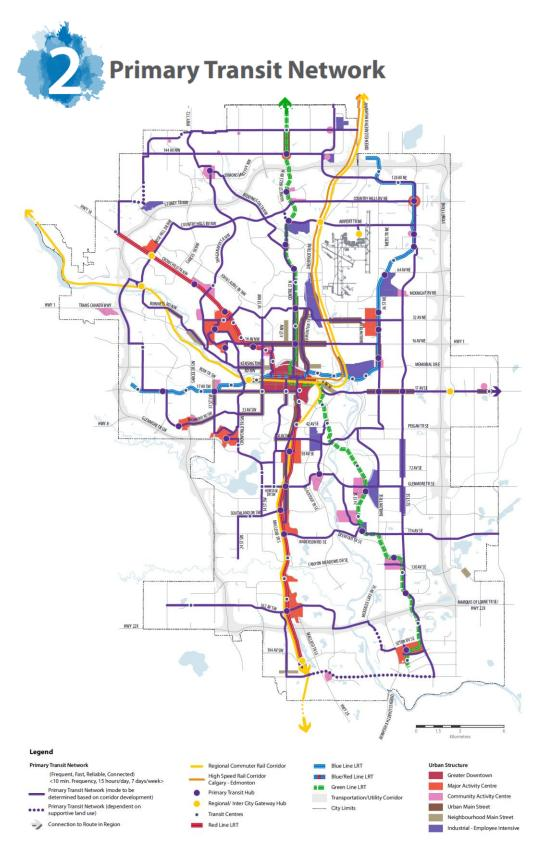
SCHEDULE B



SCHEDULE C

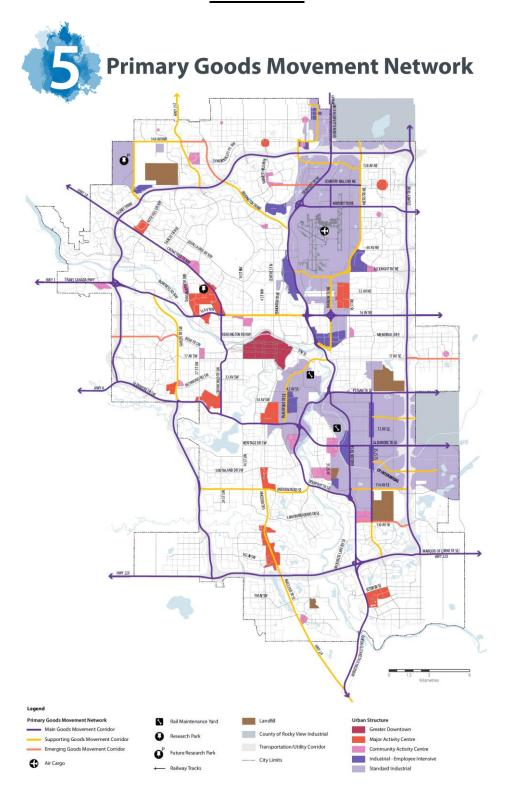


SCHEDULE D

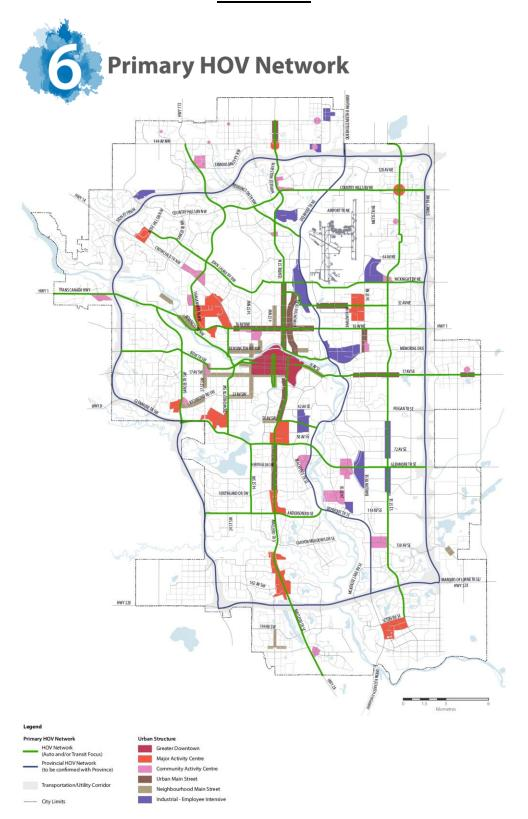


Page 5 of 8

SCHEDULE E



SCHEDULE F



SCHEDULE G

