## **Supplementary Project Information**

BRENTWOOD MARKET MALL UNIVERSITY UNIVERSITY OF BANFF TRAIL CALGARY CHILDREN'S MONTGOMERY HOSPITAL UNIVERSITY HEIGHTS WESTMOUNT **UXBOROUGH** SCHOOL (STADIUM SHOPPING CENTRE) 16 AVENUE **FOOTHILLS** MEDICAL CENTRE 29 STREET ST. ANDREWS HEIGHTS HOUNSFIELD HEIGHTS BRIAR HILL MEDICAL EDUCATIONAL SHOPPING PROJECT SITE PARKDALE

Figure 1: Location Map

ISC:UNRESTRICTED Page 1 of 16




Figure 2: Aerial View Looking West

ISC:UNRESTRICTED Page 2 of 16



Figure 3: 16 Avenue NW Looking West – Photo January 2023





ISC:UNRESTRICTED Page 3 of 16



Figure 5: Pathway User Looking East- Photo January 2023





ISC:UNRESTRICTED Page 4 of 16




Figure 7: Pathway User Looking West – Photo January 2023





ISC:UNRESTRICTED Page 5 of 16

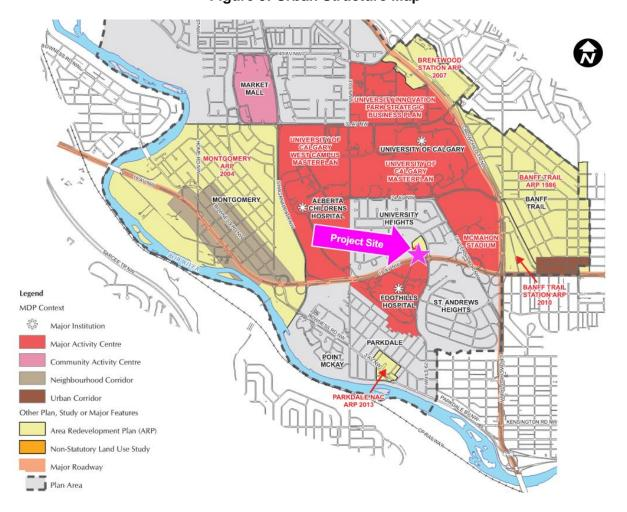


Figure 9: Urban Structure Map

ISC:UNRESTRICTED Page 6 of 16

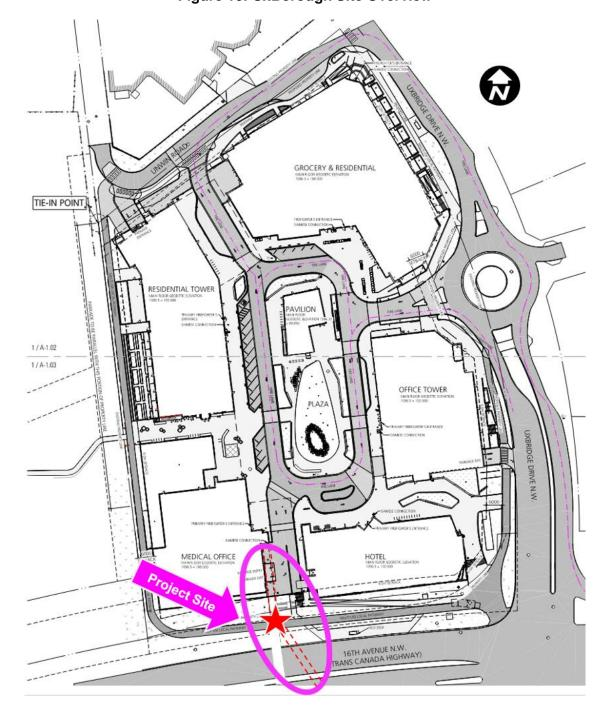


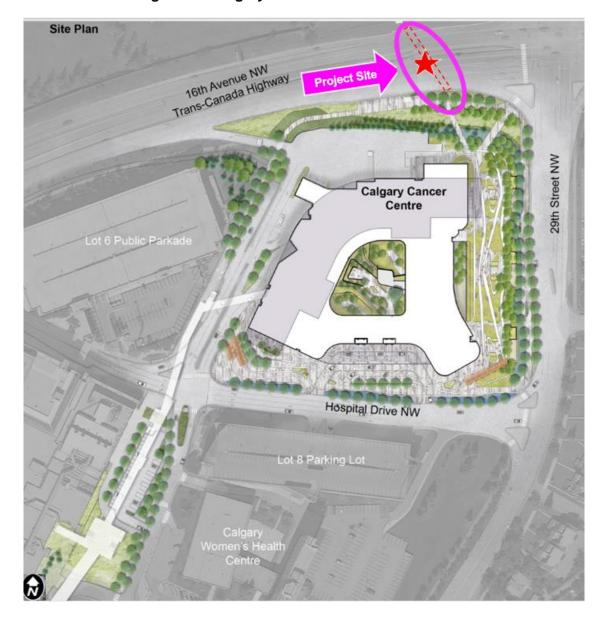
Figure 10: UxBorough Site Overview

ISC:UNRESTRICTED Page **7** of **16** 



Figure 11: View Looking Northwest – UxBorough Phase One Rendering

ISC:UNRESTRICTED Page 8 of 16



**Figure 12: Calgary Cancer Centre Site Overview** 

ISC:UNRESTRICTED Page 9 of 16



Figure 13: View Looking Southeast - Calgary Cancer Centre Rendering

ISC:UNRESTRICTED Page 10 of 16

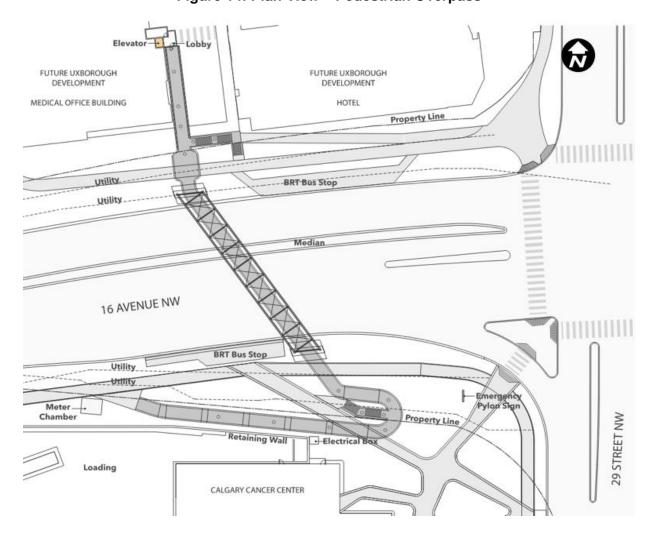


Figure 14: Plan View - Pedestrian Overpass

ISC:UNRESTRICTED Page 11 of 16

Figure 15: Design Features – Pedestrian Overpass

ISC:UNRESTRICTED Page 12 of 16



Figure 16: View Looking East – Pedestrian Overpass Rendering

ISC:UNRESTRICTED Page 13 of 16




Figure 17: View Looking West – Pedestrian Overpass Rendering

ISC:UNRESTRICTED Page 14 of 16




Figure 18: Bridge View Looking North – Rendering

ISC:UNRESTRICTED Page 15 of 16



Figure 19: Plan View – Landscaping

ISC:UNRESTRICTED Page 16 of 16