Calgary 🐯

PUBLIC SUBMISSION FORM

Please use this form to send your comments relating to an upcoming Council or Committee matter, or to request to speak on an upcoming public hearing item.

In accordance with sections 43 through 45 of <u>Procedure Bylaw 35M2017</u>, the information provided may be included in the written record for Council and Council Committee meetings which are publicly available through <u>www.calgary.ca/ph</u>. Comments that are disrespectful or do not contain required information may not be included.

FREEDOM OF INFORMATION AND PROTECTION OF PRIVACY ACT

Personal information provided in submissions relating to matters before Council or Council Committees is collected under the authority of Bylaw 35M2017 and Section 33(c) of the *Freedom of Information and Protection of Privacy (FOIP) Act* of Alberta, and/or the Municipal Government Act (MGA) Section 636, for the purpose of receiving public participation in municipal decision-making and scheduling speakers for Council or Council Committee meetings. **Your name and comments will be made publicly available in the Council agenda.** If you have questions regarding the collection and use of your personal information, please contact City Clerk's Legislative Coordinator at 403-268-5861, or City Clerk's Office, 700 Macleod Trail S.E., P.O. Box 2100, Postal Station 'M' 8007, Calgary, Alberta, T2P 2M5.

Please note that your name and comments will be made publicly available in the Council agenda. Your e-mail address will not be included in the public record.

I have read and understand the above statement.

ENDORSEMENT STATEMENT ON ANTI-RACISM, EQUITY, DIVERSITY AND INCLUSION

The purpose of The City of Calgary is to make life better every day. To fully realize our purpose, we are committed to addressing racism and other forms of discrimination within our programs, policies, and services and eliminating barriers that impact the lives of Indigenous, Racialized, and other marginalized people. It is expected that participants will behave respectfully and treat everyone with dignity and respect to allow for conversations free from bias and prejudice.

I have read and understand the above statement.

First name (required)	Dan
Last name (required)	Kaplan
Are you speaking on behalf of a group or Community Association? (required)	No
What is the group that you represent?	



What do you wish to do? (required)	Submit a comment
How do you wish to attend?	
You may bring a support person should you require language or translator services. Do you plan on bringing a support person?	
What meeting do you wish to attend or speak to? (required)	Council
Date of meeting (required)	Dec 6, 2022
What agenda item do you wish to comme	ent on? (Refer to the Council or Committee agenda published here.)
(required - max 75 characters)	Land use bylaw 1P2007 North Hill Communities Heritage Guidelines
Are you in favour or opposition of the issue? (required)	In opposition

If you are submitting a comment or wish to bring a presentation or any additional materials to Council, please insert below. Maximum of 15 MB per submission (5 attachments, 3 MB per pdf document, image, video)

If you have additional files to attach, email them to publicsubmissions@calgary.ca

Comments - please refrain from providing personal information in this field (maximum 2500 characters)

Please do not approve this bylaw. It will erode the value of every home on this list while enhancing the value of every home in the area that has already been gentrified. The list is overly punitive to crescent heights...this feels more like a crescent heights heritage guideline than a north hill community guideline. There are so few options to build or move into a new home in crescent heights or rosedale today, this bylaw will make things that much more difficult in the future.

Calgary 🐯

PUBLIC SUBMISSION FORM

Please use this form to send your comments relating to an upcoming Council or Committee matter, or to request to speak on an upcoming public hearing item.

In accordance with sections 43 through 45 of <u>Procedure Bylaw 35M2017</u>, the information provided **may be included** in the written record for Council and Council Committee meetings which are publicly available through <u>www.calgary.ca/ph</u>. Comments that are disrespectful or do not contain required information may not be included.

FREEDOM OF INFORMATION AND PROTECTION OF PRIVACY ACT

Personal information provided in submissions relating to matters before Council or Council Committees is collected under the authority of Bylaw 35M2017 and Section 33(c) of the *Freedom of Information and Protection of Privacy (FOIP) Act* of Alberta, and/or the Municipal Government Act (MGA) Section 636, for the purpose of receiving public participation in municipal decision-making and scheduling speakers for Council or Council Committee meetings. **Your name and comments will be made publicly available in the Council agenda.** If you have questions regarding the collection and use of your personal information, please contact City Clerk's Legislative Coordinator at 403-268-5861, or City Clerk's Office, 700 Macleod Trail S.E., P.O. Box 2100, Postal Station 'M' 8007, Calgary, Alberta, T2P 2M5.

Please note that your name and comments will be made publicly available in the Council agenda. Your e-mail address will not be included in the public record.

I have read and understand the above statement.

ENDORSEMENT STATEMENT ON ANTI-RACISM, EQUITY, DIVERSITY AND INCLUSION

The purpose of The City of Calgary is to make life better every day. To fully realize our purpose, we are committed to addressing racism and other forms of discrimination within our programs, policies, and services and eliminating barriers that impact the lives of Indigenous, Racialized, and other marginalized people. It is expected that participants will behave respectfully and treat everyone with dignity and respect to allow for conversations free from bias and prejudice.

I have read and understand the above statement.

Eirst name (required)

Bik

Last name (required)

Sandhu

Are you speaking on behalf of a group or Community Association? (required)

No

What is the group that you represent?



What do you wish to do? (required)	Submit a comment
How do you wish to attend?	
You may bring a support person should you require language or translator services. Do you plan on bringing a support person?	
What meeting do you wish to attend or speak to? (required)	Standing Policy Committee on Infrastructure and Planning
Date of meeting (required)	Dec 6, 2022
What agenda item do you wish to comment on? (Refer to the Council or Committee agenda published here .)	
(required - max 75 characters)	Heritage Guidelines
Are you in favour or opposition of the issue? (required)	In opposition

If you are submitting a comment or wish to bring a presentation or any additional materials to Council, please insert below. Maximum of 15 MB per submission (5 attachments, 3 MB per pdf document, image, video)

If you have additional files to attach, email them to publicsubmissions@calqary.ca

Grace Period

Several owners in the area have spent tens of thousands of dollars on developing home designs and are ready to permit, if these guidelines are accepted they should phased in so that there is time to adapt future plans and owners aren't left with useless plans.

Punishment/No Incentive

The guidelines make development more restrictive and therefore discourage buyers from purchasing these properties, this will reduce the value of these properties and make them harder to sell. What compensation is being considered for this? There is no incentive for owners to make their properties more restrictive. While I agree there are some benefits for a city as a whole why should the burden be put on a few owners?

No Rationale on affected areas

No one has provided rationale as to why these areas were picked, yes there are some older houses but there are as well in other neighborhoods. Several blocks away multimillion dollar mansions are being developed even though there are heritage houses in that area. My house is in this area and isn't a heritage house and neither are my neighbors, why should we have to have these restrictions?

Comments - please refrain from providing personal information in this field (maximum 2500 characters)



Please use this form to send your comments relating to an upcoming Council or Committee matter, or to request to speak on an upcoming public hearing item.

In accordance with sections 43 through 45 of <u>Procedure Bylaw 35M2017</u>, the information provided **may be included** in the written record for Council and Council Committee meetings which are publicly available through <u>www.calgary.ca/ph</u>. Comments that are disrespectful or do not contain required information may not be included.

FREEDOM OF INFORMATION AND PROTECTION OF PRIVACY ACT

Personal information provided in submissions relating to matters before Council or Council Committees is collected under the authority of Bylaw 35M2017 and Section 33(c) of the *Freedom of Information and Protection of Privacy (FOIP) Act* of Alberta, and/or the Municipal Government Act (MGA) Section 636, for the purpose of receiving public participation in municipal decision-making and scheduling speakers for Council or Council Committee meetings. **Your name and comments will be made publicly available in the Council agenda.** If you have questions regarding the collection and use of your personal information, please contact City Clerk's Legislative Coordinator at 403-268-5861, or City Clerk's Office, 700 Macleod Trail S.E., P.O. Box 2100, Postal Station 'M' 8007, Calgary, Alberta, T2P 2M5.

Please note that your name and comments will be made publicly available in the Council agenda. Your e-mail address will not be included in the public record.

I have read and understand the above statement.

ENDORSEMENT STATEMENT ON ANTI-RACISM, EQUITY, DIVERSITY AND INCLUSION

The purpose of The City of Calgary is to make life better every day. To fully realize our purpose, we are committed to addressing racism and other forms of discrimination within our programs, policies, and services and eliminating barriers that impact the lives of Indigenous, Racialized, and other marginalized people. It is expected that participants will behave respectfully and treat everyone with dignity and respect to allow for conversations free from bias and prejudice.

I have read and understand the above statement.

First name (required)	Simonetta
Last name (required)	Acteson
Are you speaking on behalf of a group or Community Association? (required)	No
What is the group that you represent?	



What do you wish to do? (required)	Submit a comment
How do you wish to attend?	
You may bring a support person should you require language or translator services. Do you plan on bringing a support person?	
What meeting do you wish to attend or speak to? (required)	Council
Date of meeting (required)	Dec 6, 2022
What agenda item do you wish to comme	ent on? (Refer to the Council or Committee agenda published here.)
(required - max 75 characters)	Heritage Guidelines for the NHCLAP
Are you in favour or opposition of the issue? (required)	Neither
	to bring a presentation or any additional materials to Council, please insert below. achments, 3 MB per pdf document, image, video) il them to publicsubmissions@calgary.ca
Comments - please refrain from providing personal information in this field (maximum 2500 characters)	Please see our attached letter in reference to the proposed Heritage Guidelines (there is no Council reference to these yet on the agenda for December 6th)

William and Simonetta Acteson 214 7th Avenue NE Calgary AB T2E0M7

Calgary City Council

November 28th, 2022

RE: Heritage Guidelines (IPC2022-1045 Attachment 2)

As residents of Crescent Heights we are writing to support the submission from the Crescent Heights Community Association (CHCA) Planning Committee and their listed concerns and requests for changes.

Though we support the adoption of Heritage Guidelines as part of the North Hill Communities Local Area Plan we feel very strongly that the images included in the documents presented to Infrastructure and Planning Committee detract from the intent and eventual success of these Guidelines and must be revised.

We refer specifically to the image located at the bottom of page 14, IPC2022-1045 Attachment 2, as well as pages 6 and 7 of the Implementation Guide.



The repeated image of 3 storey infills appear to consistently conflict with the guidelines as written and presented visually in other parts of both the Guidelines, and the engagement material that was shared with the public.

In particular these images contradict the following:

- 7. Flat roofs are strongly discouraged where visible from the street. (page 10 of IPC2022-1045 Attachment 2)
- 8. The primary roofline visible from the street should have a minimum pitch of 6:12. . (page 10 of IPC2022-1045 Attachment 2)
- Front Facades 12. Development should provide a front projection on the main floor that may be covered or enclosed and that comprises at least a third of the width of the front main floor façade for each unit visible from the street. This front projection could include elements such as: a. porches; b. patios; c. verandas; or, d. sunrooms. (page 11 of IPC2022-1045 Attachment 2)
- 13. Front facades should reference the vertical and horizontal pattern of the streetscape, specifically existing heritage assets on the block. Windows, Materials and Details (page 11 of IPC2022-1045 Attachment 2)
- 14. Large uninterrupted floor-to-ceiling windows are discouraged. (page 11 of IPC2022-1045 Attachment 2)

In addition the images further contradict the Heritage Guidelines as posted and dated September 20th, 2022: pages 4 and 5 – Roof Massing, and Front Facades.

For these Heritage Guidelines to be successful, we strongly feel that the images should be changed to reflect the intent of the Guidelines.

Thank you for your consideration,

Simonetta and William Acteson Via email only.

Please use this form to send your comments relating to an upcoming Council or Committee matter, or to request to speak on an upcoming public hearing item.

In accordance with sections 43 through 45 of Procedure Bylaw 35M2017, the information provided may be included in the written record for Council and Council Committee meetings which are publicly available through www.calgary.ca/ph. Comments that are disrespectful or do not contain required information may not be included.

FREEDOM OF INFORMATION AND PROTECTION OF PRIVACY ACT

Personal information provided in submissions relating to matters before Council or Council Committees is collected under the authority of Bylaw 35M2017 and Section 33(c) of the Freedom of Information and Protection of Privacy (FOIP) Act of Alberta, and/or the Municipal Government Act (MGA) Section 636, for the purpose of receiving public participation in municipal decision-making and scheduling speakers for Council or Council Committee meetings. Your name and comments will be made publicly available in the Council agenda. If you have questions regarding the collection and use of your personal information, please contact City Clerk's Legislative Coordinator at 403-268-5861, or City Clerk's Office, 700 Macleod Trail S.E., P.O. Box 2100, Postal Station 'M' 8007, Calgary, Alberta, T2P 2M5.

Please note that your name and comments will be made publicly available in the Council agenda. Your e-mail address will not be included in the public record.

I have read and understand the above statement.

ENDORSEMENT STATEMENT ON ANTI-RACISM, EQUITY, DIVERSITY AND INCLUSION

The purpose of The City of Calgary is to make life better every day. To fully realize our purpose, we are committed to addressing racism and other forms of discrimination within our programs, policies, and services and eliminating barriers that impact the lives of Indigenous, Racialized, and other marginalized people. It is expected that participants will behave respectfully and treat everyone with dignity and respect to allow for conversations free from bias and prejudice.

I have read and understand the above statement.

First name (required)	Sarah
Last name (required)	Karagianis
Are you speaking on behalf of a group or Community Association? (required)	No
What is the group that you represent?	



What do you wish to do? (required)	Submit a comment	
How do you wish to attend?		
You may bring a support person should you require language or translator services. Do you plan on bringing a support person?		
What meeting do you wish to attend or speak to? (required)	Council	
Date of meeting (required)	Dec 6, 2022	
What agenda item do you wish to comment on? (Refer to the Council or Committee agenda published here .)		
(required - max 75 characters)	Amendments to Land Use Bylaw IP2007	
Are you in favour or opposition of the issue? (required)	In opposition	

If you are submitting a comment or wish to bring a presentation or any additional materials to Council, please insert below. Maximum of 15 MB per submission (5 attachments, 3 MB per pdf document, image, video)

If you have additional files to attach, email them to publicsubmissions@calqary.ca

Four concerns:

- 1. Home Value: I'm concerned that the value of my house will go down due to these discretionary restrictions on development. The foundation of my house has been sinking over time resulting in uneven floors and structural damage and the primary value of the home is in the land.
- 2. Pool of Funds: If this does go through, the amount of money allocated to help individuals fix their homes is too small, even with the increase to \$1.5M. The City sent over 15 back-to-back pages of addresses with approximately 45 address listed on each side the pool of money (first come, first served, with the home owner taking on 50% of the costs) works out to approximately \$1100 per home owner per year. This would not be sufficient for fixing the structural damage, floors, or knob & tube wiring by any means.
- Comments please refrain from providing personal information in this field (maximum 2500 characters)
- 3. Multi-Residential Housing: This initiative appears to go against multi-residential housing which is important for cultivating our urban community more inner city density leads to more vibrant neighborhoods and I'd like the City to be focused on cultivating our communities versus further restricting them.
- 4. Parking: Currently there is no parking available on my lot as I do not back onto a lane. These new guidelines restrict indoor parking to ever be available on my lot, nor is there defined parking on the street as well (it is first come, first served). This would also reduce the value of the house, given Calgary can get as cold as -30 degrees which is why many people have interior parking.

Calgary 🐯

PUBLIC SUBMISSION FORM

5. Discretionary Aspect: I do not like that development plans are approved at the discretion of The City - there should be a better process than this.

From my limited understanding of the City's land use bylaws, I had thought that individuals could apply to have their home identified as a heritage home, rather than this sweeping reform. Given that heritage homes can be massively different in how they've been preserved over the past 100+ years, this seems like a better approach than leaving it to the discretion of a committee.

Please use this form to send your comments relating to an upcoming Council or Committee matter, or to request to speak on an upcoming public hearing item.

In accordance with sections 43 through 45 of Procedure Bylaw 35M2017, the information provided may be included in the written record for Council and Council Committee meetings which are publicly available through www.calgary.ca/ph. Comments that are disrespectful or do not contain required information may not be included.

FREEDOM OF INFORMATION AND PROTECTION OF PRIVACY ACT

Personal information provided in submissions relating to matters before Council or Council Committees is collected under the authority of Bylaw 35M2017 and Section 33(c) of the Freedom of Information and Protection of Privacy (FOIP) Act of Alberta, and/or the Municipal Government Act (MGA) Section 636, for the purpose of receiving public participation in municipal decision-making and scheduling speakers for Council or Council Committee meetings. Your name and comments will be made publicly available in the Council agenda. If you have questions regarding the collection and use of your personal information, please contact City Clerk's Legislative Coordinator at 403-268-5861, or City Clerk's Office, 700 Macleod Trail S.E., P.O. Box 2100, Postal Station 'M' 8007, Calgary, Alberta, T2P 2M5.

Please note that your name and comments will be made publicly available in the Council agenda. Your e-mail address will not be included in the public record.

I have read and understand the above statement.

ENDORSEMENT STATEMENT ON ANTI-RACISM, EQUITY, DIVERSITY AND INCLUSION

The purpose of The City of Calgary is to make life better every day. To fully realize our purpose, we are committed to addressing racism and other forms of discrimination within our programs, policies, and services and eliminating barriers that impact the lives of Indigenous, Racialized, and other marginalized people. It is expected that participants will behave respectfully and treat everyone with dignity and respect to allow for conversations free from bias and prejudice.

I have read and understand the above statement.

First name (required)	Djouher
Last name (required)	Mouhoub
Are you speaking on behalf of a group or Community Association? (required)	No
What is the group that you represent?	



What do you wish to do? (required)	Request to speak	
How do you wish to attend?	In-person	
You may bring a support person should you require language or translator services. Do you plan on bringing a support person?	No	
What meeting do you wish to attend or speak to? (required)	Council	
Date of meeting (required)	5 déc. 22	
What agenda item do you wish to comment on? (Refer to the Council or Committee agenda published here .)		
(required - max 75 characters)	North Hill communities heritage guidelines	
Are you in favour or opposition of the issue? (required)	Neither	
If you are submitting a comment or wish to bring a presentation or any additional materials to Council, please insert below. Maximum of 15 MB per submission (5 attachments, 3 MB per pdf document, image, video) If you have additional files to attach, email them to publicsubmissions@calgary.ca		

Comments - please refrain from providing personal information in this field (maximum 2500 characters)

PUBLIC S

PUBLIC SUBMISSION FORM

Please use this form to send your comments relating to an upcoming Council or Committee matter, or to request to speak on an upcoming public hearing item.

In accordance with sections 43 through 45 of <u>Procedure Bylaw 35M2017</u>, the information provided may be included in the written record for Council and Council Committee meetings which are publicly available through <u>www.calgary.ca/ph</u>. Comments that are disrespectful or do not contain required information may not be included.

FREEDOM OF INFORMATION AND PROTECTION OF PRIVACY ACT

Personal information provided in submissions relating to matters before Council or Council Committees is collected under the authority of Bylaw 35M2017 and Section 33(c) of the *Freedom of Information and Protection of Privacy (FOIP) Act* of Alberta, and/or the Municipal Government Act (MGA) Section 636, for the purpose of receiving public participation in municipal decision-making and scheduling speakers for Council or Council Committee meetings. **Your name and comments will be made publicly available in the Council agenda.** If you have questions regarding the collection and use of your personal information, please contact City Clerk's Legislative Coordinator at 403-268-5861, or City Clerk's Office, 700 Macleod Trail S.E., P.O. Box 2100, Postal Station 'M' 8007, Calgary, Alberta, T2P 2M5.

Please note that your name and comments will be made publicly available in the Council agenda. Your e-mail address will not be included in the public record.

I have read and understand the above statement.

ENDORSEMENT STATEMENT ON ANTI-RACISM, EQUITY, DIVERSITY AND INCLUSION

The purpose of The City of Calgary is to make life better every day. To fully realize our purpose, we are committed to addressing racism and other forms of discrimination within our programs, policies, and services and eliminating barriers that impact the lives of Indigenous, Racialized, and other marginalized people. It is expected that participants will behave respectfully and treat everyone with dignity and respect to allow for conversations free from bias and prejudice.

I have read and understand the above statement.

First name (required)	Mitchell
Last name (required)	Latimer
Are you speaking on behalf of a group or Community Association? (required)	No
What is the group that you represent?	



What do you wish to do? (required)	Submit a comment
How do you wish to attend?	
You may bring a support person should you require language or translator services. Do you plan on bringing a support person?	
What meeting do you wish to attend or speak to? (required)	Council
Date of meeting (required)	Dec 6, 2022
What agenda item do you wish to comme	ent on? (Refer to the Council or Committee agenda published here.)
(required - max 75 characters)	Amendments to Land Use Bylaw 1P2007
Are you in favour or opposition of the issue? (required)	In opposition
If you are submitting a comment or wish to bring a presentation or any additional materials to Council, please insert below. Maximum of 15 MB per submission (5 attachments, 3 MB per pdf document, image, video) If you have additional files to attach, email them to publicsubmissions@calgary.ca	
Comments - please refrain from providing personal information in this field (maximum 2500 characters)	

Hello City Council of Calgary,

I am writing to you to submit my opposition to the proposed amendments to Land Use Bylaw 1P2007 with regards to the Heritage Guideline policy.

My arguments surround my lot in particular, as well as the neighbourhood of Capitol Hill.

My Lot:

- My house is a 1959 build and is not considered a heritage property. It already does not follow most of the design elements laid out in the Heritage Guideline Area policies. I feel it does not make sense to be held to those standards when rebuilding
- When I rebuild, these changes will cause an additional burden to the process in time and therefore money.

Capitol Hill:

- The area should not be considered a heritage area as it has already developed past that point and requiring homes to fit a certain aesthetic doesn't make sense anymore.
 - Only 2 half blocks were chosen for this amendment
 - My side of the street is less than 50% pre 1945 homes.
 - The other side of the street which contributes to the aesthetic of the block is 100% 1990 and newer and 85% 2000 and newer.
 - The block on the other side of the alley is 100% newer than 1945 and 75% 2000 and newer
- The area will constantly be developed as it is near SAIT with revitalization around 16th Ave., 20th Ave and 10th St. Homes requiring Heritage Guideline design elements will be (if not already) far outweighed by a new design to the area making it unnecessary and potentially even detrimental to require these policies.

In closing, the Capitol Hill area should not be subjected to the amendments proposed to the Land Use Bylaw 1P2007 as the area already has and will continue to have a different design aesthetic to the one laid out in the Heritage Guideline policies. Please consider my above arguments when finalizing your decisions.

Regards,

Calgary (₹®)

PUBLIC SUBMISSION FORM

Please use this form to send your comments relating to an upcoming Council or Committee matter, or to request to speak on an upcoming public hearing item.

In accordance with sections 43 through 45 of <u>Procedure Bylaw 35M2017</u>, the information provided **may be included** in the written record for Council and Council Committee meetings which are publicly available through <u>www.calgary.ca/ph</u>. Comments that are disrespectful or do not contain required information may not be included.

FREEDOM OF INFORMATION AND PROTECTION OF PRIVACY ACT

Personal information provided in submissions relating to matters before Council or Council Committees is collected under the authority of Bylaw 35M2017 and Section 33(c) of the *Freedom of Information and Protection of Privacy (FOIP) Act* of Alberta, and/or the Municipal Government Act (MGA) Section 636, for the purpose of receiving public participation in municipal decision-making and scheduling speakers for Council or Council Committee meetings. **Your name and comments will be made publicly available in the Council agenda.** If you have questions regarding the collection and use of your personal information, please contact City Clerk's Legislative Coordinator at 403-268-5861, or City Clerk's Office, 700 Macleod Trail S.E., P.O. Box 2100, Postal Station 'M' 8007, Calgary, Alberta, T2P 2M5.

Please note that your name and comments will be made publicly available in the Council agenda. Your e-mail address will not be included in the public record.

I have read and understand the above statement.

ENDORSEMENT STATEMENT ON ANTI-RACISM, EQUITY, DIVERSITY AND INCLUSION

The purpose of The City of Calgary is to make life better every day. To fully realize our purpose, we are committed to addressing racism and other forms of discrimination within our programs, policies, and services and eliminating barriers that impact the lives of Indigenous, Racialized, and other marginalized people. It is expected that participants will behave respectfully and treat everyone with dignity and respect to allow for conversations free from bias and prejudice.

I have read and understand the above statement.

First name (required)	Judith
Last name (required)	Umbach
Are you speaking on behalf of a group or Community Association? (required)	No
What is the group that you represent?	



What do you wish to do? (required)	Submit a comment	
How do you wish to attend?		
You may bring a support person should you require language or translator services. Do you plan on bringing a support person?		
What meeting do you wish to attend or speak to? (required)	Council	
Date of meeting (required)	Dec 6, 2022	
What agenda item do you wish to comment on? (Refer to the Council or Committee agenda published here .)		
(required - max 75 characters)	Heritage Guideline Area policies, Land Use Bylaw 1P2007 amendments	
Are you in favour or opposition of the issue? (required)	In favour	

If you are submitting a comment or wish to bring a presentation or any additional materials to Council, please insert below. Maximum of 15 MB per submission (5 attachments, 3 MB per pdf document, image, video)

If you have additional files to attach, email them to publicsubmissions@calgary.ca

Comments - please refrain from providing personal information in this field (maximum 2500 characters)

The need for these amendments is pressing. At this moment a Contextual Semi-Detached Dwelling is being constructed on 7 Ave NE immediately adjacent to my house and property. Furthermore, a circular has been distributed by a developer explaining their desire to change the zoning of the lot at 201 7 Ave NE to allow for a Rowhouse Building; such a building recently was constructed on the 2 Street corner block on 7 Avenue. My concern is that there will be no heritage homes remaining by the time the Guidelines have any force. At the moment, the future I see is being squished between tall duplexes until I decide to give up and sell to a developer. While I am in favour of densification, I urge that more careful planning be done to maintain the ambiance of our neighbourhood.

Regarding Changes to Bylaw 1P2007 Council Session Dec 6 9:30AM

Along with the Crescent Heights Community Associations planning committee I am asking for Schedule C to be removed, and that development applications in Heritage Guideline Areas be monitored and reviewed in two years to ensure they are effective.

I support the wording of the heritage guidelines and the land use bylaw amendments, which will ensure all new development applications in heritage guideline areas will be "discretionary" as opposed to "contextual". Discretionary means they will be publicly posted, and the residents and Planning Committee can comment, and we can appeal the final decision. Contextual dwellings cannot be refused by The City or appealed by the public, so long as the design meets the contextual rules in the Land Use Bylaw.

The illustrations in Schedule C of the Heritage Guidelines and related illustrations in the Implementation Guide do not reflect the wording or intent of the guidelines. So Please remove the offending Schedule C and we can all move forward on this.

Thanks Rob Ward

Long time resident of the affected area.



Please use this form to send your comments relating to an upcoming Council or Committee matter, or to request to speak on an upcoming public hearing item.

In accordance with sections 43 through 45 of <u>Procedure Bylaw 35M2017</u>, the information provided **may be included** in the written record for Council and Council Committee meetings which are publicly available through <u>www.calgary.ca/ph</u>. Comments that are disrespectful or do not contain required information may not be included.

FREEDOM OF INFORMATION AND PROTECTION OF PRIVACY ACT

Personal information provided in submissions relating to matters before Council or Council Committees is collected under the authority of Bylaw 35M2017 and Section 33(c) of the *Freedom of Information and Protection of Privacy (FOIP) Act* of Alberta, and/or the Municipal Government Act (MGA) Section 636, for the purpose of receiving public participation in municipal decision-making and scheduling speakers for Council or Council Committee meetings. **Your name and comments will be made publicly available in the Council agenda.** If you have questions regarding the collection and use of your personal information, please contact City Clerk's Legislative Coordinator at 403-268-5861, or City Clerk's Office, 700 Macleod Trail S.E., P.O. Box 2100, Postal Station 'M' 8007, Calgary, Alberta, T2P 2M5.

Please note that your name and comments will be made publicly available in the Council agenda. Your e-mail address will not be included in the public record.

I have read and understand the above statement.

ENDORSEMENT STATEMENT ON ANTI-RACISM, EQUITY, DIVERSITY AND INCLUSION

The purpose of The City of Calgary is to make life better every day. To fully realize our purpose, we are committed to addressing racism and other forms of discrimination within our programs, policies, and services and eliminating barriers that impact the lives of Indigenous, Racialized, and other marginalized people. It is expected that participants will behave respectfully and treat everyone with dignity and respect to allow for conversations free from bias and prejudice.

I have read and understand the above statement.

First name (required)	Robert
Last name (required)	Ward
Are you speaking on behalf of a group or Community Association? (required)	No
What is the group that you represent?	



What do you wish to do? (required)	Submit a comment	
How do you wish to attend?		
You may bring a support person should you require language or translator services. Do you plan on bringing a support person?		
What meeting do you wish to attend or speak to? (required)	Council	
Date of meeting (required)	Dec 6, 2022	
What agenda item do you wish to comment on? (Refer to the Council or Committee agenda published here.)		
(required - max 75 characters)	Amendments to Bylaw 1P2007 - Heritage Guidelines Area	
Are you in favour or opposition of the issue? (required)	In opposition	

If you are submitting a comment or wish to bring a presentation or any additional materials to Council, please insert below. Maximum of 15 MB per submission (5 attachments, 3 MB per pdf document, image, video)

If you have additional files to attach, email them to publicsubmissions@calgary.ca

Comments - please refrain from providing personal information in this field (maximum 2500 characters)

Along with the Crescent Heights Community Associations planning committee I am asking for Appendix C to be removed, and that development applications in Heritage Guideline Areas be monitored and reviewed in two years to ensure they are effective. I support the wording of the heritage guidelines and the land use bylaw amendments, which will ensure all new development applications in heritage guideline areas will be "discretionary" as opposed to "contextual". Discretionary means they will be publicly posted, and the residents and Planning Committee can comment, and we can appeal the final decision. Contextual dwellings cannot be refused by The City or appealed by the public, so long as the design meets the contextual rules in the Land Use Bylaw. The illustrations in Appendix C of the Heritage Guidelines and related illustrations in the Implementation Guide do not reflect the wording or intent of the guidelines. So Please remove the offending Appendix C and we can all move forward on this.

Thanks Rob Ward

Delivered and addressed to the CITY CLERK, THE CITY OF CALGARY, 700 MACLEOD TRAIL SE, Calgary.

Submission to City Council and Planning Dept.

RE: "Potential Changes to the Land Use Bylaw
Related to your property"

IMC 8062

RESPONSE TO THE CITY'S PROPOSED CHANGES TO LAND USE BYLAW IP 2007.

Prepared and submitted by
M. R. Betz
Owner of Heritage Home at
720 First St. NW
Calgary, AB T2M 2R6

November 28, 2022

Thank you for the information on proposed amendments to Land Use Bylaw IP2007. We support this initiative which is to lead to the eventual implementation of the Heritage Guideline to "... ensure that the new homes built in heritage-rich areas of the North Hill Communities are sensitive to the historic context and respect existing heritage assets".

We are fully in support of this endeavor and trust this is but a first step to recognize and respect, even protect heritage assets on the North Hill. As far as we are concerned, the guidelines will have to be amended and refined over time as the proposed guidelines are implemented. Let us give an example of our own home.

We own 720 First St. NW in Crescent Height (listed on page 2 of the provided inventory). This home was constructed between 1899 and 1902 in what wato s then the Municipal Village of Crescent Heights under Territorial Government, before Alberta became a Province. This home is variously referred to as the "Giesbrecht House" (referencing the builder and first owner) or Lincoln Corner (referencing the original street names in the area). Our home has a sandstone foundation and the drains are above grade. The house is balloon framed and has many of its original components. Imagine, lumber had to be ferried across the Bow River and then dragged up the hill buy horse teams.

The information received by mail on November 25, 2022 is commendable as it appears a compilation of historic/heritage homes on the North Hill. The 30 pages itemizing the "List of Parcels subject to Heritage Guidelines..." with a map showing a legend explaining "Parcels within Heritage Guideline Areas" and "Heritage Guideline Areas". In other words, it shows historic properties with a delineating line around them. There is no reference to the edges of those areas and there are omissions due to the orientation of the homes.

For instance, our home at 720 First St. NW is the oldest home in the area on a corner lot. Because it fronts onto First St. NW we had to insist that the house be included in the list. It is on the corner of 7th Avenue NW and First St. NW and was not considered part of the 100 block of 7th Avenue NW. Similarly, there at least two more properties in this area that are not included in the inventory and should be considered. These homes are also on corners and missed out on being included.

The guidelines need to be refined and the extensive list somehow prioritized according to building sensitivity and criteria. Our own home has a rubble sandstone foundation/ basement. It will require different contextual considerations than a home with a solid concrete foundation. The Sandstone foundation needs to be re-pointed periodically to ensure its integrity. In spite of this, extremely heavy equipment going by or excavations in the vicinity causes vibrations which loosen the mortar joining the sandstone. In other words, excavations in close proximity need to be considered when development is reviewed and evaluated. The edges shown around the Heritage Guideline Ares need to be refined to truly protect heritage assets.

The cover letter from the City mentions "contextual". Without explanation or some operational description we are unable to respond to "contextual" other than to re-iterate that context and edges are critical in evaluating development proposals in special areas such as heritage areas.

There is no priority assigned to the list of historic houses. We suggest that over time these homes be the valuated in terms of age, condition and so on. Without information regarding the priority assigned to these sites, we are unable to respond to the received swath of papers in any thorough and thoughtful way.

May we suggest that the City and its Planning Dept. analyze the review process and possibly give the Heritage Authority the ability to review and recommend. There is no reference as to how these guidelines will be operationalized.

Coming back to our c.1900 home, which is shown on the edge of a Heritage Guideline Area, how will fragility of historic homes be considered this when development is reviewed?

In summary we support any effort that may lead to the recognition, consideration, perhaps even protection of our important heritage assets.

Respectfully submitted by M.R. Betz

720 First Street NW
Calgary, Alberta T2M 2R6

Thank you. We are available for discussion. Our phone number is readily available through City data base.

Attachment: Copy of Information supplied to us as the basis for this response.

Illustration: The house at Lincoln Corner.

The House at Lincoln Corner

y Protessor Z

This stately two-and-a-half storey balloon-framed, cedar-sided house can be found on the southeast corner of 7th Avenue and 1st Street SW. It dates back to 1903, which makes it the oldest-known house in Crescent Heights. The home was once known as Lincoln Corner, a reference to the 1910 sidewalk stamp "Lincoln Avenue", which-although misspelled- can still be seen out front on the corner. On the house's title is a 1904 building restriction prohibiting the operation of "bawdy" houses and "public" houses on the site, which the current owner has left on title as a quaint reminder of times passed. In this article, we'll spend a bit of time looking at the history of the old house. But the story of one of its residents is possibly more intriguing.

Before WW1, property developer John Steinbrecher and his family lived here. John was a prominent Calgarian who had founded the German-American Colonization Company in 1906, with the stated intent of bringing Germans from the USA to Canada. One of Steinbrecher's plans was to establish new Calgary subdivisions for "Germans moving out of Bridgeland and Riverside." These new areas included Balmoral, Avondale, Belfast, La Grange, Highland Park, and Pullman, some of which only ever existed on paper.

The attached 1913 map includes some of the subdivisions planned by Steinbrecher's company. His palatial La Grange residence would today stand in the northwest community of Highwood, and a promo for the company- including an artist's conceptual view of his house- appeared in

lication called "Cala 1911 "booster" pubon the Highland Park which certain accomplish-One of the company's gary, Sunny Alberta.' plan was to eventu-ally extend the road subdivision map. The of fourth Street NW, a 110 foot-wide bouments though, was "Grand the construction of levard running west appears as Boulevard



all the way east to the Nose Creek valley. A 1924 airphoto of Calgary- also attached- includes the remnants of the roadway between fourth Street NW and 14th Street NW, at 43rd Avenue. As late as the early 1950s, evidence of it could still be seen on airphotos.

When the census-taker came to call in 1911, John Steinbrecher, his wife Rose, and their five children all lived at Lincoln Corner. John's oldest son Arthur (32) assisted him with sales, while daughters Minnie (21) and Sarah (19) were stenos for the firm. Sadly for the family, the onset of WW1 spelled an end to their dreams of prosperity in Calgary.

Following the family's departure from their Seventh Avenue home, William Nettleton- an assistant manager at Birks- lived in the property until 1926. By 1931, Mrs. Eva McDonald moved in. Eva operated the Crescent Road Miniature Golf Club at the time. But by 1950, the old house had become a triplex and then, a boarding house. Finally, the oversized lot was subdivided to allow for the construction of a bungalow on the southern half (an early example of a laneway house, I suppose). Recent years have seen the house substantially renovated by its heritage-conscious owner, who has converted it back to a single-family dwelling. We're crossing our fingers that this house won't some day be demolished and the lot "improved," as has been the fate of so many similar homes on view lots in the area.

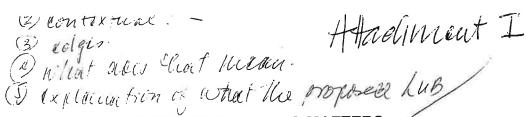
For anyone interested in learning more about the history and restoration of 720 1st Street NW- as related by its owner- its story can be accessed on-line via the Calgary Public Library's special collection of 2013 Calgary Century Homes.

References: 1911 Prairies Census (on-line); 1911 publication "Calgary, Sunny Alberta" and 1914 Morning Albertan business supplement, both held at Glenbow Archives; Henderson's Directory- various years; City of Calgary interactive 1924 airphoto; information provided by current homeowner during 1913 Century Homes Calgary campaign









NOTICE OF PUBLIC HEARING ON PLANNING MATTERS www.calgary.ca/development

IMC 8062

Potential changes to the Land Use Bylaw related to your property

Why did I receive this letter?

The City is proposing amendments to Land Use Bylaw 1P2007 to support implementation of Heritage Guideline Area policies.

You are receiving this letter because our records show that you own a property that is either located within or adjacent to an identified Heritage Guideline Area. You are hereby advised that City Council will hold a Public Hearing in Council Chamber, Calgary Municipal Building 800 Macleod Trail S.E., at the Combined Meeting of Council on Tuesday, December 6, 2022, which commences at 9:30 a.m.

The precise timing of Council's consideration of this item is not certain as Council will confirm the order of the agenda near the beginning of the meeting. Please also note that if the item has not been completed by 9:30 p.m., Council may reconvene at 1:00 p.m. on the next business day, or as otherwise directed by Council.

What are the proposed changes to the Land Use Bylaw?

The amendments propose changing the General Rules for Low Density Residential Land Use Districts (Part 5, Division 1 of the Land Use Bylaw) so that Contextual Single Detached Dwelling, Contextual Semi-detached Dwelling, and permitted use Rowhouse Building are not allowed in a Heritage Guideline Area identified on a Heritage Guideline Area Map in the Land Use Bylaw. Discretionary uses including Single Detached Dwelling, Semi-detached Dwelling, and Rowhouse Building will still be allowable in existing land use districts that list those uses. The amendments also include adding new Heritage Guideline Area Maps to the Land Use Bylaw within the communities of Capitol Hill, Crescent Heights, Mount Pleasant, Renfrew, Rosedale and Tuxedo Park.

For information about the proposed changes and the North Hill Communities Heritage Guidelines please visit: calgary.ca/nhcheritageguidelines.

Can I review these changes in more detail?

The proposed bylaws and documents relating to these items are available for electronic inspection on The City of Calgary website: Calgary.ca/PlanningMatters. The information available on the website is not provided as an official record but is made available online as a public service for the public's convenience. If you wish to inspect the proposed bylaws and documents relating to these items in another manner, please contact the City Clerk's Legislative Coordinator at PublicSubmissions@Calgary.ca or by phone at 403-268-5861.

Can I submit my comments to City Council?

Persons wishing to submit comments or file a petition concerning these matters may do so electronically or by paper, and include the name of the writer, mailing address, electronic address (as applicable) and must focus on the application and its planning merits. Submissions with defamatory content and/or offensive language will be filed by the City Clerk and not published in the Council Agenda or shared with Members of Council. Only those submissions received by the City Clerk not later than 12:00 p.m. (noon), Tuesday, November 29, 2022, shall be included in the Agenda of Council. Submissions must be addressed to Office of the City Clerk, The City of Calgary 700 Macleod Trail S.E. P.O. Box 2100, Postal Station 'M' Calgary, Alberta T2P 2M5.

Submissions may be hand delivered, mailed, faxed to 403-268-2362, or submitted online at Calgary.ca/PublicSubmissions.

The personal information in submissions made is collected under the authority of the Alberta Freedom of Information and Protection of Privacy Act, Section 33(c) for the purpose of public participation in land use decision making. Submissions meeting criteria will be included in the public meeting Council Agenda as received. The personal information included in the submission will be publicly available, in accordance with Section 40(1) of the FOIP Act. If you have any questions regarding the collection of this information please contact 311 for the FOIP Program Administrator, Planning & Development Department, IMC#8115, P.O. Box 2100, Stn "M", Calgary, AB T2P 2M5.

What if I submit my comments late?

Late submissions will not be accepted in the City Clerk's Office.

How will my comments/submission be used?

Submissions received by the published deadline will be included in the Council Agenda and distributed to Members of Council for their consideration when addressing the issue before them.

Can I address City Council?

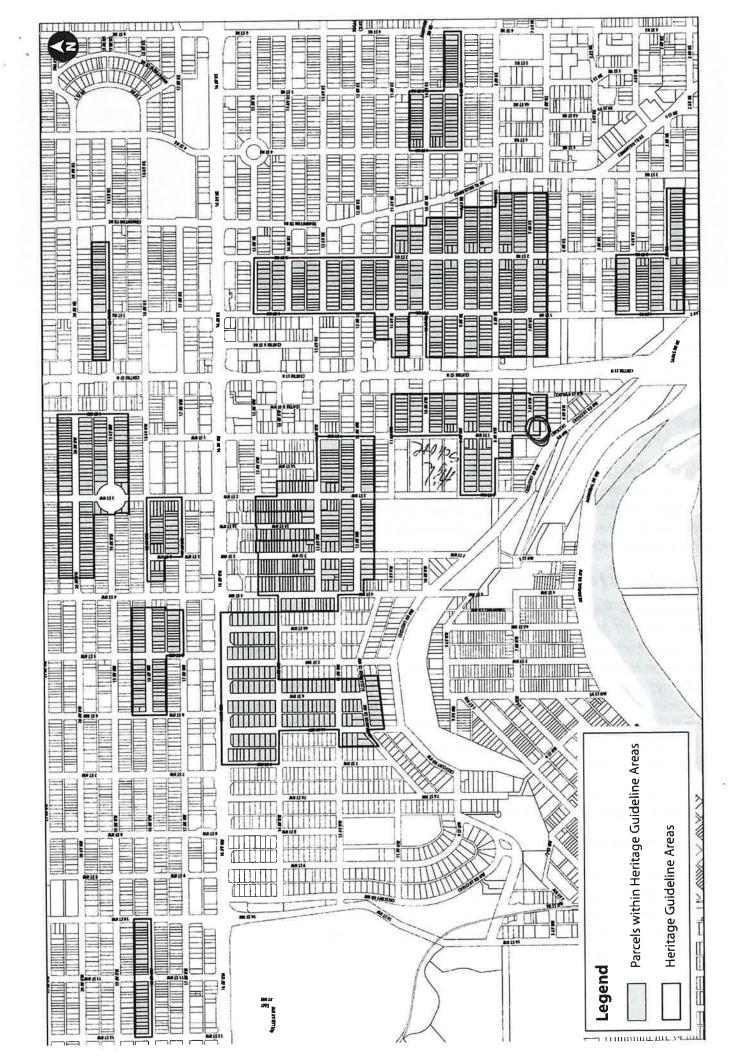
Yes, any person who wishes to address Council on any matter mentioned in this letter may do so for a period FIVE MINUTES. The five (5) minutes shall be exclusive of any time required to answer questions. Persons addressing Council shall limit their comments to the matter contained in the report and the recommendations being discussed. To register to speak or for further information, contact the City Clerk's Office electronically at: Calgary.ca/PublicSubmissions, or by phone at 403-268-5861.

Can I distribute additional material at the meeting?

Anyone wishing to distribute additional material at the meeting shall supply the City Clerk's Office with an electronic copy online at: Calgary.ca/PublicSubmissions, or a paper copy at the meeting. It should be noted that such additional material will require approval of the Mayor before distribution to Members of Council. Personal information provided in submissions relating to matters before Council or Council Committees is collected under the authority of Bylaw 35M2017, Section 33(c) of the Freedom of Information and Protection of Privacy (FOIP) Act of Alberta, and/or the Municipal Government Act (MGA) Section 230 and 636, for the purpose of receiving public participation in municipal decision-making. Your name and comments will be made publicly available in the Council agenda. If you have questions regarding the collection and use of your personal information, please contact the City Clerk's Legislative Coordinator at PublicSubmissions@calgary.ca, or by phone at 403-268-5861.

Katarzyna Martin, CITY CLERK

The uses and rules that apply to different land use designations are found in the Land Use Bylaw 1P2007 www.calgary.ca/landusebylaw except those for the DC District which are available from Planning & Development. Please direct questions with regard to the matters mentioned herein to 403-268-5311.





What are Heritage Guidelines?

Since November 2021, we have been working with area residents, community associations, heritage advocates, home builders and developers to create Heritage Guidelines for areas in the North Hill Communities with concentrations of heritage assets, sometimes known as character homes. Heritage assets are privately-owned structures, typically constructed prior to 1945, that significantly retain their original form, scale, massing, window/door pattern and architectural details or materials.

The Heritage Guidelines will help ensure that new houses built in heritage-rich areas of the North Hill Communities are sensitive to the historic context and respect existing heritage assets. The Heritage Guidelines will be included as an amendment to the North Hill Communities Local Area Plan, the long-range planning policy document that guides growth and change within these communities. These will be the first areas in Calgary to benefit from Heritage Guidelines.

Land Use Bylaw amendments

To implement the Heritage Guidelines, The City is also bringing forward amendments to Land Use Bylaw 1P2007 so that Contextual Single Detached Dwelling, Contextual Semi-detached Dwelling, and permitted use Rowhouse Building are not allowed in the Heritage Guideline Areas. Discretionary uses such as Single Detached Dwelling, Semi-detached Dwelling, and Rowhouse Buildings are still allowed where the existing land use district list those uses. Discretionary uses are uses within each district of the Land Use Bylaw which can be approved, subject to conditions, at the discretion of the Development Authority. The amendments will enable implementation of the Heritage Guidelines through the Development Permit process and will apply to new homes and significant exterior renovations such as additions within these areas.

You are receiving this letter as your home is either located within or adjacent to a Heritage Guideline Area identified on the attached map.

Learn more and get involved

The North Hill Communities Heritage Guidelines and associated amendments to Land Use Bylaw 1P2007 will be presented to Council on December 6, 2022. At that time, Council will hold a public hearing prior to making a decision. Visit <u>calgary.ca/nhcheritageguidelines</u> to learn more about the Heritage Guidelines. For more information on how to watch or participate at Council, please visit <u>calgary.ca/meetings</u>.

CRESCENT HEIGHTS	229 13 AV NW	PLAN 3946N BLOCK 8 THE EAST HALF OF LOT 3
CRESCENT HEIGHTS	207 13 AV NW	PLAN 3946N BLOCK 8 THE EAST HALF OF LOT 8
CRESCENT HEIGHTS	311 13 AV NW	PLAN CALGARY 3946N BLOCK NINE (9) THE EASTERLY FIVE (5) FEET OF LOT SEVEN (7) AND THAT PORTION OF LOT EIGHT (8) LYING WEST OF THE EASTERLY TEN (10) FEET OF SAID LOT EIGHT (8)
CRESCENT HEIGHTS	231 13 AV NE	PLAN CALGARY 470P BLOCK TWENTY THREE (23) THE EAST HALF OF LOT THIRTY THREE (33) AND ALL OF LOT THIRTY FOUR (34)
CRESCENT HEIGHTS	219 15 AV NE	PLAN 791P BLOCK 25 LOTS 27 AND 28
		PLAN 470P BLOCK 21 THAT PORTION OF LOT 4 WHICH LIES TO THE WEST OF THE EASTERLY 10 FEET THEREOF AND THE WHOLI
CRESCENT HEIGHTS	228 10 AV NE	OF LOT 5
CRESCENT HEIGHTS	305 10 AV NE	PLAN 470P BLOCK 28 THE WEST HALF OF LOT 20 AND ALL OF LOT 21
CRESCENT HEIGHTS	224 13 AV NE	PLAN 791P BLOCK 24 THE WEST HALF OF LOT 7 AND ALL OF LOT 8
CRESCENT HEIGHTS	232 14 AV NE	PLAN 791P BLOCK 25 LOTS 2 AND 3 PLAN CALGARY 470P BLOCK TWENTY SEVEN (27) THE SOUTHERLY THIRTY SEVEN AND ONE HALF (37 1/2) FEET OF THE
CRESCENT HEIGHTS	916 2 ST NE	NORTHERLY EIGHTY TWO AND ONE HALF (82 1/2) FEET THROUGHOUT LOTS TWENTY FOUR (24) TO TWENTY SEVEN (27) INCLUSIVE
CRESCENT HEIGHTS	1120 2 ST NE	PLAN CALGARY 470P BLOCK TWENTY NINE (29) THE NORTH FORTY FIVE (45) FEET THROUGHOUT OF LOTS SIXTEEN (16) TO TWENTY (20) INCLUSIVE
CRESCENT HEIGHTS	223 12 AV NE	PLAN 470P BLOCK 22 LOT 30 AND THE W 1/2 OF LOT 31
CRESCENT HEIGHTS	201 15 AV NE	PLAN 791P BLOCK 25 LOTS 19 AND 20
CRESCENT HEIGHTS	812 2 ST NE	PLAN 1332N BLOCK 11 THE MOST SOUTHERLY 40 FEET THROUGHOUT OF LOTS 33 AND 34 AND THAT PORTION OF LOT 35 WHICH LIES SOUTH OF THE MOST NORTHERLY 80 FEET OF SAID LOT 35
CRESCENT HEIGHTS	818 2 ST NE	PLAN 1332N BLOCK 11 THE NORTHERLY 40 FEET OF LOTS 33, 34 AND 35
	908 2 ST NE	PLAN CALGARY 470P BLOCK TWENTY SEVEN (27) THE NORTHERLY 15.24 METRES IN PERPENDICULAR WIDTH OF LOT TWENTY EIGHT (28) AND THE NORTHERLY 15.24 METRES IN PERPENDICULAR WIDTH OF LOT TWENTY NINE (29)
CRESCENT HEIGHTS	221 12 AV NE	PLAN 470P BLOCK 22 THE EAST HALF OF LOT 28 AND ALL OF LOT 29
CRESCENT HEIGHTS		PLAN 3946N BLOCK 12 LOTS 11 AND 12
CRESCENT HEIGHTS	317 12 AV NW	PLAN 3946N BLOCK 8 THE WEST HALF OF LOT 3
CRESCENT HEIGHTS	231 13 AV NW	PLAN 3946N BLOCK 10 LOT 4
CRESCENT HEIGHTS	411 13 AV NW	PLAN CALGARY 3946N BLOCK EIGHT (8) THE EAST HALF OF LOT SEVEN (7)
CRESCENT HEIGHTS	213 13 AV NW	PLAN 470P BLOCK 22 THAT PORTION OF LOT 25 WHICH LIES TO THE EAST OF THE WESTERLY 21 FEET AND ALL OF LOT 26
CRESCENT HEIGHTS	215 12 AV NE	PLAN CALGARY 470P BLOCK TWENTY ONE (21) THE EAST HALF OF LOT TWENTY SEVEN (27) AN THE WHOLE OF LOT TWENTY
CRESCENT HEIGHTS	217 11 AV NE	EIGHT (28)
CRESCENT HEIGHTS	234 12 AV NE	PLAN 470P BLOCK 23 LOTS 2 AND 3
CRESCENT HEIGHTS	401 12 AV NW	PLAN 3946N BLOCK 11 LOT 6
CRESCENT HEIGHTS	238 13 AV NE	PLAN 791P BLOCK 24 LOT 1
CRESCENT HEIGHTS	720 1 ST NW	PLAN 4456R BLOCK 33 THE MOST NORTHERLY 65 FEET THROUGHOUT OF LOTS 1 TO 4 INCLUSIVE
CRESCENT HEIGHTS	219 13 AV NE	PLAN 470P BLOCK 23 LOTS 28 AND 29
CRESCENT HEIGHTS	230 12 AV NE	PLAN 470P BLOCK 23 LOT 4 AND THE EAST HALF OF LOT 5
CRESCENT HEIGHTS	215 10 AV NE	PLAN 470P BLOCK 20 THE EAST HALF OF LOT 25 AND ALL OF LOT 26 AND THE WEST 2 1/2 FEET OF LOT 27
CRESCENT HEIGHTS	1426 4 ST NW	PLAN 3946N BLOCK 1 THE SOUTH 4 FEET OF LOT 22 AND ALL OF LOT 23
CRESCENT HEIGHTS	223 13 AV NE	PLAN 470P BLOCK 23 LOTS 30 AND 31
CRESCENT HEIGHTS	315 13 AV NW	PLAN 3946N BLOCK 9 THAT PORTION OF LOT 7 WHICH LIES TO THE WEST OF THE EASTERLY 5 FEET THROUGHOUT THE SAID LOT 7
CRESCENT HEIGHTS	218 11 AV NE	PLAN 470P BLOCK 22 LOT 10
CRESCENT HEIGHTS	335 12 AV NW	PLAN 3946N BLOCK 12 THE EAST HALF OF LOT 2 AND ALL OF LOT 3
CRESCENT HEIGHTS	222 14 AV NE	THE WEST 17 FEET, 4 INCHES OF LOT 7 ALL LOT 8
CRESCENT HEIGHTS	209 10 AV NE	PLAN 470P BLOCK 20 THAT PORTION OF LOT 22 WHICH LIES TO THE EAST OF THE WESTERLY 12 FEET 6 INCHES OF THE SAID LOT 22 AND ALL OF LOT 23
CRESCENT HEIGHTS	313 10 AV NE	PLAN 470P BLOCK 28 THE WESTERLY 0.305 METRES IN PERPENDICULAR WIDTH THROUGHOUT OF LOT 15 AND ALL OF LOT 16
CRESCENT HEIGHTS	233 12 AV NW	PLAN 3946N BLOCK 13 LOT 4
CRESCENT HEIGHTS	301 12 AV NW	PLAN 3946N BLOCK 12 LOTS 19 AND 20
CRESCENT HEIGHTS	216 8 AV NE	PLAN 470P BLOCK 19 LOT 11
CRESCENT HEIGHTS	331 7 AV NE	PLAN 1332N BLOCK 10 THE EASTERLY 16 2/3 FEET OF LOT 48 AND THE WESTERLY 16 2/3 FEET OF LOT 49
CRESCENT HEIGHTS	320 12 AV NW	PLAN 3946N BLOCK 9 THE MOST WESTERLY 12 1/2 FEET OF LOT 19 AND THE WHOLE OF LOT 20
		PLAN CALGARY 3946N BLOCK TEN (10) THAT PORTION OF LOT SEVEN (7) WHICH LIES TO THE EAST OF THE WESTERLY TEN (10)
CRESCENT HEIGHTS	402 12 AV NW	FEET OF THE SAID LOT SEVEN (7)

List of Parcels Subject to Heritage Guideline Area Land Use Bylaw Amendments

	Location Municipal	
Community Name	Address	Location Legal Address
Capitol Hill	1230 18 AV NW	PLAN 3150 P BLOCK 13 LOT 15 AND THE EAST HALF OF LOT 16
Capitol Hill	1202 18 AV NW	PLAN CALGARY 3150P BLOCK THIRTEEN (13) LOT ONE (1) AND THE EAST HALF OF LOT TWO (2)
Capitol Hill	1106 18 AV NW	PLAN 3150P BLOCK 12 LOT 3
Capitol Hill	1110 18 AV NW	PLAN 3150P BLOCK 12 LOT 5
Capitol Hill	1228 18 AV NW	PLAN 3150P BLOCK 13 LOT 14
Capitol Hill	1236 18 AV NW	PLAN 3150P BLOCK 13 LOT 18
Capitol Hill	1112 18 AV NW	PLAN 3150P BLOCK 12 LOT 6
Capitol Hill	1132 18 AV NW	PLAN 3150P BLOCK 12 LOTS 15 AND 16
Capitol Hill	1208 18 AV NW	PLAN 3150P BLOCK 13 LOT 4 AND THE EAST HALF OF LOT 5
Capitol Hill	1220 18 AV NW	PLAN 3150P BLOCK 13 LOTS 9 AND 10
Capitol Hill	1222 18 AV NW	PLAN 3150P BLOCK 13 LOT 11 AND THE EAST HALF OF LOT 12
Capitol Hill	1142 18 AV NW	PLAN 3150P BLOCK 12 LOT 20
Capitol Hill	1216 18 AV NW	PLAN 3150P BLOCK 13 LOT 8
Capitol Hill	1114 18 AV NW	PLAN 3150P BLOCK 12 LOT 7
Capitol Hill	1120 18 AV NW	PLAN 3150P BLOCK 12 THE WEST HALF OF LOT 9 AND ALL OF LOT 10
Capitol Hill	1122 18 AV NW	PLAN 3150P BLOCK 12 LOTS 11 AND 12
Capitol Hill	1206 18 AV NW	PLAN 3150P BLOCK 13 THE WEST HALF OF LOT 2 AND ALL OF LOT 3
Capitol Hill	1226 18 AV NW	PLAN CALGARY 3150P BLOCK THIRTEEN (13) THE WEST HALF OF LOT TWELVE (12) AND ALL OF LOT THIRTEEN (13)
Capitol Hill	1240 18 AV NW	PLAN 3150P BLOCK 13 LOTS 19 AND 20
Capitol Hill	1118 18 AV NW	PLAN 3150P BLOCK 12 LOT 8 AND THE FAST HALF OF LOT 9
Capitol Hill	1102 18 AV NW	PLAN 3150P BLOCK 12 LOTS 1 AND 2
Capitol Hill	1212 18 AV NW	PLAN 3150P BLOCK 13 THE WEST HALF OF LOT 5 AND ALL OF LOT 6
Capitol Hill	1234 18 AV NW	PLAN CALGARY 3150P BLOCK THIRTEEN (13) THE WEST HALF OF LOT SIXTEEN (16) AND ALL OF LOT SEVENTEEN (17)
Capitol Hill	1108 18 AV NW	PLAN 3150P BLOCK 12 LOT 4
Capitol Hill	1128 18 AV NW	PLAN 3150P BLOCK 12 LOTS 13 AND 14
Capitol Hill	1138 18 AV NW	PLAN 3150P BLOCK 12 LOT 18
Capitol Hill	1136 18 AV NW	PLAN 3150P BLOCK 12 LOT 17
Capitol Hill	1214 18 AV NW	PLAN 3150P BLOCK 13 LOT 7
Capitol Hill	1140 18 AV NW	PLAN 3150P BLOCK 12 LOT 19
CRESCENT HEIGHTS	216 11 AV NE	PLAN 470P BLOCK 22 LOT 11
CRESCENT HEIGHTS	1421 2 ST NW	PLAN 2511W BLOCK A LOT 18
CRESCENT HEIGHTS	1437 2 ST NW	PLAN 4923R BLOCK 1 LOT 17
CRESCENT HEIGHTS	1408 2 ST NW	PLAN 1315U BLOCK 5 THE SOUTHERLY 8 FEET 4 INCHES OF LOT 3 AND ALL OF LOT 4
CRESCENT HEIGHTS	1312 2 ST NW	PLAN 840EJ LOT D
CRESCENT HEIGHTS	1603 2 ST NW	PLAN 4923R BLOCK 1 LOT 14
		PLAN 3946N BLOCK 9 THE NORTH 30 FEET OF THE SOUTHERLY 78 FEET OF THE EASTERLY 10 FEET OF LOT 8 AND THE
CRESCENT HEIGHTS	1317 2 ST NW	NORTHERLY 30 FEET OF THE SOUTHERLY 78 FEET OF LOTS 9 & 10
CRESCENT HEIGHTS	1321 2 ST NW	PLAN 3946N BLOCK 9 THE NORTHERLY 60 FEET THROUGHOUT LOTS 9 AND 10
CDECOENT VIII	2004 57 NE	PLAN CALGARY 1332N BLOCK THIRTEEN (13) THE NORTH SIXTY TWO AND FIVE TENTHS (62.5) FEET THROUGHOUT OF LOTS ONE
CRESCENT HEIGHTS	320 1 ST NE	(1) TO FOUR (4) INCLUSIVE
CRESCENT HEIGHTS	229 14 AV NE	PLAN 791P BLOCK 24 LOTS 33 AND 34
CRESCENT HEIGHTS	201 10 AV NE	PLAN 470P BLOCK 20 LOTS 19 AND 20
CRESCENT HEIGHTS	309 10 AV NE	PLAN 470P BLOCK 28 LOT 19 AND THE EAST HALF OF LOT 20
CRESCENT HEIGHTS	229 10 AV NE	PLAN 470P BLOCK 20 THE EAST HALF OF LOT 32, THE EASTERLY 7.5 FEET OF THE WEST HALF OF LOT 32 AND ALL OF LOT 33
CRESCENT HEIGHTS	230 13 AV NE	PLAN 791P BLOCK 24 LOTS 4 AND 5
CRESCENT HEIGHTS	217 12 AV NE	PLAN 470P BLOCK 22 LOT 27 AND THE WEST HALF OF LOT 28
	= =	PLAN CALGARY 3946N BLOCK TEN (10) THAT PORTION OF LOT NINE (9) WHICH LIES TO THE EAST OF A LINE DRAWN PARALLEL
CRESCENT HEIGHTS	410 12 AV NW	WITH AND SIXTEEN (16) FEET EIGHT (8) INCHES PERPENDICULARLY DISTANT EAST FROM THE WESTERN BOUNDARY THEREOF
CRESCENT HEIGHTS	201 12 AV NW	PLAN 3946N BLOCK 13 THAT PORTION OF LOT 18 WHICH LIES TO THE EAST OF THE WEST 15 FEET THEREOF AND ALL OF LOTS 19 AND 20
RESULINI HEIGHIS	201 12 AV NW	TO AIND ZO

		L CONTRIBUTED AND AND AND AND AND AND AND AND AND AN
CRESCENT HEIGHTS	1501 3 ST NW	PLAN 3946N BLOCK 1 LOT 46
CRESCENT HEIGHTS	225 14 AV NE	PLAN 791P BLOCK 24 LOT 31
CRESCENT HEIGHTS	223 14 AV NE	PLAN 791P BLOCK 24 LOT 30
CRESCENT HEIGHTS	222 12 AV NE	PLAN 470P BLOCK 23 LOT 8
CRESCENT HEIGHTS	229 12 AV NE	PLAN 470P BLOCK 22 LOT 33
CRESCENT HEIGHTS	231 12 AV NE	PLAN 470P BLOCK 22 LOT 34
CRESCENT HEIGHTS	212 13 AV NE	PLAN 791P BLOCK 24 LOTS 13 AND 14
CRESCENT HEIGHTS	306 10 AV NE	PLAN 470P BLOCK 29 THE EAST 1/2 OF LOT 22 AND ALL OF LOT 23
CRESCENT HEIGHTS	230 11 AV NE	PLAN 470P BLOCK 22 LOT 3
CRESCENT HEIGHTS	210 14 AV NE	PLAN 791P BLOCK 25 THE WEST HALF OF LOT 13 AND THE WHOLE OF LOT 14
		PLAN 3946N BLOCK 10 THAT PORTION OF THE EAST HALF OF LOT 3 WHICH LIES SOUTHERLY OF THE NORTHERLY 120 FEET OF
CRESCENT HEIGHTS	413R 13 AV NW	SAID LOT
CRESCENT HEIGHTS	236 12 AV NE	PLAN 470P BLOCK 23 LOT 1 PLAN CALGARY 470P BLOCK TWENTY TWO (22) LOT TWENTY THREE (23) AND THE WESTERLY SEVENTEEN (17) FEET
	044.42.41/NE	THROUGHOUT LOT TWENTY FOUR (24)
CRESCENT HEIGHTS	211 12 AV NE	PLAN 3946N BLOCK 8 LOT 21
CRESCENT HEIGHTS	222 12 AV NW	PLAN 2511W BLOCK B THE EASTERLY 35 FEET OF LOTS 1, 2 AND 3
CRESCENT HEIGHTS	326 13 AV NW	PLAN CALGARY 3946N BLOCK TEN (10) THE WESTERLY SIXTEEN (16) FEET EIGHT (8) INCHES OF LOT NINE (9) AND THE EASTERLY
CRESCENT HEIGHTS	412 12 AV NW	SIXTEEN (16) FEET EIGHT (8) INCHES OF LOT TEN (10)
	215 13 AV NE	PLAN 470P BLOCK 23 LOT 25 AND THE WEST HALF OF LOT 26
CRESCENT HEIGHTS	213 13 AV NE	PLAN CALGARY 470P BLOCK TWENTY (20) THAT PORTION OF LOT TWENTY EIGHT (28) LYING EAST OF THE MOST WESTERLY
		SEVENTEEN (17) FEET SIX (6) INCHES THEREOF ALL LOT TWENTY NINE (29) AND THE MOST WESTERLY SEVENTEEN (17) FEET SIX
CRESCENT HEIGHTS	221 10 AV NE	(6) INCHES OF LOT THIRTY (30)
CRESCENT HEIGHTS	235 10 AV NE	PLAN 470P BLOCK 20 THE EASTERLY 2 FEET THROUGHOUT LOT 35 AND ALL OF LOT 36
CRESCENT HEIGHTS	205 15 AV NE	PLAN 791P BLOCK 25 LOT 21
CRESCENT HEIGHTS	228 11 AV NE	PLAN 470P BLOCK 22 LOT 4
CRESCENT HEIGHTS	218 10 AV NE	PLAN 470P BLOCK 21 LOT 10
CRESCENT HEIGHTS	210 12 AV NW	PLAN 3946N BLOCK 8 LOT 15
CRESCENT HEIGHTS	324 13 AV NW	PLAN 2511W BLOCK B LOTS 27 AND 28
CRESCENT HEIGHTS	209 11 AV NE	PLAN 470P BLOCK 21 THE EAST HALF OF LOT 22 AND ALL OF LOT 23
CRESCENT HEIGHTS	211 10 AV NE	PLAN 470P BLOCK 20 LOT 24 AND THE WEST HALF OF LOT 25
CRESCENT HEIGHTS	420 12 AV NW	PLAN CALGARY 3946N BLOCK TEN (10) THE WEST HALF OF LOT ELEVEN(11)
CRESCENT HEIGHTS	334 12 AV NW	PLAN 3946N BLOCK 9 LOTS 27 AND 28
CRESCENT HEIGHTS	309 13 AV NW	THE EAST 10 FEET OF THE NORTH 60 FEET OF LOT 8
CRESCENT HEIGHTS	202 13 AV NE	PLAN 791P BLOCK 24 LOT 18
CRESCENT HEIGHTS	209 8 AV NW	PLAN 4338FD LOT 4
CRESCENT HEIGHTS	1515 3 ST NW	PLAN 3946N BLOCK 1 LOT 53
CRESCENT HEIGHTS	1313 3 37 1144	PLAN CALGARY 3946N BLOCK TEN (10) THE NORTH THIRTY SEVEN AND FIVE TENTHS (37.5) FEET OF THE SOUTH SEVENTY FIVE
CRESCENT HEIGHTS	1313 3 ST NW	(75) FEET OF LOTS FIVE (5) AND SIX (6)
CRESCENT HEIGHTS	1403 3 ST NW	PLAN 3946N BLOCK 1 THE MOST EASTERLY 100 FEET OF LOT 37
CRESCENT HEIGHTS	1415 3 ST NW	PLAN 3946N BLOCK 1 LOT 43
CRESCENT HEIGHTS	1505 3 ST NW	PLAN 3946N BLOCK 1 LOTS 48 AND 49
CRESCENT HEIGHTS	315 2 ST NE	PLAN 1332N BLOCK 13 THE MOST NORTHERLY 1/2 OF LOT 18, 19 AND 20
		PLAN 1332N BLOCK 14 THOSE PORTION OF LOTS 18, 19 AND 20 WHICH LIE TO THE NORTH OF THE SOUTHERLY 75 FEET
CRESCENT HEIGHTS	419 2 ST NE	THROUGHOUT OF SAID LOTS AND BEING 45 FEET WIDE MORE OR LESS
CRESCENT HEIGHTS	310 10 AV NE	PLAN 470P BLOCK 29 LOTS 24 AND 25
CRESCENT HEIGHTS	208 14 AV NE	PLAN 791P BLOCK 25 LOT 15
	440C D CT :::::	PLAN 2511W BLOCK B THAT PORTION OF LOT 3 WHICH LIES TO THE WEST OF THE EASTERLY 35 FEET THROUGHOUT OF SAID LOT 3 AND ALL OF LOT 4
CRESCENT HEIGHTS	1406 3 ST NW	PLAN 2511W BLOCK B THE NORTH 12 1/2 FEET OF LOT 9 AND ALL OF LOT 10
CRESCENT HEIGHTS	1420 3 ST NW	
CRESCENT HEIGHTS	1510 3 ST NW	PLAN 4923R BLOCK 2 LOT 22
CRESCENT HEIGHTS	1518 3 ST NW	PLAN 4923R BLOCK 2 LOT 26
CRESCENT HEIGHTS	1318 2 ST NW	PLAN 840EJ LOT B
CRESCENT HEIGHTS	1320 2 ST NW	PLAN 840EJ LOT A
CRESCENT HEIGHTS	1005 2 ST NE	THE NORTH HALVES OF LOTS 1 AND 2 AND THE NORTH HALF OF THE EAST 14 FEET OF LOT 3 PLAN 470P BLOCK 20

CRESCENT HEIGHTS	329 12 AV NW	PLAN 3946N BLOCK 12 LOTS 5 AND 6
CRESCENT HEIGHTS	226 12 AV NE	PLAN 470P BLOCK 23 THE WEST HALF OF LOT 5 AND ALL OF LOT 6
		PLAN CALGARY 3946N BLOCK TEN (10) THE SOUTHERLY THIRTY SEVEN AND ONE HALF (37 1/2) FEET THROUGHOUT LOTS FIVE
CRESCENT HEIGHTS	1311 3 ST NW	(5) AND SIX (6)
CRESCENT HEIGHTS	1317 3 ST NW	PLAN 3946N BLOCK 10 THE NORTH 50 FEET OF THE SOUTH 125 FEET OF LOTS 5 AND 6
		PLAN CALGARY 3946N BLOCK TEN (10) THOSE PORTIONS OF LOTS FIVE (5) AND SIX (6) LYING NORTH OF A LINE DRAWN
CRESCENT HEIGHTS	1321 3 ST NW	PARALLEL WITH AND ONE HUNDRED AND TWENTY FIVE (125) FEET PERPENDICULARLY DISTANT NORTH FROM THE SOUTH BOUNDARY OF SAID LOTS FIVE (5) AND SIX (6)
CRESCENT HEIGHTS	1401 3 ST NW	PLAN 3946N BLOCK 1 THE MOST EASTERLY 100 FEET OF LOT 36
CRESCENT TIEIGHTS	1401331111	PLAN 3946N BLOCK 9 THOSE PORTIONS OF LOTS 1 AND 2 WHICH LIE TO THE SOUTH OF A LINE DRAWN PARALLEL WITH AND 4
CRESCENT HEIGHTS	1312 3 ST NW	FEET PERPENDICULAR DISTANT NORTHERLY FROM THE SOUTHERN BOUNDARIES OF THE SAID LOTS
CRESCENT HEIGHTS	1314 3 ST NW	PLAN 3946N BLOCK 9 THE NORTHERLY 40 FEET THROUGHOUT THE SOUTHERLY 80 FEET OF LOTS 1 AND 2
CRESCENT HEIGHTS	1413 3 ST NW	PLAN 3946N BLOCK 1 LOT 42
		PLAN CALGARY 2511W BLOCK B THAT PORTION OF LOT 1 WHICH LIES TO THE WEST OF A LINE DRAWN PARALLEL WITH AND 3.
CRESCENT HEIGHTS	1402 3 ST NW	FEET PERPENDICULARLY DISTANT WEST FROM THE EASTERN BOUNDARY OF SAID LOT
CRESCENT HEIGHTS	206 11 AV NE	PLAN CALCARY 477P PLOCK AND 16
CRESCENT HEIGHTS	208 8 AV NE	PLAN CALGARY 470P BLOCK NINETEEN (19) LOT FIFTEEN (15) AND THE EASTERLY EIGHT FEET FOUR INCHES (8'4") OF LOT SIXTEEN (16)
CRESCENT HEIGHTS	232 8 AV NE	PLAN 470P BLOCK 19 LOTS 3 AND 4
		PLAN 470 P. BLOCK 19 THAT PORTION OF LOT (1) LYING WEST OF THE EASTERLY (34) FEET THEREOF, AND THE WHOLE OF LOT
CRESCENT HEIGHTS	234 8 AV NE	(2)
CRESCENT HEIGHTS	1238 3 ST NW	PLAN 3946N BLOCK 12 LOT 1 AND THE WEST HALF OF LOT 2
CRESCENT HEIGHTS	234 11 AV NE	THE MOST WESTERLY 8 FEET 6 INCHES THROUGHOUT OF LOT 1 AND THE WHOLE OF LOT 2
CDECCENTURE		
CRESCENT HEIGHTS	229 8 AV NE	PLAN 1332N BLOCK 18 THAT PORTION OF LOT 14 LYING EAST OF THE WEST 16 FEET THEREOF AND THE WHOLE OF LOT 15
CRESCENT HEIGHTS	201 8 AV NE	PLAN CALGARY 1332N BLOCK EIGHTEEN (18) LOT ONE (1) AND THE WESTERLY TEN (10) FEET OF LOT TWO (2)
CRESCENT HEIGHTS	229 12 AV NW	PLAN 3946N BLOCK 13 LOT 6
CRESCENT HEIGHTS	233 10 AV NE	PLAN 470P BLOCK 20 LOT 34 AND THAT PORTION OF LOT 35 WHICH LIES TO THE WEST OF THE EASTERLY 2 FEET THEREOF
-		PLAN 4456R BLOCK 33 THAT PORTION OF LOT 10 LYING EAST OF THE WESTERLY 20 FEET THEREOF, THE WHOLE OF LOT 11 AND
CRESCENT HEIGHTS	119 7 AV NW	THAT PORTION OF LOT 12 LYING WEST OF THE EASTERLY 15 FEET OF SAID LOT 12
CRESCENT HEIGHTS	129 7 AV NW	PLAN 4456R BLOCK 33 LOTS 5 AND 6
CRESCENT HEIGHTS	316 8 AV NE	PLAN 470P BLOCK 27 LOT 35
CRESCENT HEIGHTS	326 8 AV NE	PLAN 470P BLOCK 27 LOT 40 AND THE WEST HALF OF LOT 41
CRESCENT HEIGHTS	208 12 AV NW	PLAN 3946N BLOCK 8 LOT 14
CRESCENT HEIGHTS	317 13 AV NW	PLAN 3946 N BLOCK 9 THE EASTERLY 7.62 METRES IN PERPENDICULAR WIDTH THROUGHOUT OF LOT 6
CRESCENT HEIGHTS	1601 3 ST NW	PLAN 3946N BLOCK 1 LOT 56
CRESCENT HEIGHTS	220 12 AV NW	PLAN 3946N BLOCK 8 LOT 20
CRESCENT HEIGHTS	323 8 AV NE	PLAN 1332N BLOCK 11 LOT 44
CRESCENT HEIGHTS	302 10 AV NE	PLAN CALGARY 470P BLOCK TWENTY NINE (29) LOT TWENTY ONE (21) AND THE WEST HALF OF LOT TWENTY TWO (22)
CRESCENT HEIGHTS	1410 3 ST NW	PLAN CALGARY 2511W BLOCK "B" LOT FIVE (5) AND THE SOUTH HALF OF LOT SIX (6)
CRESCENT HEIGHTS	1414 3 ST NW	PLAN 2511W BLOCK "B" THE NORTH HALF OF LOT (6) AND ALL OF LOT (7)
OBCOCKIT LICIOUS		PLAN 2511W BLOCK B LOT 8 AND THAT PORTION OF LOT 9 WHICH LIES TO THE SOUTH OF THE NORTH 12 1/2 FEET OF THE SAID
CRESCENT HEIGHTS	1416 3 ST NW	LOT 9
CRESCENT HEIGHTS	1512 3 ST NW	PLAN 4923R BLOCK 2 LOT 23
CRESCENT HEIGHTS	237 13 AV NE	PLAN 470P IN BLOCK 23 ALL THAT PORTION OF LOT 36 LYING EAST OF THE WEST 8 FEET THEREOF
CRESCENT HEIGHTS	213 12 AV NW	PLAN 3946N BLOCK 13 LOT 14
CRESCENT HEIGHTS	237 11 AV NE	PLAN 470P BLOCK 21 LOT 36
CRESCENT HEIGHTS	307 12 AV NW	PLAN 3946N BLOCK 12 LOT 17
CRESCENT HEIGHTS	331 8 AV NE	PLAN 1332N BLOCK 11 LOTS 47 AND 48
CRESCENT HEIGHTS	1304 4 ST NW	PLAN 3946N BLOCK 10 THE SOUTH HALF OF LOT 12 EXCEPTING THEREOUT THE CORNER CUT ON PLAN 6893JK AS TO SURFACE ONLY
CRESCENT HEIGHTS	1310 4 ST NW	PLAN 3946N BLOCK 10 THE SOUTHERLY 51 FEET THROUGHOUT LOTS 1 AND 2
CRESCENT HEIGHTS	1410 4 ST NW	PLAN 3946N BLOCK 1 LOT 31
CRESCENT HEIGHTS	220 12 AV NE	PLAN 470P BLOCK 23 LOTS 9 AND 10
CRESCENT HEIGHTS	406 12 AV NW	PLAN 3946N BLOCK 10 THE MOST WESTERLY 30 FEET OF LOT 8
MEGGENT HEIGHIS	1400 TE WA MAA	P. S. W. SS-YOR DEOCK TO THE MICST WESTERLY SU FEET OF LOT 8

CRESCENT HEIGHTS	220 14 AV NE	PLAN 791P BLOCK 25 LOTS 9 AND 10
CRESCENT HEIGHTS	314 9 AV NE	PLAN 470P BLOCK 28 LOTS 29 AND 30
CRESCENT HEIGHTS	1402 2 ST NW	PLAN 1315U BLOCK 5 LOTS 6 AND 7
		PLAN CALGARY 1332N BLOCK FOURTEEN (14) LOT ONE (1) AND THE WEST EIGHT AND ONE THIRD (8 1/3) FEET OF LOT TWO (2)
CRESCENT HEIGHTS	201 4 AV NE	PLAN CAGGART 1532N BLOCK POORTEEN (14) EOF ONE (17) AND THE WEST OF THE WESTERLY 8 1/3 FEET THEREOF, AND THAT
CRESCENT HEIGHTS	207 4 AV NE	PORTION OF LOT 3 WHICH LIES WEST OF THE EASTERLY 8 1/3 FEET THEREOF
UNIZ OZIVI II Z OZIVI		PLAN 1332N BLOCK 14 THAT PORTION OF LOT 3 WHICH LIES TO THE EAST OF THE WEST 16 2/3 FEET THEREOF AND THE WHOLE
CRESCENT HEIGHTS	209 4 AV NE	OF LOT 4
CRESCENT HEIGHTS	222 4 AV NE	PLAN 1332N BLOCK 15 LOT 30
	040 4 AVANE	PLAN CALGARY 1332N BLOCK FOURTEEN (14) THE EASTERLY EIGHTEEN (18) FEET NINE (9) INCHES OF LOT NINE (9) AND THE WESTERLY TWELVE (12) FEET SIX (6) INCHES OF LOT TEN (10)
CRESCENT HEIGHTS	219 4 AV NE	PLAN 1332N BLOCK 14 LOT 13
CRESCENT HEIGHTS	225 4 AV NE	LOT 16 PLAN 1332 N BLOCK 14
CRESCENT HEIGHTS	231 4 AV NE	PLAN 3946N BLOCK 9 LOTS 29 AND 30
CRESCENT HEIGHTS	340 12 AV NW	PLAN CALGARY 470P BLOCK TWENTY (20) THE WEST EIGHTEEN (18) FEET OF LOT SEVEN (7) AND THAT PORTION LYING EAST OF
CRESCENT HEIGHTS	224 9 AV NE	THE WEST TWELVE (12) FEET OF LOT EIGHT (8)
S. C.		PLAN 470P BLOCK 20 THAT PORTION OF LOT 4 WHICH LIES TO THE WEST OF THE EASTERLY 20 FEET THEREOF THE WHOLE OF
CRESCENT HEIGHTS	228 9 AV NE	LOT 5 AND THE EASTERLY 1 FOOT OF LOT 6
CRESCENT HEIGHTS	209 9 AV NE	PLAN 470P BLOCK 19 LOT 23
CRESCENT HEIGHTS	324 9 AV NE	PLAN 470P BLOCK 28 LOT 35
CRESCENT HEIGHTS	1416 2A ST NW	PLAN 2511W BLOCK A LOT 8
CRESCENT HEIGHTS	1418 2A ST NW	PLAN 2511W BLOCK A LOT 9
		PLAN 2511W BLOCK A THAT PORTION OF LOT 11 WHICH LIES NORTH OF THE SOUTHERLY 17 FEET OF THE SAID LOT 11, LOT 12 AND THAT PORTION OF LOT 13 WHICH LIES SOUTH OF THE NORTHERLY 16 FEET OF THE SAID LOT 13
CRESCENT HEIGHTS	1426 2A ST NW	AND THAT PORTION OF LOT 13 WHICH LIES 300 TH OF THE WORTHERET 10 THE SAID 20113
CRESCENT HEIGHTS	1438 2A ST NW	PLAN 4923R BLOCK 1 THAT PORTION OF LOT 26, WHICH LIES NORTH OF THE SOUTH 7 FEET THROUGHOUT, AND ALL OF LOT 27
CRESCENT HEIGHTS	227 14 AV NE	PLAN 791P BLOCK 24 LOT 32
CRESCENT HEIGHTS	214 7 AV NE	PLAN 1332N BLOCK 18 LOTS 33 AND 34
CRESCENT HEIGHTS	228 7 AV NE	PLAN 1332N BLOCK 18 LOT 26
CRESCENT HEIGHTS	227 7 AV NE	PLAN 1332N BLOCK 17 THE EAST HALF OF LOT 13 ALL OF LOT 14
CRESCENT HEIGHTS	ZZ/ / AV IVE	PLAN CALGARY 470P BLOCK TWENTY (20) THAT PORTION OF LOT THIRTY (30) WHICH LIES EAST OF THE WESTERLY SEVENTEEN
		AND ONE HALF (17 1/2) FEET THEREOF, THE WHOLE OF LOT THIRTY ONE (31) AND THAT PORTION OF THE WEST HALF OF LOT
CRESCENT HEIGHTS	225 10 AV NE	THIRTY TWO (32) WHICH LIES WEST OF THE EASTERLY SEVEN AND ONE HALF (7 1/2) FEET THEREOF
CRESCENT HEIGHTS	331 9 AV NE	PLAN 470P BLOCK 27 LOT 12
CRESCENT HEIGHTS	209 3 AV NE	PLAN CALGARY 1332N BLOCK THIRTEEN (13) LOT FIVE (5) AND THE WEST HALF OF LOT SIX (6)
CRESCENT HEIGHTS	213 3 AV NE	PLAN 1332N BLOCK 13 THE EAST HALF OF LOT 6 AND ALL OF LOT 7
CRESCENT HEIGHTS	221 3 AV NE	PLAN 1332N BLOCK 13 LOT 11
CRESCENT HEIGHTS	229 3 AV NE	PLAN 1332N BLOCK 13 LOT 15
		PLAN 1332N BLOCK 6 THAT PORTION OF LOT 41 WHICH LIES TO THE EAST OF THE WESTERLY 12.5 FEET THEREOF AND THAT PORTION OF LOT 42 WHICH LIES TO THE WEST OF THE EASTERLY 7.5 FEET OF SAID LOT 42
CRESCENT HEIGHTS	327 3 AV NE	PLAN 1332N BLOCK 14 THE WEST HALF OF LOT 28 AND ALL OF LOT 29
CRESCENT HEIGHTS	224 3 AV NE	PLAN 1332N BLOCK 14 THE WEST HALF OF LOT 28 AND ALL OF LOT 23 PLAN 1332N BLOCK 14 THE WESTERLY 10 FEET OF LOT 22 AND ALL OF LOT 23
CRESCENT HEIGHTS	238 3 AV NE	
CRESCENT HEIGHTS	1418 4 ST NW	PLAN 3946N BLOCK 1 LOT 27
CRESCENT HEIGHTS	330 7 AV NE	PLAN 1332N BLOCK 11 LOT 18 AND THE EASTERLY 12 FEET 6 INCHES OF LOT 19
CRESCENT HEIGHTS	332 7 AV NE	PLAN 1332N BLOCK 11 THE WEST HALF OF LOT 16 AND ALL OF LOT 17
CRESCENT HEIGHTS	307 7 AV NE	PLAN CALGARY 1332N BLOCK TEN (10) LOT THIRTY SIX (36) AND THE WESTERLY FIVE (5) FEET OF LOT THIRTY SEVEN (37)
CRESCENT HEIGHTS	315 7 AV NE	PLAN CALGARY 1332N BLCOK TEN (10) THE EASTERLY FIVE (5) FEET OF LOT THIRTY NINE (39) AND ALL OF LOT FORTY (40)
CRESCENT HEIGHTS	317 7 AV NE	PLAN 1332N BLOCK 10 LOT 41
CRESCENT HEIGHTS	321 13 AV NW	PLAN 3946N BLOCK 9 THE EAST HALF OF LOT 5
CRESCENT HEIGHTS	206 12 AV NE	PLAN 470P BLOCK 23 LOTS 15 AND 16
CRESCENT HEIGHTS	223 12 AV NW	PLAN 3946N BLOCK 13 LOTS 9 AND 10
- V		PLAN 3946N BLOCK 1 THAT PORTION OF LOT 16 WHICH LIES TO THE SOUTH OF THE NORTHERLY 8.33 FEET THROUGHOUT THE SAID LOT 16 AND THAT PORTION OF LOT 17 WHICH LIES TO THE NORTH OF THE SOUTHERLY 8.33 FEET THROUGHOUT THE SAID
CRESCENT HEIGHTS	1520 4 ST NW	LOT 17

CRESCENT HEIGHTS	912 2 ST NE	PLAN CALGARY 470P BLOCK TWENTY SEVEN (27) THOSE PORTIONS OF LOTS TWENTY FOUR (24) TO TWENTY SEVEN (27)
CRESCENT HEIGHTS	313 2 ST NE	INCLUSIVE WHICH LIE TO THE SOUTH OF THE NORTHERLY EIGHTY TWO AND ONE HALF (82 1/2) FEET THROUGHOUT SAID LOTS PLAN 1332N BLOCK 13 THE SOUTH HALVES OF LOTS 18, 19 AND 20
CRESCENT HEIGHTS	1308 4 ST NW	PLAN CALGARY 3946N BLOCK TEN (10) THE NORTH HALF OF LOT TWELVE (12)
CHESCENT HEIGHTS	1300 4 31 111	TOTAL CALGARY 3340N BLOCK TEN (10) THE NORTH HALF OF LOT TWELVE (12)
CRESCENT HEIGHTS	1314 4 ST NW	PLAN 3946N BLOCK 10 THE MOST NORTHERLY 30 FEET OF THE MOST SOUTHERLY 127 FEET THROUGHOUT LOTS 1 AND 2
CRESCENT HEIGHTS	1416 4 ST NW	PLAN 3946N BLOCK 1 LOT 28 AND THE NORTH HALF OF LOT 29
CRESCENT HEIGHTS	226 4 AV NE	PLAN 1332N BLOCK 15 LOT 29
CRESCENT HEIGHTS	227 4 AV NE	PLAN 1332N BLOCK 14 LOT 14
CRESCENT HEIGHTS	1420 4 ST NW	PLAN 3946N BLOCK 1 LOT 26
CRESCENT HEIGHTS	1522 4 ST NW	PLAN 3946N BLOCK 1 LOT 15 AND THE NORTHERLY 8 FEET 4 INCHES OF LOT 16
CRESCENT HEIGHTS	237 15 AV NE	PLAN CALGARY 791P BLOCK TWENTY FIVE (25) THE EAST EIGHT (8) FEET OF LOT THIRTY FOUR (34) THE WHOLE OF LOT THIRTY FIVE (35) AND THAT PORTION OF LOT THIRTY SIX (36) WHICH LIES TO THE WEST OF THE EAST THIRTY SEVEN AND FIVE TENTHS (37.5) FEET OF SAID LOT THIRTY SIX (36)
CRESCENT HEIGHTS	239 15 AV NE	PLAN 791P BLOCK 25 THE EAST 37.5 FEET OF LOT 36
CRESCENT HEIGHTS	1513 3 ST NW	PLAN 3946N BLOCK 1 LOT 52
CRESCENT HEIGHTS	205 13 AV NE	PLAN 470P BLOCK 23 THE EAST HALF OF LOT 20 AND ALL OF LOT 21
CRESCENT HEIGHTS	131 7 AV NE	PLAN 1710649 BLOCK 32 LOT 42
CRESCENT HEIGHTS	236 10 AV NE	PLAN 470P BLOCK 21 LOTS 1 AND 2 EXCEPTING OUT OF LOT 2 THE WESTERLY 15 FEET THEREOF
CRESCENT HEIGHTS	409 12 AV NW	PLAN 3946N BLOCK 11 LOT 4
CRESCENT HEIGHTS	227 12 AV NE	PLAN 470P BLOCK 22 THE EAST HALF OF LOT 31 AND ALL OF LOT 32
CRESCENT HEIGHTS	416 12 AV NW	PLAN 3946N BLOCK 10 THE EAST HALF OF LOT 11
CRESCENT HEIGHTS	328 7 AV NE	PLAN 1332N BLOCK 11 THAT PORTION OF LOT 19 WHICH LIES TO THE WEST OF THE EASTERLY 12 FEET 6 INCHES THEREOF AND ALL OF LOT 20
CRESCENT HEIGHTS	207 12 AV NW	PLAN 3946N BLOCK 13 LOT 17 AND THE WESTERLY 15 FEET OF LOT 18
CRESCENT HEIGHTS	206 14 AV NE	PLAN 791P BLOCK 25 LOT 16
		PLAN 3946N BLOCK 9 THAT PORTION OF LOT 14 LYING WEST OF THE EASTERLY 19 FEET THEREOF, ALL OF LOT 15 AND THE EAST
CRESCENT HEIGHTS	310 12 AV NW	HALF OF LOT 16
CRESCENT HEIGHTS	1313 2 ST NW	PLAN CALGARY 3946N BLOCK NINE (9) THE SOUTHERLY 24 FEET OF THE EASTERLY 10 FEET OF LOT EIGHT (8) AND THE SOUTHERLY 24 FEET OF LOTS NINE (9) AND TEN (10)
CRESCENT HEIGHTS	219 9 AV NW	PLAN 3946N BLOCK 27 LOTS 11 AND 12
CRESCENT HEIGHTS	231 9 AV NW	PLAN 3946N BLOCK 27 LOTS 5 AND 6
CRESCENT HEIGHTS	307 8 AV NE	PLAN 1332N BLOCK 11 LOT 36
CRESCENT HEIGHTS	407 12 AV NW	PLAN 3946N BLOCK 11 LOT 5
CRESCENT HEIGHTS	1410 2 ST NW	PLAN CALGARY 1315U BLOCK FIVE (5) THE MOST SOUTHERLY SIXTEEN (16) FEET EIGHT (8) INCHES OF LOT TWO (2) AND THAT PORTION OF LOT THREE (3) WHICH LIES TO THE NORTH OF THE SOUTHERLY EIGHT (8) FEET FOUR (4) INCHES THEREOF
CRESCENT HEIGHTS	224 11 AV NE	PLAN 470P BLOCK 22 LOTS 6 AND 7
CRESCENT HEIGHTS	304 12 AV NW	PLAN 3946N BLOCK 9 LOTS 11 AND 12
CRESCENT HEIGHTS	236 11 AV NE	PLAN 470P BLOCK (22) THAT PORTION OF LOT (1) WHICH LIES TO THE EAST OF THE WEST (8) FEET (6) INCHES THEREOF
CRESCENT HEIGHTS	1418 2 ST NW	PLAN 2912V BLOCK 4 LOT 6
CRESCENT HEIGHTS	1428 2 ST NW	PLAN 2912V BLOCK 4 LOTS 1 AND 2
CRESCENT HEIGHTS	229 4 AV NE	PLAN 1332 N BLOCK 14 LOT 15
CRESCENT HEIGHTS	212 4 AV NE	PLAN 1332N BLOCK 15 LOT 35
CRESCENT HEIGHTS	234 4 AV NE	PLAN 1332N BLOCK 15 LOTS 23 AND 24
CRESCENT HEIGHTS	404 12 AV NW	PLAN CALGARY 3946N BLOCK TEN (10) THE WESTERLY TEN (10) FEET OF LOT SEVEN (7) AND THAT PORTION OF LOT EIGHT (8) WHICH LIES TO THE EAST OF THE WESTERLY THIRTY (30) FEET OF SAID LOT EIGHT (8)
CRESCENT HEIGHTS	324 12 AV NW	PLAN 3946N BLOCK 9 LOTS 21 AND 22
CRESCENT HEIGHTS	1405 2A ST NW	PLAN 2511W BLOCK B LOT 26
CRESCENT HEIGHTS	1427 2A ST NW	PLAN 2511W BLOCK B LOT 15 AND THE NORTHERLY 5 FEET THROUGHOUT OF LOT 16
CRESCENT HEIGHTS	1417 2 ST NW	PĹAN 2511W BLOCK A LOTS 20 AND 21
CRESCENT HEIGHTS	1419 2 ST NW	PLAN 2511W BLOCK A LOT 19
CRESCENT HEIGHTS	1439 2 ST NW	PLAN 4923R BLOCK 1 LOT 16
CRESCENT HEIGHTS	314 10 AV NE	PLAN 470P BLOCK 29 LOT 26 AND THE WEST HALF OF LOT 27

CRESCENT HEIGHTS	327 7 AV NE	PLAN 1332N BLOCK 10 LOTS 45 AND 46
	222	PLAN CALGARY 1332N BLOCK TEN (10) LOT FORTY SEVEN (47) AND THE WESTERLY EIGHT AND ONE THIRD (8 1/3) FEET OF LOT
CRESCENT HEIGHTS	329 7 AV NE	FORTY EIGHT (48) PLAN 1332N BLOCK 10 THE MOST EASTERLY 16 2/3 FEET OF LOT 52 AND THAT PORTION OF LOT 53 WHICH LIES WEST OF THE
CRESCENT HEIGHTS	343 7 AV NE	MOST EASTERLY 8 1/3 FEET OF SAID LOT 53 AND BEING 16 2/3 FEET FRONTAGE MORE OR LESS
CRESCENT HEIGHTS	210 7 AV NE	PLAN 1332N BLOCK 18 LOT 37
CRESCENT HEIGHTS	230 7 AV NE	PLAN 1332N BLOCK 18 LOT 25
CRESCENT HEIGHTS	233 12 AV NE	PLAN 470P BLOCK 22 LOT 35
CRESCENT HEIGHTS	1216 4 ST NW	PLAN CALGARY 3946N BLCOK ELEVEN (11) THE NORTH HALVES OF THE NORTH HALVES OF LOTS ONE (1) AND TWO (2)
	330 2 AV NE	PLAN CALGARY 1332N BLOCK SIX (6) LOTS ELEVEN (11) TO SIXTEEN (16) INCLUSIVE, AND THE EAST HALF OF LOT THIRTY SEVEN (37) AND ALL OF LOTS THIRTY EIGHT (38) AND THIRTY NINE (39) AND THE WEST SIX AND TWENTY FIVE HUNDREDTHS (6.25) FEET OF LOT FORTY (40)
CRESCENT HEIGHTS CRESCENT HEIGHTS	1314 2 ST NW	PLAN 840EJ LOT C
	118 9 AV NE	PLAN CALGARY 3946N BLOCK TWENTY FOUR (24) LOT FOURTEEN (14) AND THE WEST HALF OF LOT FIFTEEN (15)
CRESCENT HEIGHTS	218 12 AV NW	PLAN CALGARY 3946N BLOCK EIGHT (8) THE WEST HALF OF LOT EIGHTEEN (18) AND ALL OF LOT NINETEEN (19)
CRESCENT HEIGHTS	11002	PLAN 470P BLOCK 21 LOT 26 AND THE WEST HALF OF LOT 27
CRESCENT HEIGHTS	215 11 AV NE	PLAN 4923R BLOCK 1 LOT 15
CRESCENT HEIGHTS CRESCENT HEIGHTS	1601 2 ST NW 209 15 AV NE	PLAN 791P BLOCK 25 THAT PORTION OF LOT 23 WHICH LIES EAST OF THE WESTERLY 8 FEET 4 INCHES THEREOF, AND THAT PORTION OF LOT 24 WHICH LIES WEST OF THE EASTERLY 10 FEET OF SAID LOT 24
CRESCENT HEIGHTS	233 9 AV NE	PLAN CALGARY 470P BLOCK NINETEEN (19) LOT THIRTY FIVE (35) AND THAT PORTION OF LOT THIRTY SIX (36) WHICH LIES TO THE WEST OF THE EASTERLY THIRTY THREE AND ONE HALF (33 1/2) FEET THROUGHOUT THE SAID LOT THIRTY SIX (36)
CRESCENT HEIGHTS	1002 2 ST NE	PLAN 470P BLOCK 28 THE SOUTHERLY 50 FEET THROUGHOUT LOTS 24, 25 AND 26
CRESCENT HEIGHTS	711 2 ST NE	PLAN 1332N BLOCK 17 THE SOUTHERLY 35 FEET THROUGHOUT LOTS 19 AND 20
CRESCENT HEIGHTS	715 2 ST NE	PLAN CALGARY 1332N BLOCK SEVENTEEN (17) THE SOUTH FORTY (40) FEET OF THE NORTH EIGHTY FIVE (85) FEET THROUGHOUT OF LOTS NINETEEN (19) AND TWENTY (20)
CRESCENT HEIGHTS	206 10 AV NE	PLAN 470P BLOCK 21 LOT 16
	317 10 AV NE	PLAN 470P BLOCK 28 LOTS 13 AND 14
CRESCENT HEIGHTS	317 10 AV IVE	PLAN CALGARY 470P BLOCK TWENTY ONE (21) THE WEST FIFTEEN (15) FEET OF LOT TWO (2) THE WHOLE OF LOT THREE (3)
CRESCENT HEIGHTS	232 10 AV NE	AND THE EAST TEN (10) FEET OF LOT FOUR (4)
CRESCENT HEIGHTS	209 9 AV NW	PLAN 3946N BLOCK 27 LOTS 15 AND 16
CRESCENT HEIGHTS	719 2 ST NE	PLAN 1332N BLOCK 17 THE NORTHERLY 45 FEET OF LOTS 19 AND 20
CRESCENT HEIGHTS	414 12 AV NW	PLAN 3946N IN BLOCK 10 THAT PORTION OF LOT 10 WHICH LIES WEST OF A LINE DRAWN PARALLEL WITH AND 16 FEET 8 INCHES PERPENDICULARLY DISTANT WEST OF THE EASTERN BOUNDARY OF SAID LOT
CRESCENT HEIGHTS	320 10 AV NE	PLAN 470P BLOCK 29 LOTS 29 AND 30
CRESCENT HEIGHTS	226 7 AV NE	PLAN 1332N BLOCK 18 LOT 27
CRESCENT HEIGHTS	222 7 AV NE	PLAN 1332N BLOCK 18 LOT 28
CRESCENT HEIGHTS	310 9 AV NE	PLAN 470P BLOCK 28 LOT 28
CRESCENT HEIGHTS	308 9 AV NE	PLAN 470P BLOCK 28 LOT 27
CRESCENT HEIGHTS	316 7 AV NE	PLAN 1332N BLOCK 11 LOT 25
CRESCENT HEIGHTS	314 7 AV NE	PLAN 1332N BLOCK 11 LOT 26
CRESCENT HEIGHTS	301 10 AV NE	PLAN 470P BLOCK 28 LOT 22
CRESCENT HEIGHTS	1422 4 ST NW	PLAN 3946N BLOCK 1 LOT 25
CRESCENT HEIGHTS	1424 4 ST NW	PLAN 3946N BLOCK 1 LOT 24
CRESCENT HEIGHTS	314 12 AV NW	PLAN 3946N BLOCK 9 THE WEST HALF OF LOT 16 AND ALL OF LOT 17
CRESCENT HEIGHTS	1431 2A ST NW	PLAN 4923R BLOCK 2 LOT 20
CRESCENT HEIGHTS	1429 2A ST NW	PLAN 4923R BLOCK 2 LOT 21
CRESCENT HEIGHTS	216 4 AV NE	PLAN 1332N BLOCK 15 LOT 33
CRESCENT HEIGHTS	214 4 AV NE	PLAN 1332N BLOCK 15 LOT 34
CRESCENT HEIGHTS	210 4 AV NE	PLAN 1332N BLOCK 15 LOT 36
CRESCENT HEIGHTS	220 4 AV NE	PLAN 1332N BLOCK 15 LOT 31
CRESCENT HEIGHTS	238 4 AV NE	PLAN 1332N BLOCK 15 LOTS 21 AND 22
CHESCHI HEIGHIS	255 1737 115	PLAN CALGARY 1332N BLOCK FOURTEEN (14) LOT TWENTY ONE (21) AND THAT PORTION OF LOT TWENTY TWO (22) WHICH
CRESCENT HEIGHTS	240 3 AV NE	LIES TO THE EAST OF THE WEST TEN (10) FEET OF SAID LOT TWENTY TWO (22)
CRESCENT HEIGHTS	413 12 AV NW	PLAN 3946N BLOCK 11 LOT 3
CRESCENT HEIGHTS	225 11 AV NE	PLAN 470P BLOCK 21 THE EAST HALF OF LOT 30, ALL OF LOT 31 AND THE WEST HALF OF LOT 32

[
CRESCENT HEIGHTS	330 12 AV NW	PLAN 3946N BLOCK 9 THE WEST HALF OF LOT 24 AND ALL OF LOT 25
CRESCENT HEIGHTS	412 13 AV NW	PLAN 3946N BLOCK 1 THOSE PORTIONS OF LOTS 36 AND 37 WHICH LIE TO THE WEST OF THE EASTERLY 100 FEET THEREOF AN THE WESTERLY 42 FEET THROUGHOUT LOTS 38 AND 39
		PLAN 1332N BLOCK 14 LOT 8 AND THAT PORTION OF LOT 9 WHICH LIES TO THE WEST OF THE EASTERLY 18 FEET 9 INCHES
CRESCENT HEIGHTS	217 4 AV NE	THEREOF
CRESCENT HEIGHTS	209 13 AV NE	PLAN 470P BLOCK 23 LOT 22 AND THE WEST HALF OF LOT 23
CRESCENT HEIGHTS	215 14 AV NE	PLAN 791P BLOCK 24 LOTS 25 AND 26
CRESCENT HEIGHTS	316 10 AV NE	PLAN 470P BLOCK 29 THE EAST HALF OF LOT 27 AND ALL OF LOT 28
CRESCENT HEIGHTS	309 12 AV NW	PLAN 3946N BLOCK 12 LOT 16
CRESCENT HEIGHTS	1407 2A ST NW	PLAN 2511W BLOCK B LOT 25
CRESCENT HEIGHTS	1413 2A ST NW	PLAN CALGARY 2511W BLOCK 'B' LOT TWENTY TWO (22) AND THE NORTH HALF OF LOT TWENTY THREE (23)
CRESCENT HEIGHTS	1434 2A ST NW	PLAN 4923R BLOCK 1 LOT 24
CRESCENT HEIGHTS	1604 2A ST NW	PLAN 4923R BLOCK 1 LOT 29
CRESCENT HEIGHTS	202 14 AV NE	PLAN 791P BLOCK 25 LOTS 17 AND 18
CRESCENT HEIGHTS	306 12 AV NW	PLAN CALGARY 3946N BLOCK NINE (9) LOT THIRTEEN (13) AND THE EASTERLY NINETEEN (19) FEET OF LOT FOURTEEN (14)
CRESCENT HEIGHTS	223 3 AV NE	PLAN 1332N BLOCK 13 LOT 12
CRESCENT HEIGHTS	215 3 AV NE	PLAN 1332N BLOCK 13 LOT 8
CRESCENT HEIGHTS	217 3 AV NE	PLAN 1332N BLOCK 13 LOT 9
CRESCENT HEIGHTS	231 3 AV NE	PLAN 1332N BLOCK 13 LOT 16
CRESCENT HEIGHTS	313 3 AV NE	PLAN 1332N BLOCK 6 LOTS 35, 36 AND THE WEST HALF OF LOT 37
CRESCENT HEIGHTS	331 3 AV NE	PLAN 1332N BLOCK 6 THE EASTERLY 2 FEET 6 INCHES OF LOT 43 AND ALL OF LOT 44
CRECCENT HEIGHTS	220.2 41/105	PLAN 1332N BLOCK 6 THAT PORTION OF LOT 48 LYING EAST OF THE WEST 6 FEET 3 INCHES THEREOF AND THE WEST HALF OF
CRESCENT HEIGHTS	339 3 AV NE	LOT 49
CRESCENT HEIGHTS	202 3 AV NE	PLAN 1332N BLOCK 14 LOTS 39 AND 40
CRESCENT HEIGHTS	222 3 AV NE	PLAN 1332N BLOCK 14 LOTS 30 AND 31
CRESCENT HEIGHTS	208 3 AV NE	PLAN 1332N BLOCK 14 LOT 37
CRESCENT HEIGHTS	206 3 AV NE	PLAN 1332N BLOCK 14 LOT 38
		PLAN CALGARY 470P BLOCK TWENTY (20) THAT PORTION OF LOT SIXTEEN (16) WHICH LIES WESTERLY OF THE EASTERLY EIGHT (8) FEET FOUR (4) INCHES THEREOF AND THAT PORTION OF LOT SEVENTEEN (17) WHICH LIES EASTERLY OF THE WESTERLY
CRESCENT HEIGHTS	206 9 AV NE	EIGHT (8) FEET FOUR (4) INCHES OF SAID LOT SEVENTEEN (17)
CRESCENT HEIGHTS	208 9 AV NE	PLAN 470P BLOCK TWENTY (20) LOT FIFTEEN (15) AND THE EASTERLY EIGHT (8) FEET FOUR (4) INCHES OF LOT SIXTEEN (16)
CRESCENT HEIGHTS	210 9 AV NE	PLAN 470P BLOCK 20 THE WEST HALF OF LOT 13 AND ALL OF LOT 14
		PLAN CALGARY 470P BLOCK TWENTY (20) THE WESTERLY ELEVEN (11) FEET THROUGHOUT LOT THREE (3) AND THE EASTERLY
CRESCENT HEIGHTS	230 9 AV NE	TWENTY (20) FEET THROUGHOUT LOT FOUR (4)
CRESCENT HEIGHTS	309 9 AV NE	PLAN 470P BLOCK 27 LOT 23
CRESCENT HEIGHTS	313 9 AV NE	PLAN 470P BLOCK 27 LOT 21
CRESCENT HEIGHTS	207 9 AV NE	PLAN 470P BLOCK 19 LOTS 21 AND 22
CDESCENT HEIGHTS	204 9 AV/NE	PLAN 470P BLOCK 19 THAT PORTION OF LOT 16 WHICH LIES WEST OF THE EASTERLY 8 FEET 4 INCHES THEREOF, AND THAT
CRESCENT HEIGHTS	204 8 AV NE	PORTION OF LOT 17 WHICH LIES EAST OF THE WESTERLY 8 FEET 4 INCHES OF SAID LOT 17
	220 8 AV NE	PLAN 470P BLOCK 19 LOTS 9 AND 10
CRESCENT HEIGHTS CRESCENT HEIGHTS	211 9 AV NE	PLAN 470P BLOCK 19 LOT 24
	322 9 AV NE	PLAN 470P BLOCK 28 LOT 34
CRESCENT HEIGHTS	215 9 AV NE	PLAN 470P BLOCK 19 LOT 26
CRESCENT HEIGHTS	229 9 AV NE	PLAN 470P BLOCK 19 LOTS 33 AND 34
CRESCENT HEIGHTS	323 9 AV NE	PLAN 470P BLOCK 27 LOTS 16 AND 17
RESCENT HEIGHTS	125 8 AV NW	PLAN CALGARY 4456R BLOCK THIRTY (30) THE EASTERLY EIGHT (8) FEET FOUR (4) INCHES OF LOT SEVEN (7) AND THE WHOLE OF LOT EIGHT (8)
CRESCENT HEIGHTS	212A 7 AV NE	PLAN 1332 N BLOCK 18 LOT 36
RESCENT HEIGHTS	339 8 AV NE	PLAN 1332N BLOCK 11 LOT 52
RESCENT HEIGHTS	236 8 AV NE	PLAN CALGARY 470P BLOCK NINETEEN (19) THE EASTERLY THIRTY FOUR (34) FEET OF LOT ONE (1)
RESCENT HEIGHTS	237 9 AV NW	PLAN 3946N BLOCK 27 LOTS 3 AND 4
CRESCENT HEIGHTS	239 9 AV NW	PLAN 3946N BLOCK 27 LOTS 1 AND 2

ODES OF LIFE CHIEF	202 0 41/ 81/4/	LOT 2
CRESCENT HEIGHTS	203 8 AV NW	PLAN 1332N BLOCK 18 LOTS 29 AND 30
CRESCENT HEIGHTS	220 7 AV NE	PLAN 1332N BLOCK 17 THAT PORTION OF LOT 9 LYING EAST OF THE WEST 13 FEET THEREOF AND ALL OF LOT 10
CRESCENT HEIGHTS	217 7 AV NE	PLAN 1332N BLOCK 10 THE EASTERLY 8 1/3 FEET OF LOT 49 AND ALL LOT 50
CRESCENT HEIGHTS	333 7 AV NE	PLAN 1332N BLOCK 10 THE EASTERLY 8 1/3 FEET OF LOT 53 ALL LOT 54
CRESCENT HEIGHTS	345 7 AV NE	PLAN 1332N BLOCK 18 LOTS 8 AND 9
CRESCENT HEIGHTS	217 8 AV NE	PLAN 1332N BLOCK 18 LOT 10
CRESCENT HEIGHTS	219 8 AV NE	
CRESCENT HEIGHTS	214 8 AV NW	PLAN 3946N BLOCK 27 LOTS 27 AND 28
CRESCENT HEIGHTS	220 8 AV NW	PLAN 3946N BLOCK 27 LOTS 29 AND 30
CRESCENT HEIGHTS	224 8 AV NW	PLAN 3946N BLOCK 27 LOTS 31 AND 32
CRESCENT HEIGHTS	306 7 AV NE	PLAN 1332N BLOCK 11 LOTS 29 AND 30
CRESCENT HEIGHTS	312 7 AV NE	PLAN 1332N BLOCK 11 LOTS 27 AND 28
CRESCENT HEIGHTS	318 7 AV NE	PLAN 1332N BLOCK 11 LOT 24
CRESCENT HEIGHTS	221 8 AV NE	PLAN 1332N BLOCK 18 LOT 11 PLAN 1332N BLOCK 18 LOT 12 AND THAT PORTION OF LOT 13 WHICH LIES TO THE WEST OF THE EASTERLY 17 FEET OF THE SAID
CRESCENT HEIGHTS	225 8 AV NE	LOT 13
CRESCENT HEIGHTS	227 8 AV NE	PLAN 1332N BLOCK 18 THE EAST 17 FEET OF LOT 13 AND THE WEST 16 FEET OF LOT 14
CRESCENT HEIGHTS	231 8 AV NE	PLAN 1332N BLOCK 18 LOT 16
CRESCENT HEIGHTS	336 7 AV NE	PLAN 1332N BLOCK 11 LOT 15 AND THE EAST HALF OF LOT 16
		PLAN 1332N BLOCK 10 THAT PORTION OF LOT 37 LYING EAST OF THE WESTERLY 5 FEET THEREOF AND THE WEST HALF OF LOT
CRESCENT HEIGHTS	311 7 AV NE	38
CRESCENT HEIGHTS	116 7 AV NE	PLAN 4456R BLOCK 31 LOTS 13 AND 14
CRESCENT HEIGHTS	226 8 AV NE	PLAN 470P BLOCK 19 LOTS 5 AND 6
CRESCENT HEIGHTS	320 8 AV NE	PLAN 470P BLOCK 27 LOT 37 AND THE WESTERLY 12 FEET 6 INCHES OF LOT 38
CRESCENT HEIGHTS	334 8 AV NE	PLAN 470P BLOCK 27 LOTS 43 AND 44
CRESCENT HEIGHTS	215 9 AV NW	PLAN 3946N BLOCK 27 LOTS 13 AND 14
CRESCENT HEIGHTS	124 7 AV NW	PLAN 4456R BLOCK 30 LOTS 31 AND 32
CRESCENT HEIGHTS	214 8 AV NE	PLAN 470P BLOCK 19 LOT 12
CRESCENT HEIGHTS	130 9 AV NW	PLAN 3946N BLOCK 23 LOTS 34 AND 35
CRESCENT HEIGHTS	319 8 AV NE	PLAN 1332N BLOCK 11 LOT 42
CRESCENT HEIGHTS	123 7 AV NW	PLAN 4456R BLOCK 33 LOT 9 AND THE WESTERLY 20 FEET OF LOT 10
CRESCENT HEIGHTS	125 7 AV NW	PLAN 4456R BLOCK 33 LOTS 7 AND 8
CRESCENT HEIGHTS	209 12 AV NW	PLAN 3946N BLOCK 13 LOT 16
CRESCENT HEIGHTS	1519 3 ST NW	PLAN 3946N BLOCK 1 LOT 55
CRESCENT HEIGHTS	233 11 AV NE	PLAN 470P BLOCK 21 LOT 34
CRESCENT HEIGHTS	216 9 AV NE	PLAN 1412711 BLOCK 20 LOT 38
CRESCENT HEIGHTS	1509 3 ST NW	PLAN 3946N BLOCK 1 LOT 50
CRESCENT HEIGHTS	216 12 AV NE	PLAN 470P BLOCK 23 LOT 11
CRESCENT HEIGHTS	310 8 AV NE	PLAN 470P BLOCK 27 LOT 32
CRESCENT HEIGHTS	1437 2A ST NW	PLAN 0311175 BLOCK 2 LOT 44
CRESCENT HEIGHTS	205 14 AV NE	PLAN 791P BLOCK 24 LOT 21
CRESCENT HEIGHTS	207 14 AV NE	PLAN 791P BLOCK 24 LOT 22
CRESCENT HEIGHTS	206 13 AV NE	PLAN 791P BLOCK 24 LOT 16
CRESCENT HEIGHTS	1414 2A ST NW	PLAN 0112296 BLOCK A LOT 30
CRESCENT HEIGHTS	1412 2A ST NW	PLAN 0112296 BLOCK A LOT 29
Participation of the second	to constant	PLAN 3946N BLOCK 1 LOT 44
CRESCENT HEIGHTS	1417 3 ST NW	PLAN CALGARY 791P BLOCK TWENTY FIVE (25) LOTS FOUR (4) AND THE EASTERLY SIXTEEN (16) FEET EIGHT (8) INCHES OF LOT
CRESCENT HEIGHTS	230 14 AV NE	FIVE (5)
CRESCENT HEIGHTS	211 7 AV NE	PLAN 1332N BLOCK 17 LOTS 35 AND 6
CRESCENT HEIGHTS	210 8 AV NW	PLAN 3946N BLOCK 27 LOTS 25 AND 26 PLAN CALGARY 1332N BLOCK 6 THE EASTERLY 7 FEET 6 INCHES OF LOT 42 AND THAT PORTION OF LOT 43 WHICH LIES TO THE
CRESCENT HEIGHTS	329 3 AV NE	WEST OF THE EASTERLY 2 FEET 6 INCHES THEREOF PLAN CALGARY 1332N BLOCK SEVENTEEN (17) LOT SEVEN (7) AND THAT PORTION OF LOT EIGHT (8) WHICH LIES TO THE WEST
CRESCENT HEIGHTS	213 7 AV NE	OF THE MOST EASTERLY TWENTY (20) FEET THEREOF

CRESCENT HEIGHTS	1430 4 ST NW	PLAN 3946N BLOCK 1 LOTS 21 AND 22 EXCEPTING OUT OF THE SAID LOT 22 THE SOUTHERLY 4 FEET THEROF
CRESCENT HEIGHTS	214 3 AV NE	PLAN 1332N BLOCK 14 THE WEST HALF OF LOT 33 AND THE WHOLE OF LOT 34
CRESCENT HEIGHTS	321 10 AV NE	PLAN 470P BLOCK 28 LOT 12
CRESCENT HEIGHTS	1402 4 ST NW	PLAN 3946N BLOCK 1 LOTS 34 AND 35
CRESCENT HEIGHTS	216 7 AV NE	PLAN 1332N BLOCK 18 LOTS 31 AND 32
		PLAN CALGARY 470P BLOCK TWENTY (20) THAT PORTION OF LOT TWENTY SEVEN (27) WHICH LIES TO THE EAST OF THE
CRESCENT HEIGHTS	217 10 AV NE	WESTERLY TWO (2) FEET SIX (6) INCHES THROUGHOUT THE SAID LOT TWENTY SEVEN (27) AND THE WESTERLY SEVENTEEN (17) FEET SIX (6) INCHES THROUGHOUT LOT TWENTY EIGHT (28)
CRESCENT HEIGHTS	311 10 AV NE	PLAN 470P BLOCK 28 LOTS 17 AND 18
CRESCENT HEIGHTS	1417 2A ST NW	PLAN 2511W BLOCK B LOTS 20 AND 21
CRESCENT HEIGHTS	1318 3 ST NW	PLAN CALGARY 3946N BLOCK NINE (9) THE NORTHERLY FORTY (40) FEET OF THE SOUTHERLY ONE HUNDRED AND TWENTY (120) FEET OF LOTS ONE (1) AND TWO (2)
CRESCENT HEIGHTS	119 11 AV NW	PLAN 3946N BLOCK 17 THE EAST HALF OF LOT 9 AND ALL OF LOT 10
	1005 1 STANUS	PLAN CALGARY 3946N BLOCK TWENTY THREE (23) THE SOUTHERLY TWENTY EIGHT (28) FEET OF THE NORTHERLY FIFTY SIX
CRESCENT HEIGHTS	1006 1 ST NW	AND FIVE TENTHS (56.5) FEET THROUGHOUT LOTS THIRTY SIX (36) THIRTY SEVEN (37) AND THIRTY EIGHT (38)
CRESCENT HEIGHTS	115 9 AV NW	PLAN CALGARY 3946N BLOCK TWENTY SIX (26) LOT TWELVE (12) AND THE WEST HALF OF LOT THIRTEEN (13)
CRESCENT HEIGHTS	132 10 AV NW	PLAN 3946N BLOCK 17 LOTS 33 AND 34
CRESCENT HEIGHTS	215 13 AV NW	PLAN CALGARY 3946N BLOCK EIGHT (8) THE WEST HALF OF LOT SEVEN (7)
CRESCENT HEIGHTS	1010 1 ST NW	PLAN CALGARY 3946N BLOCK TWENTY THREE (23) THE NORTH TWENTY EIGHT AND FIVE TENTHS (28.5) FEET OF LOTS THIRTY SIX (36) THIRTY SEVEN (37) AND THIRTY EIGHT (38)
CRESCENT HEIGHTS	1419 3 ST NW	PLAN 3946N BLOCK 1 LOT 45
CHESCHI TELEVIS	2423331144	PLAN 3946N BLOCK 9 THOSE PORTIONS OF LOTS 1 AND 2 WHICH LIE TO THE NORTH OF THE SOUTHERLY 120 FEET
CRESCENT HEIGHTS	1320 3 ST NW	THROUGHOUT OF SAID LOTS
CRESCENT HEIGHTS	1409 2A ST NW	PLAN 2511W BLOCK B THE SOUTH HALF OF LOT 23 AND ALL OF LOT 24
CRESCENT HEIGHTS	1420 2A ST NW	PLAN CALGARY 2511W BLOCK "A" LOT TEN (10) AND THE SOUTHERLY SEVENTEEN (17) FEET OF LOT ELEVEN (11)
CRESCENT HEIGHTS	1312 4 ST NW.	PLAN 3946N BLOCK 10 THE NORTHERLY 46 FEET OF THE SOUTHERLY 97 FEET THROUGHOUT OF LOTS 1 AND 2
CRESCENT HEIGHTS	1316 4 ST NW	PLAN CALGARY 3946N BLOCK TEN (10) THOSE PORTIONS OF LOTS ONE (1) AND TWO(2) WHICH LIE NORTH OF THE SOUTH ONE HUNDRED AND TWENTY SEVEN (127) FEET THEREOF
CRESCENT HEIGHTS	1408 4 ST NW	PLAN 3946N BLOCK 1 LOT 32
CRESCENT HEIGHTS	1517 3 ST NW	PLAN 3946N BLOCK 1 LOT 54
CRESCENT HEIGHTS	211 13 AV NE	PLAN CALGARY 470P BLOCK TWENTY THREE (23) THE EAST HALF OF LOT TWENTY THREE (23) AND ALL OF LOT TWENTY FOUR (24)
CRESCENT HEIGHTS	217 13 AV NE	PLAN CALGARY 470P BLOCK TWENTY THREE (23) THE EAST HALF OF LOT TWENTY SIX (26) AND ALL OF LOT TWENTY SEVEN (27)
CRESCENT HEIGHTS	215 15 AV NE	PLAN 7010 BLOCK 25 THAT DORTION OF LOT 25 LYING FAST OF THE MISSTERN 20 SECTION AND THE MISSTERN AND THE MIS
CRESCENT HEIGHTS	212 12 AV NW	PLAN 791P BLOCK 25 THAT PORTION OF LOT 25, LYING EAST OF THE WESTERLY 20, FEET THEREOF AND THE WHOLE OF LOT 26 PLAN 1311723 BLOCK 8 LOT 31
CRESCENT HEIGHTS	214 12 AV NW	PLAN 1311723 BLOCK 8 LOT 32
CRESCENT HEIGHTS	219 14 AV NE	PLAN 791P BLOCK 24 LOT 28
CRESCENT HEIGHTS	210 11 AV NE	PLAN 470P BLCOK 22 THE WEST HALF OF LOT 13 AND ALL OF LOT 14
CRESCENT HEIGHTS	1451 2 ST NE	PLAN 791P BLOCK 24 LOTS 35 AND 36
CRESCENT HEIGHTS	205 10 AV NE	PLAN 470 P BLOCK 20 LOT 21 AND THE WESTERLY 12 FEET 6 INCHES THROUGHOUT LOT 22
CRESCENT HEIGHTS	120 7 AV NE	PLAN 4456R BLOCK 31 LOT 15
CRESCENT HEIGHTS	122 7 AV NE	PLAN 4456R BLOCK 31 LOT 16
CRESCENT HEIGHTS	133 10 AV NE	PLAN 3946N BLOCK 24 LOTS 28 AND 29
CRESCENT HEIGHTS	227 13 AV NE	PLAN CALGARY 470P BLOCK TWENTY THREE (23) LOT THIRTY TWO (32) AND THE WEST HALF OF LOT THIRTY THREE (33)
CRESCENT HEIGHTS	201 13 AV NE	PLAN 470P BLOCK 23 LOT 19 AND THE WEST HALF OF LOT 20
CRESCENT HEIGHTS	233 13 AV NE	PLAN 470P BLOCK 23 LOT 35 AND THE WESTERLY 8 FEET THROUGHOUT LOT 36
CRESCENT HEIGHTS	216 14 AV NE	PLAN 791P BLOCK 25 LOT 11
CRESCENT HEIGHTS	238 14 AV NE	PLAN 791P BLOCK 25 LOT 1
		PLAN 2511W BLOCK A THOSE PORTIONS OF LOTS 1 TO 4 INCLUSIVE AND THAT PORTION OF THE SOUTH HALF OF LOT 5 LYING
CRESCENT HEIGHTS	312 13 AV NW	EAST OF THE WESTERLY 57 FEET THROUGHOUT OF SAID LOTS
		PLAN CALGARY 3946N BLOCK TWENTY THREE (23) THOSE PORTIONS OF LOTS THIRTY SIX (36), THIRTY SEVEN (37) AND THIRTY
CRESCENT HEIGHTS	1004 1 ST NW	EIGHT (38) WHICH LIE TO THE NORTH OF THE SOUTHERLY THIRTY FIVE AND FIVE TENTHS (35.5) FEET AND SOUTH OF THE NORTHERLY FIFTY SIX AND FIVE TENTHS (56.5) FEET OF SAID LOTS
		PLAN CALGARY 1332N BLOCK THIRTEEN (13) THOSE PORTIONS OF THE SOUTH HALVES OF LOTS ONE (1) TO FOUR (4) INCLUSIVE
CRESCENT HEIGHTS	312 1 ST NE	WHICH LIE TO THE SOUTH OF THE NORTH THIRTY (30) INCHES THEREOF

CRESCENT HEIGHTS	912 1 ST NW	PLAN 3946N BLOCK 26 THOSE PORTIONS OF LOTS 1 TO 4 INCLUSIVE WHICH LIE SOUTHERLY OF THE NORTHERLY 81 FEET, 6 INCHES OF THE SAID LOTS
CRESCENT HEIGHTS	217 13 AV NW	PLAN 3946N BLOCK 8 THE MOST EASTERLY 30 FEET OF LOT 6
CRESCENT HEIGHTS	315 12 AV NW	PLAN 3946N BLOCK 12 LOT 13 AND THE WEST HALF OF LOT 14
CRESCENT HEIGHTS	127 11 AV NW	PLAN 3946N BLOCK 17 LOTS 6 AND 7
	6670	PLAN CALGARY 3946N BLOCK TWENTY SEVEN (27) THOSE PORTIONS OF LOTS TWENTY ONE (21) TO TWENTY THREE (23) INCLUSIVE AND THE EASTERLY THIRTEEN (13) FEET OF LOT TWENTY FOUR (24) WHICH LIE SOUTHERLY OF THE NORTHERLY SIXTY EIGHT (68) FEET OF THE SAID LOTS
CRESCENT HEIGHTS	901 1 ST NW	PLAN 3946N BLOCK 23 LOTS 1 AND 2
CRESCENT HEIGHTS	139 10 AV NW.	PLAN 470P BLOCK 21 LOTS 17 AND 18
CRESCENT HEIGHTS	202 10 AV NE 117 10 AV NW	PLAN 3946N BLOCK 23 LOT 11 AND THAT PORTION OF LOT 12 WHICH LIES TO THE WEST OF THE EASTERLY 8 FEET THEREOF
CRESCENT HEIGHTS	215 12 AV NW	PLAN 3946N BLOCK 13 LOT 13
CRESCENT HEIGHTS		PLAN 791P BLOCK 25 LOT 22 AND THE WEST 8 FEET 4 INCHES OF LOT 23
CRESCENT HEIGHTS	207 15 AV NE	PLAN 791P BLOCK 25 THE EAST 10 FEET OF LOT 24 AND THE WEST 20 FEET OF LOT 25
CRESCENT HEIGHTS	211 15 AV NE	PLAN 470P BLOCK 22 LOTS 17 AND 18
CRESCENT HEIGHTS	204 11 AV NE	PLAN 3946N BLOCK 15 LOT 19 AND THE WESTERLY 16 FEET 8 INCHES OF LOT 20
CRESCENT HEIGHTS	128 11 AV NE	PLAN 3946N BLOCK 26 THE NORTHERLY 43 FEET THROUGHOUT LOTS 1 TO 4 INCLUSIVE
CRESCENT HEIGHTS	920 1 ST NW	
CRESCENT HEIGHTS	234 12 AV NW	PLAN 3946N BLOCK 8 LOTS 27 AND 28
CRESCENT HEIGHTS	229 11 AV NE	PLAN CALGARY 470P BLOCK TWENTY ONE (21) THE EAST HALF OF LOT THIRTY TWO (32) AND ALL OF LOT THIRTY THREE (33)
CRESCENT HEIGHTS	122 10 AV NW	PLAN 3946N BLOCK 17 LOTS 29 AND 30
CRESCENT HEIGHTS	325 13 AV NW	PLAN 3946N BLOCK 9 THE EAST HALF OF LOT 4 AND THE WEST HALF OF LOT 5 PLAN CALGARY 2912V BLOCK FOUR (4) THE SOUTH THREE AND EIGHTY ONE HUNDREDTHS (3.81) METRES OF LOT FOUR (4)
CRESCENT HEIGHTS	1420 2 ST NW	AND ALL OF LOT FIVE (5)
CRESCENT HEIGHTS	128 10 AV NW	PLAN 3946N BLOCK 17 LOTS 31 AND 32 PLAN 2511W BLOCK B THAT PORTION OF LOT 16 WHICH LIES SOUTH OF THE NORTH 5 FEET THEREOF, AND THE NORTHERLY
		2/3 OF LOT 17
CRESCENT HEIGHTS	1425 2A ST NW	PLAN 4923R BLOCK 2 LOTS 18 AND 19
CRESCENT HEIGHTS	1435 2A ST NW 1601 2A ST NW	PLAN 4923R BLOCK 2 THAT PORTION OF LOT 14 WHICH LIES SOUTH OF THE NORTH 8 FEET THEREOF AND THE WHOLE OF LOT 15
CRESCENT HEIGHTS		PLAN 2511W BLOCK A THE NORTHERLY 16 FEET THROUGHOUT LOT 13 AND ALL OF LOT 14
CRESCENT HEIGHTS	1428 2A ST NW 115 11 AV NW	PLAN 3946N BLOCK 17 LOT 11 AND THE WESTERLY 9 FEET OF LOT 12
CRESCENT HEIGHTS		PLAN 3946N BLOCK 16 LOT 26
CRESCENT HEIGHTS	139 11 AV NE	PLAN 4923R BLOCK 1 LOT 25 AND THE SOUTHERLY 7 FEET THROUGHOUT LOT 26
CRESCENT HEIGHTS	1436 2A ST NW	PLAN 4923R BLOCK 1 LOT 28
CRESCENT HEIGHTS	1602 2A ST NW	PLAN 791P BLOCK 24 LOT 29
CRESCENT HEIGHTS	221 14 AV NE	PLAN 3946N BLOCK 8 LOT 13
CRESCENT HEIGHTS	206 12 AV NW	PLAN 470P BLOCK 27 LOTS 30 AND 31
CRESCENT HEIGHTS	308 8 AV NE	PLAN 1332N BLOCK 13 LOT 10
CRESCENT HEIGHTS	219 3 AV NE	PLAN 1332N BLOCK 13 LOT 14
CRESCENT HEIGHTS	227 3 AV NE	PLAN 1332N BLOCK 13 LOT 17
CRESCENT HEIGHTS	233 3 AV NE	1.35000.
CRESCENT HEIGHTS	309 3 AV NE	PLAN 1332N BLOCK 6 LOTS 33 AND 34
CRESCENT HEIGHTS	333 3 AV NE	PLAN 1332N BLOCK 6 LOT 45
CRESCENT HEIGHTS	218 3 AV NE	PLAN CALGARY 1332N BLOCK FOURTEEN (14) LOT THIRTY TWO (32) AND THE EAST HALF (E 1/2) OF LOT THIRTY THREE (33)
CRESCENT HEIGHTS	226 3 AV NE	PLAN 1332N BLOCK 14 LOT 27 AND THE EAST HALF OF LOT 28
CRESCENT HEIGHTS	232 3 AV NE	PLAN 1332N BLOCK 14 LOTS 25 AND 26
CRESCENT HEIGHTS	1407 3 ST NW	PLAN 3946N BLOCK 1 THOSE PORTIONS OF LOTS 38 AND 39 WHICH LIE EAST OF THE WESTERLY 42 FEET THEREOF
CRESCENT HEIGHTS	1411 3 ST NW	PLAN 3946N BLOCK 1 LOTS 40 AND 41
CRESCENT HEIGHTS	1503 3 ST NW	PLAN 3946N BLOCK 1 LOT 47
CRESCENT HEIGHTS	1424 3 ST NW	PLAN CALGARY 2511W BLOCK B LOT ELEVEN (11) AND THE SOUTH TWELVE AND ONE HALF (12 1/2) FEET OF LOT TWELVE (12) PLAN 2511W BLOCK B THAT PORTION OF LOT 12 WHICH LIES TO THE NORTH OF THE SOUTHERLY 12 1/2 FEET THROUGHOUT
CRESCENT HEIGHTS	1506 3 ST NW	THE SAID LOT 12 AND ALL OF LOT 13
CRESCENT HEIGHTS	1514 3 ST NW	PLAN 4923R BLOCK 2 LOT 24

NW NW NW NW NE NW I NE NE NE NE NW F NW F NW F NE NE NE F NW F NW	PLAN 3946N BLOCK 17 THE EASTERLY 5 FEET THROUGHOUT LOT 4 AND ALL OF LOT 5 PLAN CALGARY 3946N BLOCK ONE (1) THE SOUTHERLY ONE THIRD (1/3) OF LOT SEVENTEEN (17) AND ALL OF LOT EIGHTEEN (18) PLAN 3946N BLOCK 13 LOT 5 PLAN 3946N BLOCK 1 LOT 20 PLAN 791P BLOCK 24 LOTS 19 AND 20 PLAN 3946N BLOCK 17 LOT 2 PLAN 470P BLOCK 28 THE NORTHERLY 30 FEET OF LOTS 24, 25 AND 26 PLAN 470P BLOCK 22 LOTS 19 AND 20 PLAN 3946N BLOCK 17 THAT PORTION OF LOT 13 LYING TO THE EAST OF THE WESTERLY 18 FEET AND ALL OF LOT 14 PLAN CALGARY 4456R BLOCK THIRTY (30) THE MOST NORTHERLY FORTY THREE (43) FEET THROUGHOUT OF LOTS ONE (1) TO FOUR (4) INCLUSIVE PLAN 3946N BLOCK 15 LOTS 17 AND 18 PLAN 791P BLOCK 25 LOT 33 AND THAT PORTION OF LOT 34 LYING WEST OF THE EAST 8 FEET OF THE SAID LOT 34 PLAN 3946N BLOCK 17 LOTS 37 AND 38 PLAN 3946N BLOCK 17 LOTS 37 AND 38 PLAN 3946N BLOCK 8 LOTS 5 AND 6 EXCEPTING THEREOUT, OUT OF SAID LOT 5 THE WEST 33 1/3 FEET AND OUT OF THE SAID LOT 6 THE EAST 30 FEET PLAN 470P BLOCK 23 LOT 13 PLAN 3946N BLOCK 16 LOT 33 PLAN 470P BLOCK 22 LOTS 21 AND 22 PLAN 470P BLOCK 22 LOTS 21 AND 22 PLAN 470P BLOCK 22 LOTS 21 AND 22 PLAN 470P BLOCK 22 LOTS 2 LOTS 36
NW NW NW NW NW NW NE NE	PLAN 3946N BLOCK 13 LOT 5 PLAN 3946N BLOCK 1 LOT 20 PLAN 791P BLOCK 24 LOTS 19 AND 20 PLAN 3946N BLOCK 27 LOT 2 PLAN 470P BLOCK 28 THE NORTHERLY 30 FEET OF LOTS 24, 25 AND 26 PLAN 470P BLOCK 22 LOTS 19 AND 20 PLAN 3946N BLOCK 17 THAT PORTION OF LOT 13 LYING TO THE EAST OF THE WESTERLY 18 FEET AND ALL OF LOT 14 PLAN CALGARY 4456R BLOCK THIRTY (30) THE MOST NORTHERLY FORTY THREE (43) FEET THROUGHOUT OF LOTS ONE (1) TO FOUR (4) INCLUSIVE PLAN 3946N BLOCK 15 LOTS 17 AND 18 PLAN 791P BLOCK 25 LOT 33 AND THAT PORTION OF LOT 34 LYING WEST OF THE EAST 8 FEET OF THE SAID LOT 34 PLAN 3946N BLOCK 8 THE WESTERLY 33 1/3 FEET OF LOT 5 PLAN 3946N BLOCK 17 LOTS 37 AND 38 PLAN 3946N BLOCK 8 LOTS 5 AND 6 EXCEPTING THEREOUT, OUT OF SAID LOT 5 THE WEST 33 1/3 FEET AND OUT OF THE SAID LOT 6 THE EAST 30 FEET PLAN 470P BLOCK 23 LOT 13 PLAN 3946N BLOCK 16 LOT 33 PLAN 3946N BLOCK 16 LOT 33 PLAN 3946N BLOCK 16 LOT 33
NW I NE I NW I NE I NE I NE I NW I NE I NW I NW I NW I NE I NW I NE I NE	PLAN 3946N BLOCK 1 LOT 20 PLAN 3946N BLOCK 24 LOTS 19 AND 20 PLAN 3946N BLOCK 27 LOT 2 PLAN 470P BLOCK 28 THE NORTHERLY 30 FEET OF LOTS 24, 25 AND 26 PLAN 470P BLOCK 22 LOTS 19 AND 20 PLAN 3946N BLOCK 17 THAT PORTION OF LOT 13 LYING TO THE EAST OF THE WESTERLY 18 FEET AND ALL OF LOT 14 PLAN CALGARY 4456R BLOCK THIRTY (30) THE MOST NORTHERLY FORTY THREE (43) FEET THROUGHOUT OF LOTS ONE (1) TO FOUR (4) INCLUSIVE PLAN 3946N BLOCK 15 LOTS 17 AND 18 PLAN 3946N BLOCK 25 LOT 33 AND THAT PORTION OF LOT 34 LYING WEST OF THE EAST 8 FEET OF THE SAID LOT 34 PLAN 3946N BLOCK 8 THE WESTERLY 33 1/3 FEET OF LOT 5 PLAN 3946N BLOCK 17 LOTS 37 AND 38 PLAN 3946N BLOCK 8 LOTS 5 AND 6 EXCEPTING THEREOUT, OUT OF SAID LOT 5 THE WEST 33 1/3 FEET AND OUT OF THE SAID LOT 6 THE EAST 30 FEET PLAN 470P BLOCK 23 LOT 13 PLAN 3946N BLOCK 16 LOT 33 PLAN 3946N BLOCK 22 LOTS 21 AND 22
NE	PLAN 791P BLOCK 24 LOTS 19 AND 20 PLAN 3946N BLOCK 17 LOT 2 PLAN 470P BLOCK 28 THE NORTHERLY 30 FEET OF LOTS 24, 25 AND 26 PLAN 470P BLOCK 22 LOTS 19 AND 20 PLAN 3946N BLOCK 17 THAT PORTION OF LOT 13 LYING TO THE EAST OF THE WESTERLY 18 FEET AND ALL OF LOT 14 PLAN CALGARY 4456R BLOCK THIRTY (30) THE MOST NORTHERLY FORTY THREE (43) FEET THROUGHOUT OF LOTS ONE (1) TO FOUR (4) INCLUSIVE PLAN 3946N BLOCK 15 LOTS 17 AND 18 PLAN 791P BLOCK 25 LOT 33 AND THAT PORTION OF LOT 34 LYING WEST OF THE EAST 8 FEET OF THE SAID LOT 34 PLAN 3946N BLOCK 8 THE WESTERLY 33 1/3 FEET OF LOT 5 PLAN 3946N BLOCK 17 LOTS 37 AND 38 PLAN 3946N BLOCK 8 LOTS 5 AND 6 EXCEPTING THEREOUT, OUT OF SAID LOT 5 THE WEST 33 1/3 FEET AND OUT OF THE SAID LOT 6 THE EAST 30 FEET PLAN 470P BLOCK 23 LOT 13 PLAN 3946N BLOCK 16 LOT 33 PLAN 3946N BLOCK 22 LOTS 21 AND 22
NW I NE I NE I NE I NE I NE I NE I NW I NW I NW I NW I NE I NW NE NE NE NE NE NE NE	PLAN 3946N BLOCK 17 LOT 2 PLAN 470P BLOCK 28 THE NORTHERLY 30 FEET OF LOTS 24, 25 AND 26 PLAN 470P BLOCK 22 LOTS 19 AND 20 PLAN 3946N BLOCK 17 THAT PORTION OF LOT 13 LYING TO THE EAST OF THE WESTERLY 18 FEET AND ALL OF LOT 14 PLAN CALGARY 4456R BLOCK THIRTY (30) THE MOST NORTHERLY FORTY THREE (43) FEET THROUGHOUT OF LOTS ONE (1) TO FOUR (4) INCLUSIVE PLAN 3946N BLOCK 15 LOTS 17 AND 18 PLAN 791P BLOCK 25 LOT 33 AND THAT PORTION OF LOT 34 LYING WEST OF THE EAST 8 FEET OF THE SAID LOT 34 PLAN 3946N BLOCK 8 THE WESTERLY 33 1/3 FEET OF LOT 5 PLAN 3946N BLOCK 17 LOTS 37 AND 38 PLAN 3946N BLOCK 8 LOTS 5 AND 6 EXCEPTING THEREOUT, OUT OF SAID LOT 5 THE WEST 33 1/3 FEET AND OUT OF THE SAID LOT 6 THE EAST 30 FEET PLAN 470P BLOCK 23 LOT 13 PLAN 3946N BLOCK 16 LOT 33 PLAN 3946N BLOCK 22 LOTS 21 AND 22
NE	PLAN 470P BLOCK 28 THE NORTHERLY 30 FEET OF LOTS 24, 25 AND 26 PLAN 470P BLOCK 22 LOTS 19 AND 20 PLAN 3946N BLOCK 17 THAT PORTION OF LOT 13 LYING TO THE EAST OF THE WESTERLY 18 FEET AND ALL OF LOT 14 PLAN CALGARY 4456R BLOCK THIRTY (30) THE MOST NORTHERLY FORTY THREE (43) FEET THROUGHOUT OF LOTS ONE (1) TO FOUR (4) INCLUSIVE PLAN 3946N BLOCK 15 LOTS 17 AND 18 PLAN 791P BLOCK 25 LOT 33 AND THAT PORTION OF LOT 34 LYING WEST OF THE EAST 8 FEET OF THE SAID LOT 34 PLAN 3946N BLOCK 8 THE WESTERLY 33 1/3 FEET OF LOT 5 PLAN 3946N BLOCK 17 LOTS 37 AND 38 PLAN 3946N BLOCK 8 LOTS 5 AND 6 EXCEPTING THEREOUT, OUT OF SAID LOT 5 THE WEST 33 1/3 FEET AND OUT OF THE SAID LOT 6 THE EAST 30 FEET PLAN 470P BLOCK 23 LOT 13 PLAN 3946N BLOCK 16 LOT 33 PLAN 3946N BLOCK 22 LOTS 21 AND 22
NE F NW F W F NE F NW F NW F NW F NW F NE P NE P NE P NE P NW P	PLAN 470P BLOCK 22 LOTS 19 AND 20 PLAN 3946N BLOCK 17 THAT PORTION OF LOT 13 LYING TO THE EAST OF THE WESTERLY 18 FEET AND ALL OF LOT 14 PLAN CALGARY 4456R BLOCK THIRTY (30) THE MOST NORTHERLY FORTY THREE (43) FEET THROUGHOUT OF LOTS ONE (1) TO FOUR (4) INCLUSIVE PLAN 3946N BLOCK 15 LOTS 17 AND 18 PLAN 791P BLOCK 25 LOT 33 AND THAT PORTION OF LOT 34 LYING WEST OF THE EAST 8 FEET OF THE SAID LOT 34 PLAN 3946N BLOCK 8 THE WESTERLY 33 1/3 FEET OF LOT 5 PLAN 3946N BLOCK 17 LOTS 37 AND 38 PLAN 3946N BLOCK 8 LOTS 5 AND 6 EXCEPTING THEREOUT, OUT OF SAID LOT 5 THE WEST 33 1/3 FEET AND OUT OF THE SAID LOT 6 THE EAST 30 FEET PLAN 470P BLOCK 23 LOT 13 PLAN 3946N BLOCK 16 LOT 33 PLAN 3946N BLOCK 22 LOTS 21 AND 22
NE F NW F W F NE F NW F NW F NW F NW F NE P NE P NE P NE P NW P	PLAN 470P BLOCK 22 LOTS 19 AND 20 PLAN 3946N BLOCK 17 THAT PORTION OF LOT 13 LYING TO THE EAST OF THE WESTERLY 18 FEET AND ALL OF LOT 14 PLAN CALGARY 4456R BLOCK THIRTY (30) THE MOST NORTHERLY FORTY THREE (43) FEET THROUGHOUT OF LOTS ONE (1) TO FOUR (4) INCLUSIVE PLAN 3946N BLOCK 15 LOTS 17 AND 18 PLAN 791P BLOCK 25 LOT 33 AND THAT PORTION OF LOT 34 LYING WEST OF THE EAST 8 FEET OF THE SAID LOT 34 PLAN 3946N BLOCK 8 THE WESTERLY 33 1/3 FEET OF LOT 5 PLAN 3946N BLOCK 17 LOTS 37 AND 38 PLAN 3946N BLOCK 8 LOTS 5 AND 6 EXCEPTING THEREOUT, OUT OF SAID LOT 5 THE WEST 33 1/3 FEET AND OUT OF THE SAID LOT 6 THE EAST 30 FEET PLAN 470P BLOCK 23 LOT 13 PLAN 3946N BLOCK 16 LOT 33 PLAN 3946N BLOCK 22 LOTS 21 AND 22
NE	PLAN CALGARY 4456R BLOCK THIRTY (30) THE MOST NORTHERLY FORTY THREE (43) FEET THROUGHOUT OF LOTS ONE (1) TO FOUR (4) INCLUSIVE PLAN 3946N BLOCK 15 LOTS 17 AND 18 PLAN 791P BLOCK 25 LOT 33 AND THAT PORTION OF LOT 34 LYING WEST OF THE EAST 8 FEET OF THE SAID LOT 34 PLAN 3946N BLOCK 8 THE WESTERLY 33 1/3 FEET OF LOT 5 PLAN 3946N BLOCK 17 LOTS 37 AND 38 PLAN 3946N BLOCK 8 LOTS 5 AND 6 EXCEPTING THEREOUT, OUT OF SAID LOT 5 THE WEST 33 1/3 FEET AND OUT OF THE SAID LOT 6 THE EAST 30 FEET PLAN 470P BLOCK 23 LOT 13 PLAN 3946N BLOCK 16 LOT 33 PLAN 470P BLOCK 22 LOTS 21 AND 22
NE	PLAN CALGARY 4456R BLOCK THIRTY (30) THE MOST NORTHERLY FORTY THREE (43) FEET THROUGHOUT OF LOTS ONE (1) TO FOUR (4) INCLUSIVE PLAN 3946N BLOCK 15 LOTS 17 AND 18 PLAN 791P BLOCK 25 LOT 33 AND THAT PORTION OF LOT 34 LYING WEST OF THE EAST 8 FEET OF THE SAID LOT 34 PLAN 3946N BLOCK 8 THE WESTERLY 33 1/3 FEET OF LOT 5 PLAN 3946N BLOCK 17 LOTS 37 AND 38 PLAN 3946N BLOCK 8 LOTS 5 AND 6 EXCEPTING THEREOUT, OUT OF SAID LOT 5 THE WEST 33 1/3 FEET AND OUT OF THE SAID LOT 6 THE EAST 30 FEET PLAN 470P BLOCK 23 LOT 13 PLAN 3946N BLOCK 16 LOT 33 PLAN 470P BLOCK 22 LOTS 21 AND 22
NE F NE F NW F NW F NW L NE P NE P NE P NE P NE P NW P	PLAN 3946N BLOCK 15 LOTS 17 AND 18 PLAN 791P BLOCK 25 LOT 33 AND THAT PORTION OF LOT 34 LYING WEST OF THE EAST 8 FEET OF THE SAID LOT 34 PLAN 3946N BLOCK 8 THE WESTERLY 33 1/3 FEET OF LOT 5 PLAN 3946N BLOCK 17 LOTS 37 AND 38 PLAN 3946N BLOCK 8 LOTS 5 AND 6 EXCEPTING THEREOUT, OUT OF SAID LOT 5 THE WEST 33 1/3 FEET AND OUT OF THE SAID LOT 6 THE EAST 30 FEET PLAN 470P BLOCK 23 LOT 13 PLAN 3946N BLOCK 16 LOT 33 PLAN 470P BLOCK 22 LOTS 21 AND 22
NE F NW F NW F NW L NE P NE P NE P NE P NE P NE P NW P	PLAN 791P BLOCK 25 LOT 33 AND THAT PORTION OF LOT 34 LYING WEST OF THE EAST 8 FEET OF THE SAID LOT 34 PLAN 3946N BLOCK 8 THE WESTERLY 33 1/3 FEET OF LOT 5 PLAN 3946N BLOCK 17 LOTS 37 AND 38 PLAN 3946N BLOCK 8 LOTS 5 AND 6 EXCEPTING THEREOUT, OUT OF SAID LOT 5 THE WEST 33 1/3 FEET AND OUT OF THE SAID LOT 6 THE EAST 30 FEET PLAN 470P BLOCK 23 LOT 13 PLAN 3946N BLOCK 16 LOT 33 PLAN 470P BLOCK 22 LOTS 21 AND 22
NW F NW F NW L NE P NE P NE P NE P NW P	PLAN 3946N BLOCK 8 THE WESTERLY 33 1/3 FEET OF LOT 5 PLAN 3946N BLOCK 17 LOTS 37 AND 38 PLAN 3946N BLOCK 8 LOTS 5 AND 6 EXCEPTING THEREOUT, OUT OF SAID LOT 5 THE WEST 33 1/3 FEET AND OUT OF THE SAID LOT 6 THE EAST 30 FEET PLAN 470P BLOCK 23 LOT 13 PLAN 3946N BLOCK 16 LOT 33 PLAN 470P BLOCK 22 LOTS 21 AND 22
NW F NW L NE P NE P NE P NE P NE P NE P	PLAN 3946N BLOCK 17 LOTS 37 AND 38 PLAN 3946N BLOCK 8 LOTS 5 AND 6 EXCEPTING THEREOUT, OUT OF SAID LOT 5 THE WEST 33 1/3 FEET AND OUT OF THE SAID LOT 6 THE EAST 30 FEET PLAN 470P BLOCK 23 LOT 13 PLAN 3946N BLOCK 16 LOT 33 PLAN 470P BLOCK 22 LOTS 21 AND 22
NW L NE P NE P NE P NE P NE P	PLAN 3946N BLOCK 8 LOTS 5 AND 6 EXCEPTING THEREOUT, OUT OF SAID LOT 5 THE WEST 33 1/3 FEET AND OUT OF THE SAID LOT 6 THE EAST 30 FEET PLAN 470P BLOCK 23 LOT 13 PLAN 3946N BLOCK 16 LOT 33 PLAN 470P BLOCK 22 LOTS 21 AND 22
NW L NE F NE P NE P NE P NW P	LOT 6 THE EAST 30 FEET PLAN 470P BLOCK 23 LOT 13 PLAN 3946N BLOCK 16 LOT 33 PLAN 470P BLOCK 22 LOTS 21 AND 22
NE P NE P NE P NE P NE P	PLAN 470P BLOCK 23 LOT 13 PLAN 3946N BLOCK 16 LOT 33 PLAN 470P BLOCK 22 LOTS 21 AND 22
NE P NE P NW P	PLAN 3946N BLOCK 16 LOT 33 PLAN 470P BLOCK 22 LOTS 21 AND 22
NE P NE P NW P	PLAN 470P BLOCK 22 LOTS 21 AND 22
NE P	
NW P	PLAN 470P BLOCK 22 LOT 36
NW IP	PLAN 3946N BLOCK 13 LOT 12
	PLAN 3946N BLOCK 1 LOT 33
	PLAN 3946N BLOCK 1 THE SOUTH HALF OF LOT 29 AND ALL OF LOT 30
	PLAN 1332N BLOCK 14 LOT 17
NW P	PLAN 3946N BLOCK 8 THE WEST 12 1/2 FEET OF LOT 25 AND ALL OF LOT 26
NE P	PLAN 3946N BLOCK 16 LOT 34
NE P	PLAN 470P BLOCK 23 LOTS 17 AND 18
NE P	PLAN 3946N BLOCK 16 LOT 35
F	PLAN 4456R BLOCK 30 FIRST: THOSE PORTIONS OF LOTS 1 TO 4 INCLUSIVE WHICH LIE NORTH OF THE SOUTHERLY 38 EET 6 INCHES AND SOUTH OF THE NORTHERLY 43 FEET OF SAID LOTS SECONDLY: THAT PORTION OF THE SOUTH 38 EET 6 INCHES OF SAID LOT 4 WHICH LIES EAST OF THE WESTERLY 13 FEET OF SAID LOT 4
	PLAN 3946N BLOCK 12 LOT 18
	PLAN 3946N BLOCK 16 LOT 27
	PLAN CALGARY 3946N BLOCK SEVENTEEN (17) LOT EIGHT (8) AND THE WEST HALF OF LOT NINE (9)
	PLAN 3946N BLOCK 8 LOT 24 AND THE EAST HALF OF LOT NINE (9)
P	PLAN CALGARY 4456R BLOCK THIRTY (30) THE SOUTH THIRTY EIGHT (38) FEET SIX (6) INCHES OF LOTS ONE (1) TO THREE (3) AND THE SOUTH THIRTY EIGHT (38) FEET SIX (6) INCHES OF THE WEST THIRTEEN (13) FEET OF LOT FOUR (4)
P	LAN 3946N BLOCK 17 THAT PORTION OF LOT 12 LYING TO THE EAST OF THE WESTERLY 9 FEET THEREOF AND THE WESTERLY 8 FEET OF LOT 13
NW P	LAN 3946N BLOCK 17 LOT 1
NE P	LAN 3946N BLOCK 16 LOTS 28 AND 29
E PI	LAN 1332N BLOCK 15 LOTS 39 AND 40
	LAN 1332N BLOCK 15 LOT 32
	LAN CALGARY 1332N BLOCK FOURTEEN (14) LOT FIVE (5) AND THE WEST HALF OF LOT SIX (6)
	LAN 1332N BLOCK 14 THE EAST HALF OF LOT 6 AND THE WHOLE OF LOT 7
	LAN 3946N BLOCK 8 LOTS 22 AND 23
	LAN 3946N BLOCK 16 LOTS 37 AND 38
	LAN 3946N BLOCK 23 THE EAST HALF OF LOT 5 AND ALL OF LOT 6
	LAN 3946N BLOCK 9 LOT 3
	LAN 3946N BLOCK 24 THE WEST HALF OF LOT 39 AND ALL OF LOT 40
	LAN 3946N BLOCK 24 THE WEST HALF OF LOT 39 AND ALL OF LOT 40
	IW

CRESCENT HEIGHTS	119 11 AV NE	PLAN 3946N BLOCK 16 LOT 36
CRESCENT HEIGHTS	210 12 AV NE	PLAN 470P BLOCK 23 LOT 14
		PLAN CALGARY 470P BLOCK NINETEEN (19) THE WESTERLY EIGHT (8) FEET FOUR INCHES (4) OF LOT SEVENTEEN (17) AND ALL
CRESCENT HEIGHTS	202 8 AV NE	OF LOT EIGHTEEN (18) PLAN CALGARY 470P BLOCK TWENTY NINE (29) THE MOST WESTERLY TWELVE AND ONE HALF (12 1/2) FEET OF LOT TWELVE
	THE ALL AND NE	(12) ALL OF LOT THIRTEEN (13) AND THE EAST HALF OF LOT FOURTEEN (14)
CRESCENT HEIGHTS	315 11 AV NE	PLAN CALGARY 1332N BLOCK EIGHTEEN (18) THE SOUTHERLY THIRTY (30) FEET THROUGHOUT LOTS SEVENTEEN (17) TO
CRESCENT HEIGHTS	811 2 ST NE	TWENTY (20) INCLUSIVE
CRESCENT HEIGHTS	225 13 AV NW	
CHESCELLI		THE SOUTHERLY THIRTY SEVEN (37) FEET THROUGHOUT LOTS EIGHTEEN (18) TO TWENTY (20) INCLUSIVE IN BLOCK FOURTEEN
CRESCENT HEIGHTS	411 2 ST NE	(14) ON PLAN CALGARY 1332N
CRESCENT HEIGHTS	415 2 ST NE	PLAN 1332N BLOCK 14 THE NORTH 38 FEET THROUGHOUT OF THE SOUTHERLY 75 FEET OF LOTS 18, 19 AND 20 PLAN CALGARY 1332N BLOCK EIGHTEEN (18) THAT PORTION OF THE NORTHERLY SIXTY (60) FEET OF LOT SEVENTEEN (17)
		WHICH LIES EAST OF THE MOST WESTERLY EIGHT (8) FEET THEREOF, AND THE NORTHERLY SIXTY (60) FEET THROUGHOUT LOTS
	04F 2 CT NE	EIGHTEEN (18) NINETEEN (19) AND TWENTY (20)
CRESCENT HEIGHTS	815 2 ST NE	PLAN 2912V BLOCK 4 LOT 7
CRESCENT HEIGHTS	1414 2 ST NW	PLAN 3946N BLOCK 13 LOT 11
CRESCENT HEIGHTS	219 12 AV NW	PLAN 3946N BLOCK 10 THE NORTHERLY 120 FEET OF LOT 3
CRESCENT HEIGHTS	413 13 AV NW	PLAN 470P BLOCK 27 LOT 13 AND THE EAST HALF OF LOT 14
CRESCENT HEIGHTS	327 9 AV NE	
CRESCENT HEIGHTS	333 9 AV NE	PLAN 470P BLOCK 27 LOT 11
CRESCENT HEIGHTS	115 9 AV NE	PLAN 3946N BLOCK 25 THAT PORTION OF LOT 38 WHICH LIES TO THE WEST OF THE EASTERLY 10 FEET THROUGHOUT THE SAID LOT 38 AND THAT PORTION OF LOT 39 WHICH LIES TO THE EAST OF THE WESTERLY 5 FEET THROUGHOUT THE SAID LOT 39
	129 9 AV NE	PLAN 3946N BLOCK 25 LOTS 30 AND 31
CRESCENT HEIGHTS	123 3 AV NE	PLAN CALGARY 3946N BLOCK FIFTEEN (15) THE EASTERLY SIXTEEN (16) FEET EIGHT (8) INCHES OF LOT TWENTY TWO (22) AND
CRESCENT HEIGHTS	134 11 AV NE	ALL OF LOT TWENTY THREE (23)
CRESCENT HEIGHTS	327 12 AV NW	PLAN 3946N BLOCK 12 LOTS 7 AND 8
CRESCENT HEIGHTS	204 13 AV NE	PLAN 791P BLOCK 24 LOT 17
		PLAN CALGARY 3946N BLOCK FIFTEEN (15) THAT PORTION OF LOT TWENTY (20) WHICH LIES EAST OF THE WESTERLY SIXTEEN
		(16) FEET EIGHT (8) INCHES THEREOF, THE WHOLE OF LOT TWENTY ONE (21) AND THAT PORTION OF LOT TWENTY TWO (22) WHICH LIES TO THE WEST OF THE EASTERLY SIXTEEN (16) FEET EIGHT (8) INCHES THEREOF.
CRESCENT HEIGHTS	130 11 AV NE	PLAN 1332 N BLOCK 11 FIRST: THOSE PORTIONS OF LOTS 33 AND 34 WHICH LIE BETWEEN THE NORTHERLY 40 FEET AND THE
		SOUTHERLY 40 FEET OF SAID LOTS, AND SECONDLY: THE SOUTHERLY 40 FEET OF THE NORTHERLY 80 FEET THROUGHOUT OF
CRESCENT HEIGHTS	816 2 ST NE	LOT 35
CRESCENT HEIGHTS	129 10 AV NE	PLAN 3946N BLOCK 24 LOTS 30 AND 31
CRESCENT HEIGHTS	204 7 AV NE	PLAN 1332N BLOCK 18 LOT 39
CRESCENT HEIGHTS	124 7 AV NE	PLAN 4456R BLOCK 31 LOTS 17 AND 18
CRESCENT HEIGHTS	319 9 AV NE	PLAN 470P BLOCK 27 LOT 18
CRESCENT HEIGHTS	213 9 AV NE	PLAN 470P BLOCK 19 LOT 25
CRESCENT HEIGHTS	217 9 AV NE	PLAN 470P BLOCK 19 LOTS 27 AND 28
CRESCENT HEIGHTS	225 9 AV NE	PLAN 470P BLOCK 19 LOTS 31 AND 32
CRESCENT HEIGHTS	ZZSSAVIIL	
CRESCENT HEIGHTS	216 13 AV NE	PLAN 791P BLOCK 24 THAT PORTION OF LOT 11 WHICH LIES TO THE WEST OF THE EAST 11 FEET THEREOF, AND ALL OF LOT 12
CRESCENT HEIGHTS	332 12 AV NW	PLAN 3946N BLOCK 9 LOT 26
CRESCENT HEIGHTS	118 7 AV NW	PLAN 4456R BLOCK 30 LOTS 27 AND 28
CRESCENT HEIGHTS	130 7 AV NW	PLAN 4456R BLOCK 30 LOTS 33 AND 34
CRESCENT HEIGHTS	134 7 AV NW	PLAN 4456R BLOCK 30 LOTS 35 AND 36
		PLAN 791P BLOCK 25 THAT PORTION OF LOT 5 WHICH LIES WEST OF THE EAST 16' 8" THROUGHOUT THE SAID LOT 5 ALL OF
CRESCENT HEIGHTS	226 14 AV NE	LOT 6 AND THAT PORTION OF LOT 7 WHICH LIES EAST OF THE WEST 17' 4" THROUGHOUT THE SAID LOT 7 PLAN CALGARY 470P BLOCK TWENTY NINE (29) LOT ELEVEN (11) AND THAT PORTION OF LOT TWELVE (12) WHICH LIES TO THE
	6:3	EAST OF THE WESTERLY TWELVE AND ONE HALF (12 1/2) FEET OF SAID LOT TWELVE (12)
CRESCENT HEIGHTS	319 11 AV NE	PLAN CALGARY 3946N BLOCK TWENTY SEVEN (27) THE NORTHERLY THIRTY FOUR (34) FEET THROUGHOUT OF LOTS TWENTY
CRESCENT HEIGHTS	909 1 ST NW	ONE (21) TO TWENTY FOUR (24) INCLUSIVE
CRESCENT HEIGHTS	222 9 AV NE	PLAN 470P BLOCK 20 THE WESTERLY 12 FEET OF LOT 8 AND THE EASTERLY 19 FEET OF LOT 9
CRESCENT HEIGHTS	226 13 AV NE	PLAN CALGARY 791P IN BLOCK TWENTY FOUR (24) LOT SIX (6) AND THE EAST HALF OF LOT SEVEN (7)
Chescui Heidilis	220 20 717 172	PLAN CALGARY 3946N BLOCK TWENTY FIVE (25) THAT PORTION OF LOT TWENTY TWO (22) WHICH LIES TO THE EAST OF THE
CRESCENT HEIGHTS	136 8 AV NE	WESTERLY TWELVE (12) FEET SIX (6) INCHES THEREOF AND THE WHOLE OF LOT TWENTY THREE (23)
CRESCENT HEIGHTS	128 7 AV NE	PLAN 4456R BLOCK 31 LOTS 19 AND 20

CRESCENT HEIGHTS	136 7 AV NE	PLAN 4456R BLOCK 31 LOTS 23 AND 24
CRESCENT HEIGHTS	205 11 AV NE	PLAN 470P BLOCK 21 LOT 21 AND THE WEST HALF OF LOT 22
		PLAN 4456R BLOCK 31 LOT 34 AND THAT PORTION OF LOT 35 WHICH LIES TO THE EAST OF THE WEST 12 FEET 6 INCHES
CRESCENT HEIGHTS	119 8 AV NE	THEREOF
	4	PLAN 470P BLOCK 27 ALL THOSE PARTS OF LOTS 28 AND 29 THAT LIE SOUTH OF THE NORTHERLY 15.24 METRES IN
CRESCENT HEIGHTS	302 8 AV NE	PERPENDICULAR WIDTH OF LOTS 28 AND 29 EXCEPTING OUT OF LOT 28 AS TO SURFACE PORTION FOR ROAD ON PLAN 8510070
CRESCENT HEIGHTS	117 8 AV NE	PLAN 4456R BLOCK 31 THE WEST HALF OF LOT 35 AND ALL OF LOT 36
CRESCENT HEIGHTS	122 8 AV NE	PLAN 3946N BLOCK 25 LOTS 15 AND 16
CRESCENT HEIGHTS	128 8 AV NE	PLAN 3946N IN BLOCK 25 THE EASTERLY 8 FEET 4 INCHES OF LOT 19 AND ALL OF LOT 20
CRESCENT HEIGHTS	130 8 AV NE	PLAN 3946N BLOCK 25 LOT 21 AND THE WEST 12 FEET 6 INCHES OF LOT 22
CRESCENT HEIGHTS	222 10 AV NE	PLAN 470P BLOCK 21 LOTS 6 TO 9 INCLUSIVE
CRESCENT HEIGHTS	236 7 AV NE	PLAN 1332N BLOCK 18 LOTS 23 AND 24
CRESCENT HEIGHTS	240 7 AV NE	PLAN 1332N BLOCK 18 LOTS 21 AND 22
CRESCENT HEIGHTS	201 7 AV NE	PLAN 1332N BLOCK 17 LOTS 1 AND 2
CRESCENT HEIGHTS	135 10 AV NW	PLAN 3946N BLOCK 23 LOT 3
CRESCENT HEIGHTS	322 7 AV NE	PLAN 1332N BLOCK 11 LOT 22
CRESCENT HEIGHTS	324 7 AV NE	PLAN 1332N BLOCK 11 LOT 21
	SET / RV III	PLAN CALGARY 1332N BLOCK ELEVEN (11) LOT TWELVE (12) AND THAT PORTION OF LOT THIRTEEN (13) WHICH LIES EAST OF
CRESCENT HEIGHTS	342 7 AV NE	THE MOST WESTERLY TEN (10) FEET OF SAID LOT THIRTEEN (13)
CRESCENT HEIGHTS	344 7 AV NE	PLAN 1332N BLOCK 11 LOT 11
CDECCENT NEW COMM		PLAN 1332N BLOCK 10 THE EASTERLY HALF OF LOT 38 AND THAT PORTION OF LOT 39 LYING WEST OF THE EASTERLY 5 FEET OF
CRESCENT HEIGHTS	313 7 AV NE	THE SAID LOT 39
CRESCENT HEIGHTS	212B 7 AV NE	PLAN 1332 N BLOCK 18 LOT 35
CRESCENT HEIGHTS	135 7 AV NE	PLAN CALGARY 4456R BLOCK THIRTY TWO (32) LOT TWENTY SEVEN (27) AND THE MOST EASTERLY TWENTY THREE (23) FEET OF LOT TWENTY EIGHT (28)
CRESCENT HEIGHTS	217 14 AV NE	PLAN 791P BLOCK 24 LOT 27
CRESCENT HEIGHTS	221 9 AV NE	PLAN 470P BLOCK 19 LOT 29
CRESCENT HEIGHTS	224 8 AV NE	PLAN 470P BLOCK 19 LOT 7
CRESCENT HEIGHTS	1421 2A ST NW	PLAN 2511W BLOCK B THE SOUTH 1/3 OF LOT 17 AND ALL OF LOTS 18 AND 19
CRESCENT HEIGHTS	123 7 AV NE	PLAN 4456R BLOCK 32 LOT 33
CRESCENT HEIGHTS	305 7 AV NE	PLAN 2011472 BLOCK 10 LOT 56
CRESCENT HEIGHTS	208 4 AV NE	PLAN 1332N BLOCK 15 LOT 37
CRESCENT HEIGHTS	325 8 AV NE	PLAN 1332N BLOCK 11 LOT 45
CRESCENT HEIGHTS	208 10 AV NE	PLAN 2010829 BLOCK 21 LOT 38
CRESCENT HEIGHTS	111 10 AV NW	PLAN 3946N BLOCK 23 THE EASTERLY 27 FEET AND 6 INCHES THROUGHOUT LOT 14
CRESCENT HEIGHTS	221 9 AV NW	PLAN 3946N BLOCK 27 LOTS 9 AND 10
CRESCENT HEIGHTS	225 9 AV NW	PLAN 3946N BLOCK 27 LOTS 7 AND 8
CRESCENT HEIGHTS	139 10 AV NE	PLAN 3946N BLOCK 24 LOTS 26 AND 27
CRESCENT HEIGHTS	212 11 AV NE	PLAN 470P BLOCK TWENTY TWO (22) THE WHOLE OF LOT TWELVE (12) AND THE EAST HALF OF LOT THIRTEEN (13)
CRESCENT HEIGHTS	226 11 AV NE	PLAN 470P BLOCK 22 LOT 5
nroenum		PLAN CALGARY 3946N BLOCK TWENTY THREE (23) THE EASTERLY EIGHT (8) FEET OF LOT TWELVE (12) AND ALL OF LOT
RESCENT HEIGHTS	113 10 AV NW	THIRTEEN (13) AND THE WESTERLY TWO AND ONE HALF (2 1/2) FEET OF LOT FOURTEEN (14)
CRESCENT HEIGHTS	920 2 ST NE	PLAN CALGARY 470P BLOCK TWENTY SEVEN (27) THE NORTHERLY FORTY FIVE (45) FEET THROUGHOUT OF LOTS TWENTY FOUR (24) TO TWENTY SEVEN (27) INCLUSIVE
****		PLAN CALGARY 2511W BLOCK "A" THE MOST WESTERLY FIFTY SEVEN (57) FEET THROUGHOUT OF LOTS ONE (1) TO FOUR (4)
RESCENT HEIGHTS	314 13 AV NW	INCLUSIVE AND THE MOST WESTERLY FIFTY SEVFN (57) FEET OF THE SOUTH HALF OF LOT FIVE (5)
RESCENT HEIGHTS	234 13 AV NE	PLAN 791P BLOCK 24 LOTS 2 AND 3
RESCENT HEIGHTS	236 8 AV NW	PLAN 3946N BLOCK 27 LOTS 37 AND 38
RESCENT HEIGHTS	240 8 AV NW	PLAN 3946N BLOCK 27 LOTS 39 AND 40
RESCENT HEIGHTS	211 8 AV NE	PLAN 1332N BLOCK 18 THAT PORTION OF LOT 6 LYING EAST OF THE WESTERLY 15 FEET THEREOF, AND THE WHOLE OF LOT 7
RESCENT HEIGHTS	915 1 ST NW	PLAN 3946N BLOCK 27 THE NORTH 45 FEET OF THE WEST HALF OF LOT 17 AND THOSE PORTIONS OF LOTS 17 TO 20 INCLUSIVE
TOOLIN HEIGHTS	212 T 21 MAA	WHICH LIE SOUTH OF THE NORTHERLY 45 FEET AND NORTH OF THE SOUTHERLY 38.5 FEET OF THE SAID LOTS PLAN CALGARY 3946N BLOCK SEVENTEEN (17) LOT TWENTY SIX (26) AND THE EASTERLY FIVE (5) FEET OF LOT TWENTY SEVEN
RESCENT HEIGHTS	114 10 AV NW	(27)

CRESCENT HEIGHTS	314 8 AV NE	PLAN 470P BLOCK 27 LOT 34
CRESCENT HEIGHTS	324 8 AV NE	PLAN CALGARY 470P BLOCK TWENTY SEVEN (27) THAT PORTION OF LOT THIRTY EIGHT (38) WHICH LIES TO THE EAST OF THE WESTERLY TWELVE (12) FEET SIX (6) INCHES THROUGHOUT THE SAID LOT THIRTY EIGHT (38) AND ALL OF LOT THIRTY NINE (39)
CRESCENT HEIGHTS	112 10 AV NW	PLAN 3946N BLOCK 17 LOT 25
RESCENT HEIGHTS	318 8 AV NE	PLAN 470P BLOCK 27 LOT 36
NAME OF TAXABLE PARTY.	4	PLAN 470P BLOCK 27 THE EAST HALF OF LOT 41 AND ALL OF LOT 42
RESCENT HEIGHTS	330 8 AV NE	DI AN 1332N BLOCK 11 LOTS 37 AND 38
CRESCENT HEIGHTS	309 8 AV NE	PLAN 1332N BLOCK 11 LOT 49 AND THAT PORTION OF LOT 50 WHICH LIES TO THE WEST OF THE EAST 12 1/2 FEET OF SAID LO
RESCENT HEIGHTS	333 8 AV NE	50
RESCENT HEIGHTS	122 9 AV NE	PLAN 3946N BLOCK 24 THE EAST HALF OF LOT 15 AND THE WHOLE OF LOT 16
RESCENT HEIGHTS	136 9 AV NE	PLAN 3946N BLOCK 24 LOT 23 AND THE WEST HALF OF LOT 24
CRESCENT HEIGHTS	138 9 AV NE	PLAN 3946N BLOCK 24 THE EAST HALF OF LOT 24 AND ALL OF LOT 25
RESCENT HEIGHTS	222 11 AV NE	PLAN 470P BLOCK 22 LOTS 8 AND 9
CRESCENT HEIGHTS	211 11 AV NE	PLAN 470P BLOCK 21 LOTS 24 AND 25 PLAN CALGARY 3946N BLOCK NINE (9) LOT EIGHTEEN (18) AND THE EAST TWELVE AND ONE HALF (12 1/2) FEET OF LOT
CRECCENT HEIGHTS	316 12 AV NW	PLAN CALGARY 3946N BLOCK NINE (9) LOT EIGHTEEN (18) AND THE EAST TWELVE AND ONE THAT (12 1/2/TEET ST 20) NINETEEN (19)
CRESCENT HEIGHTS	311 11 AV NE	PLAN CALGARY 470P BLOCK TWENTY NINE (29) THE WEST HALF OF LOT FOURTEEN (14) AND ALL OF LOT FIFTEEN (15)
CRESCENT HEIGHTS	311 11 AV IVE	PLAN 3946N BLOCK 26 THAT PORTION OF LOT 10 WHICH LIES TO THE EAST OF THE WESTERLY 16 FEET 8 INCHES THEREOF AND
CRESCENT HEIGHTS	117 9 AV NW	THE WHOLE OF LOT 11
CRESCENT HEIGHTS	129 9 AV NW	PLAN CALGARY 3946N BLOCK TWENTY SIX (26) LOT FIVE (5) AND THE WEST HALF OF LOT SIX (6)
CRESCENT HEIGHTS	112 9 AV NW	PŁAN 3946N BLOCK 23 LOTS 25 AND 26
		PLAN CALGARY 1332N BLOCK EIGHTEEN (18) THAT PORTION OF LOT THREE (3) LYING EAST OF THE WESTERLY TWENTY (20)
CRESCENT HEIGHTS	207 8 AV NE	FEET THEREOF, ALL OF LOT FOUR (4), AND THE WESTERLY FIVE (5), FEET OF LOT FIVE (5) PLAN 1332N BLOCK 18 THAT PORTION OF LOT 5 WHICH LIES TO THE EAST OF THE WESTERLY 5 FEET THEREOF AND THE
	222 2 41/415	WESTERLY 15 FEET OF LOT 6
CRESCENT HEIGHTS	209 8 AV NE	PLAN 3946N BLOCK 17 LOTS 35 AND 36
CRESCENT HEIGHTS	134 10 AV NW	PLAN 33-60N BLOCK 27 E015-35 7 MO 50 PLAN CALGARY 3946N BLOCK TWENTY SEVEN (27) THE SOUTHERLY THIRTY EIGHT AND FIVE TENTHS (38.5) FEET THROUGHOU
CRESCENT HEIGHTS	911 1 ST NW	OF LOTS SEVENTEEN (17) TO TWENTY (20) INCLUSIVE
CRESCENT HEIGHTS	221 11 AV NE	PLAN CALGARY 470P BLOCK TWENTY ONE (21) LOT TWENTY NINE (29) AND THE WEST HALF OF LOT THIRTY (30)
CRESCENT HEIGHTS	326 12 AV NW	PLAN 3946N BLOCK 9 LOT 23 AND THE EAST HALF OF LOT 24
CRESCENT HEIGHTS	121 10 AV NE	PLAN 3946N BLOCK 24 LOTS 34 AND 35
CRESCENT HEIGHTS	111 9 AV NE	PLAN 3946N BLOCK 25 THE MOST WESTERLY 5 FEET OF LOT 39 AND ALL OF LOT 40
CRESCENT HEIGHTS	333 12 AV NW	PLAN 3946N BLOCK 12 LOT 4
CRESCENT HEIGHTS	118 10 AV NW	PLAN 3946N BLOCK 17 THAT PORTION OF LOT 27 WHICH LIES TO THE WEST OF THE EAST 5 FEET THEREOF AND ALL OF LOT 28
CRESCENT HEIGHTS	337 8 AV NE	PLAN 1332 N BLOCK 11 THE EASTERLY 12 AND 1/2 FEET OF LOT 50 AND ALL OF LOT 51
	321 8 AV NE	PLAN 1332N BLOCK 11 LOT 43
CRESCENT HEIGHTS	115 8 AV NW	PLAN 4456R BLOCK (30) LOT (12) AND THE WESTERLY (15) FEET OF LOT (13)
CRESCENT HEIGHTS		PLAN CALGARY 4456R BLOCK THIRTY (30) THE NORTH EASTERLY HALF OF LOT TEN (10) AND ALL OF LOT ELEVEN (11)
CRESCENT HEIGHTS	117 8 AV NW	PLAN CALGARY 3946N BLOCK TWENTY SIX (26) THE MOST WESTERLY THIRTEEN (13) FEET THROUGHOUT OF LOT TWENTY
CRESCENT HEIGHTS	116 8 AV NW	SEVEN (27) AND THE MOST EASTERLY TWENTY FEET SIX INCHES (20'6") THROUGHOUT OF LOT TWENTY EIGHT (28)
CRESCENT HEIGHTS	122 8 AV NW	PLAN 3946N BLOCK 26 THE WEST HALF OF LOT 31 AND ALL OF LOT 32
CRESCENT HEIGHTS	138 8 AV NW	PLAN 3946N BLOCK 26 LOTS 37 AND 38
CRESCENT HEIGHTS	230 8 AV NW	PLAN 3946N BLOCK 27 LOTS 35 AND 36
CRESCENT HEIGHTS	201 8 AV NW	PLAN 4338FD LOT 1
CRESCENT HEIGHTS	209 14 AV NE	PLAN 791P BLOCK 24 LOT 23
- Ar 138.000 - V	211 14 AV NE	PLAN 791P BLOCK 24 LOT 24
CRESCENT HEIGHTS	223 9 AV NE	PLAN 470P BLOCK 19 LOT 30
CRESCENT HEIGHTS		PLAN 4923R BLOCK 1 LOT 18
CRESCENT HEIGHTS	1435 2 ST NW	PLAN 4923R BLOCK 1 LOT 19
CRESCENT HEIGHTS	1433 2 ST NW	PLAN 4923R BLOCK 1 LOT 21
CRESCENT HEIGHTS	1429 2 ST NW	PLAN 1332N BLOCK 13 LOT 13
CRESCENT HEIGHTS	225 3 AV NE	PLAN 1332N BLOCK 15 LOT 15 PLAN 1332N BLOCK 6 LOTS 29 AND 30 AND THE WESTERLY 5 FEET OF LOT 31
CRESCENT HEIGHTS	301 3 AV NE	PLAN 1332N BLOCK 6 THAT PORTION OF LOT 31 LYING EAST OF THE WEST 5 FEET THEREOF, AND ALL OF LOT 32
CRESCENT HEIGHTS	305 3 AV NE	PLAN 1552N BLUCK & THAT PURTION OF LOT 51 FINE CAST OF THE WEST 51 FEET THEREOLYMISTERS TO SEE THE PROPERTY OF THE WEST 51 FEET THEREOLYMISTERS TO SEE THE PROPERTY OF THE WEST 51 FEET THEREOLYMISTERS TO SEE THE PROPERTY OF THE WEST 51 FEET THE WE

COPCOENT MEIGHTS	loge a susse	
CRESCENT HEIGHTS	325 3 AV NE	PLAN 1332N BLOCK 6 THE EASTERLY 18 FEET 9 INCHES OF LOT 40 AND THE WESTERLY 12 FEET 6 INCHES OF LOT 41
CRESCENT HEIGHTS	335 3 AV NE	PLAN 1332N BLOCK 6 LOT 46
CRESCENT HEIGHTS	337 3 AV NE	PLAN 1332N BLOCK 6 LOT 47 AND THE WESTERLY 6 FEET 3 INCHES OF LOT 48
CRESCENT HEIGHTS	347 3 AV NE	PLAN 1332N BLOCK 6 LOTS 51 AND 52
CRESCENT HEIGHTS	212 3 AV NE	PLAN 1332N BLOCK 14 LOTS 35 AND 36
CRESCENT HEIGHTS	1412 2 ST NW	PLAN 1315U BLOCK 5 LOT 1 AND THAT PORTION OF LOT 2 WHICH LIES TO THE NORTH OF THE SOUTHERLY 16 FEET 8 INCHES THEREOF
CRESCENT HEIGHTS	1422 2 ST NW	PLAN 2912V BLOCK 4 LOT 3 AND THE NORTHERLY 12.5 FEET THROUGHOUT LOT 4
		PLAN 3946N BLOCK 9 THE NORTHERLY 24 FEET OF THE SOUTHERLY 48 FEET OF THE EASTERLY 10 FEET OF LOT 8 AND THE
CRESCENT HEIGHTS	1315 2 ST NW	NORTHERLY 24 FEET OF THE SOUTHERLY 48 FEET OF LOTS 9 AND 10
CRESCENT HEIGHTS	1319 2 ST NW	PLAN 3946N BLOCK 9 THAT PORTION OF THE EASTERLY 10 FEET OF LOT 8 AND THOSE PORTIONS OF LOTS 9 AND 10 WHICH LIE SOUTH OF A LINE DRAWN PARALLEL WITH AND 60 FEET PERPENDICULARLY DISTANT SOUTH FROM THE NORTH BOUNDARIES OF THE SAID LOTS AND NORTH OF A LINE DRAWN PARALLEL WITH AND 78 FEET PERPENDICULARLY DISTANT NORTH FROM THE SOUTHERN BOUNDARIES OF THE SAID LOTS
CRESCENT HEIGHTS	1423 2 ST NW	PLAN 2511W BLOCK A THE SOUTHERLY 10 FEET OF LOT 16 AND ALL OF LOT 17
CRESCENT HEIGHTS	1427 2 ST NW	DIAM 2511W DIOCK A LOT 15 AND THAT DODTION OF LOT 15 WHITE LITE TO THE PROPERTY OF THE
CRESCENT HEIGHTS	905 1 ST NW	PLAN 2511W BLOCK A LOT 15 AND THAT PORTION OF LOT 16 WHICH LIES TO THE NORTH OF THE SOUTH 10 FEET OF SAID LOT FIRSTLY PLAN 3946N BLOCK 27 THE SOUTHERLY 34 FEET OF THE NORTHERLY 68 FEET OF LOTS 21 TO 24 INCLUSIVE SECONDLY THAT PORTION OF SAID LOT 24 WHICH LIES SOUTHERLY OF THE NORTHERLY 68 FEET AND WESTERLY OF THE EASTERLY 13 FEET THEREOF
CRESCENT HEIGHTS	1406 2 ST NW	PLAN 1315U BLOCK 5 LOT 5
CRESCENT HEIGHTS	1413 2 ST NW	PLAN 2511W BLOCK A LOT 22
CRESCENT HEIGHTS	211 12 AV NW	PLAN 3946N BLOCK 13 LOT 15
CRESCENT HEIGHTS	315 10 AV NE	PLAN 470P BLOCK 28 LOT 15 EXCEPTING THE WESTERLY 0.305 METRES IN PERPENDICULAR WIDTH THROUGHOUT
CRESCENT HEIGHTS	916 1 ST NW	PLAN 3946N BLOCK 26 THE SOUTHERLY 38.5 FEET OF THE NORTHERLY 81.5 FEET OF LOTS 1 TO 4 INCLUSIVE
CRESCENT HEIGHTS	221 4 AV NE	PLAN 1332N BLOCK 14 THE MOST EASTERLY 12 1/2 FEET OF LOT 10 AND THE MOST WESTERLY 18 3/4 FEET OF LOT 11
CRESCENT HEIGHTS	223 4 AV NE	PLAN 1332N BLOCK 14 THAT PORTION OF LOT 11 WHICH LIES TO THE EAST OF THE WEST 18 3/4 FEET OF SAID LOT AND THE WHOLE OF LOT 12
CRESCENT HEIGHTS	1002 1 ST NW 100 6	PLAN CALGARY 3946N BLOCK TWENTY THREE (23) THE SOUTHERLY THIRTY FIVE AND FIVE TENTHS (35.5) FEET THROUGHOUT LOTS THIRTY SIX (36) AND THIRTY SEVEN (37) AND THIRTY EIGHT (38)
CRESCENT HEIGHTS	1508 3 ST NW	PLAN 2511W BLOCK B LOT 14
CRESCENT HEIGHTS	1516 3 ST NW	PLAN 4923R BLOCK 2 LOT 25
CRESCENT HEIGHTS	1520 3 ST NW	PLAN 4923R BLOCK 2 LOT 27 AND THE SOUTH HALF OF LOT 28
CRESCENT HEIGHTS	1602 3 ST NW	PLAN 4923R DLOCK 2 THE NORTH HALF OF LOT 28 AND ALL OF LOT 29
CRESCENT HEIGHTS	214 14 AV NE	PLAN CALGARY 791P BLOCK TWENTY FIVE (25) LOT TWELVE (12) AND THE EAST HALF OF LOT THIRTEEN (13)
CRESCENT HEIGHTS	232 4 AV NE	PLAN 1332N BLOCK 15 LOTS 25 AND 26
CRESCENT HEIGHTS	1439 2A ST NW	PLAN 0311175 BLOCK 2 LOT 43
CRESCENT HEIGHTS	1404 3 ST NW	PLAN 2511W BLOCK B THAT PORTION OF LOT 2 WHICH LIES TO THE WEST OF A LINE DRAWN PARALLEL WITH AND 35 FEET PERPENDICULARLY DISTANT WEST FROM THE EASTERN BOUNDARY OF SAID LOT 2
CRESCENT HEIGHTS	320 9 AV NE	PLAN 470P BLOCK 28 THAT PORTION OF LOT 32 LYING EAST OF THE WEST 12 FEET 6 INCHES THEREOF AND ALL OF LOT 33
CRESCENT HEIGHTS	202 12 AV NW	PLAN 3946N BLOCK 8 LOTS 11 AND 12
CRESCENT HEIGHTS	234 3 AV NE	PLAN 1332N BLOCK 14 LOT 24
CRESCENT HEIGHTS	123 9 AV NE	PLAN 3946N BLOCK 25 THE WESTERLY 5 FEET THROUGHOUT LOT 33 AND ALL OF LOT 34 AND THE EASTERLY 10 FEET THROUGHOUT LOT 35
CRESCENT HEIGHTS	123 9 AV NE 127 9 AV NE	17(5)
CRESCENT HEIGHTS	109 9 AV NW	PLAN 3946 N BLOCK 25 LOT 32 AND THAT PORTION OF LOT 33 LYING EAST OF THE WEST 5 FEET THEREOF
CRESCENT HEIGHTS	119 9 AV NW	PLAN 3946N BLOCK 26 THE EAST HALF OF LOT 13 AND THE WHOLE OF LOT 14
CRESCENT HEIGHTS	121 9 AV NW	PLAN 3946N BLOCK 26 THE EAST 16 FEET, 8 INCHES OF LOT 9 AND THE WEST 16 FEET, 8 INCHES OF LOT 10
CRESCENT HEIGHTS	127 9 AV NW	LOT 8 AND THAT PORTION OF LOT 9 WHICH LIES TO THE WEST OF THE EASTERLY 16 FEET 8 INCHES THEREOF
CRESCENT HEIGHTS	<u> </u>	PLAN CALGARY 3946N BLOCK TWENTY SIX (26) THE EAST HALF OF LOT SIX (6) AND ALL OF LOT SEVEN (7)
	118 9 AV NW	PLAN 3946N BLOCK 23 LOTS 27 AND 28
CRESCENT HEIGHTS	135 9 AV NE	PLAN 3946N BLOCK 25 LOTS 28 AND 29
CRESCENT HEIGHTS	116 9 AV NE	PLAN 3946N BLOCK 24 LOTS 12 AND 13
CRESCENT HEIGHTS	124 9 AV NE	PLAN CALGARY 3946N BLOCK TWENTY FOUR (24) LOT SEVENTEEN (17) AND THE WEST HALF OF LOT EIGHTEEN (18)
CRESCENT HEIGHTS	128 9 AV NE	PLAN 3946N BLOCK 24 THE EAST HALF OF LOT 18 AND ALL OF LOT 19
CRESCENT HEIGHTS	126 9 AV NW	PLAN 3946N BLOCK 23 LOTS 31 AND 32

CRESCENT HEIGHTS	128 9 AV NW	PLAN 3946N BLOCK 23 LOT 33
	130 9 AV NE	PLAN 3946N BLOCK 24 LOT 20 AND THE WEST HALF OF LOT 21
CRESCENT HEIGHTS	132 9 AV NE	PLAN 3946N BLOCK 24 THE EAST HALF OF LOT 21 AND ALL OF LOT 22
CRESCENT HEIGHTS	114 7 AV NW	PLAN 4456R BLOCK 30 LOTS 25 AND 26
CRESCENT HEIGHTS	122 7 AV NW	PLAN 4456R BLOCK 30 LOTS 29 AND 30
CRESCENT HEIGHTS	140 7 AV NW	PLAN 4456R BLOCK 30 LOTS 37 AND 38
CRESCENT HEIGHTS		PLAN CALGARY 4456R BLOCK THIRTY (30) LOT NINE (9) AND THE WEST HALF (W1/2) OF LOT TEN (10)
CRESCENT HEIGHTS	121 8 AV NW	PLAN CALGARY 3946N BLOCK TWENTY SIX (26) LOT TWENTY FIVE (25) AND THAT PORTION OF LOT TWENTY SIX (26) WHICH
CRESCENT HEIGHTS	112 8 AV NW	LIES TO THE EAST OF THE WEST TWENTY ONE AND FIVE TENTHS (21.5) FEET OF THE SAID LOT TWENTY SIX (26)
CRESCENT HEIGHTS	343 8 AV NE	PLAN 1332N BLOCK 11 LOTS 53 AND 54
CRESCENT HEIGHTS	210 8 AV NE	PLAN 470P BLOCK 19 LOTS 13 AND 14
CRESCENT HEIGHTS	112 9 AV NE	PLAN 3946N BLOCK 24 LOT 11
CRESCENT HEIGHTS	202 9 AV NE	PLAN 470P BLOCK 20 THE WESTERLY 8 FEET 4 INCHES OF LOT 17 AND THE WHOLE OF LOT 18
CHESCENT HEIGHT		PLAN 3946N BLOCK 26 THE WESTERLY (21 1/2) FEET OF LOT 26 AND THAT PORTION OF LOT 27 WHICH LIES TO THE EAST OF
CRESCENT HEIGHTS	114 8 AV NW	THE WESTERLY 13 FEET OF SAID LOT 27
CRESCENT HEIGHTS	118 8 AV NW	PLAN CALGARY 3946N BLOCK TWENTY SIX (26) THAT PORTION OF LOT TWENTY EIGHT (28) WHICH LIES TO THE WEST OF THE EASTERLY TWENTY AND FIVE TENTHS (20.5) FEET OF SAID LOT TWENTY EIGHT (28) ALL OF LOT TWENTY NINE (29) AND THAT PORTION OF LOT THIRTY (30) WHICH LIES TO THE EAST OF THE WESTERLY TWENTY ONE (21) FEET OF SAID LOT THIRTY (30) PLAN CALGARY 3946N BLOCK TWENTY SIX (26) THE WESTERLY TWENTY ONE (21) FEET OF LOT THIRTY (30) AND THE EASTERLY
CRESCENT HEIGHTS	120 8 AV NW	HALF OF LOT THIRTY ONE (31)
CRESCENT HEIGHTS	130 8 AV NW	PLAN 3946N BLOCK 26 LOTS 33 AND 34
CRESCENT HEIGHTS	115 8 AV NE	PLAN CALGARY 4456R BLOCK THIRTY ONE (31) LOT THIRTY SEVEN (37) AND THE EASTERLY EIGHT (8) FEET FOUR (4) INCHES OF LOT THIRTY EIGHT (38)
CRESCENT HEIGHTS	207 8 AV NW	PLAN 4338FD LOT 3
CRESCENT HEIGHTS	228 8 AV NW	PLAN 3946N BLOCK 27 LOTS 33 AND 34
		PLAN 4456R BLOCK 31 LOT 31 AND THAT PORTION OF LOT 32 WHICH LIES TO THE EAST OF THE WESTERLY 12 FEET 6 INCHES OF
CRESCENT HEIGHTS	127 8 AV NE	THE SAID LOT 32
CRESCENT HEIGHTS	137 8 AV NE	PLAN 4456R BLOCK 31 LOTS 27 AND 28 PLAN 3946N BLOCK 25 LOT 17 AND THE MOST WESTERLY 8 FEET 4 INCHES OF LOT 18
CRESCENT HEIGHTS	124 8 AV NE	PLAN 3946N BLOCK 25 LOT 17 AND THE MOST WESTERLY 8 FEET 4 INCHES OF LOT 18
CRESCENT HEIGHTS	126 8 AV NE	PLAN CALGARY 3946N BLOCK TWENTY FIVE (25) THAT PORTION OF LOT EIGHTEEN (18) WHICH LIES TO THE EAST OF THE WESTERLY EIGHT (8) FEET FOUR (4) INCHES THROUGHOUT THE SAID LOT EIGHTEEN (18) AND THAT PORTION OF LOT NINETEEN (19) WHICH LIES TO THE WEST OF THE EASTERLY EIGHT (8) FEET FOUR (4) INCHES THROUGHOUT THE SAID LOT NINETEEN (19)
CRESCENT HEIGHTS	138 8 AV NE	PLAN 3946N BLOCK 25 LOTS 24 AND 25
CRESCENT HEIGHTS	121 8 AV NE	PLAN 4456 R BLOCK 31 THE WEST 12 FEET 6 INCHES THROUGHOUT LOT 32 AND ALL OF LOT 33
		PLAN CALGARY 4456R BLOCK THIRTY ONE (31) THE WESTERLY EIGHT (8) FEET FOUR (4) INCHES THROUGHOUT LOT THIRTY
CRESCENT HEIGHTS	109 8 AV NE	NINE (39) AND THE WHOLE OF LOT FORTY (40) PLAN CALGARY 4456R BLOCK THIRTY ONE (31) THAT PORTION OF LOT THIRTY EIGHT (38) WHICH LIES TO THE WEST OF THE
		EAST EIGHT (8) FEET FOUR (4) INCHES THEREOF AND THAT PORTION OF LOT THIRTY NINE (39) WHICH LIES TO THE EAST OF THE
CRESCENT HEIGHTS	111 8 AV NE	WEST EIGHT (8) FEET FOUR (4) INCHES THEREOF
CRESCENT HEIGHTS	132 7 AV NE	PLAN 4456R BLOCK 31 LOTS 21 AND 22
CRESCENT HEIGHTS	205 7 AV NE	PLAN 1332N BLOCK 17 LOTS 3 AND 4
CRESCENT HEIGHTS	215 7 AV NE	PLAN 1332N BLOCK 17 THE EAST 20 FEET OF LOT 8 AND THE WEST 13 FEET OF LOT 9
	219 7 AV NE	PLAN 1332N BLOCK 17 LOT 11 AND THE WEST HALF OF LOT 12
CRESCENT HEIGHTS	223 7 AV NE	PLAN CALGARY 1332 N BLOCK 17 THE EAST HALF OF LOT 12 AND THE WEST HALF OF LOT 13
CRESCENT HEIGHTS		PLAN 1332N BLOCK 17 LOTS 17 AND 18
CRESCENT HEIGHTS	235 7 AV NE	PLAN 1332N BLOCK 11 LOT 23
CRESCENT HEIGHTS	320 7 AV NE	PLAN 1332 N. BLOCK 11 THE MOST WESTERLY 10 FEET OF LOT 13 AND THE WHOLE OF LOT 14
CRESCENT HEIGHTS	338 7 AV NE	PLAN 1332N BLOCK 18 LOT 40
CRESCENT HEIGHTS	202 7 AV NE	PLAN 3946N BLOCK 25 LOTS 11 AND 12
CRESCENT HEIGHTS	112 8 AV NE	PLAN 4456R BLOCK 31 LOTS 11 AND 12
CRESCENT HEIGHTS	112 7 AV NE	PLAN 3946N BLOCK 23 LOT 9
CRESCENT HEIGHTS	121 10 AV NW	
CRESCENT HEIGHTS	119 10 AV NW	PLAN 3946N BLOCK 23 LOT 10
CRESCENT HEIGHTS	133 8 AV NE	PLAN 4456R BLOCK 31 LOT 29
CRESCENT HEIGHTS	131 8 AV NE	PLAN 4456R BLOCK 31 LOT 30

CRESCENT HEIGHTS	235 11 AV NE	PLAN 470P BLOCK 21 LOT 35
CRESCENT HEIGHTS	116 8 AV NE	PLAN 3946N BLOCK 25 LOT 13
CRESCENT HEIGHTS	118 8 AV NE	PLAN 3946N BLOCK 25 LOT 14
CRESCENT HEIGHTS	323 10 AV NE	PLAN 470P BLOCK 28 LOT 11
CRESCENT HEIGHTS	1511 3 ST NW	PLAN 3946N BLOCK 1 LOT 51
CRESCENT HEIGHTS	1012 2 ST NE	PLAN 470P BLOCK 28 LOT 23
CRESCENT HEIGHTS	214 12 AV NE	PLAN 470P BLOCK 23 LOT 12
CRESCENT HEIGHTS	115 7 AV NE	PLAN 4456R BLOCK 32 LOT 37
CRESCENT HEIGHTS	113 7 AV NE	PLAN 4456R BLOCK 32 LOT 38
CRESCENT HEIGHTS	1001 2 ST NE	PLAN 470P BLOCK 20 THE SOUTH HALVES OF LOTS 1 AND 2 AND THE SOUTH HALF OF THE EAST 14 FEET OF LOT 3
CRESCENT HEIGHTS	1006 2 ST NE	PLAN 470P IN BLOCK 28 THOSE PORTIONS OF LOTS 24, 25 AND 26 WHICH LIE TO THE SOUTH OF THE NORTH 30 FEET AND TO THE NORTH OF THE SOUTHERLY 50 FEET OF THE SAID LOTS
		PLAN CALGARY 470P BLOCK TWENTY NINE (29) THOSE PORTIONS OF LOTS SIXTEEN (16) TO TWENTY (20) INCLUSIVE WHICH
CRESCENT HEIGHTS	1112 2 ST NE	LIES TO THE SOUTH OF THE NORTHERLY EIGHTY FIVE (85) FEET THROUGHOUT OF THE SAID LOTS
CRESCENT HEIGHTS	1116 2 ST NE	PLAN CALGARY 470P BLOCK TWENTY NINE (29) THE MOST SOUTHERLY FORTY (40) FEET OF THE MOST NORTHERLY EIGHTY FIV (85) FEET OF LOT SIXTEEN (16) TO TWENTY (20) INCLUSIVE
CRESCENT HEIGHTS	813 2 ST NE	PLAN 1332N BLOCK 18 FIRST: THE SOUTHERLY 30 FEET OF THE NORTHERLY 90 FEET THROUGHOUT OF LOTS 17 TO 20 INCLUSIVE SECONDLY: THE WESTERLY 8 FEET OF THE NORTHERLY 60 FEET OF SAID LOT 17
CRESCENT HEIGHTS	1216 2 ST NW	PLAN 3946N BLOCK 13 LOTS 1 TO 3 INCLUSIVE
CRESCENT HEIGHTS	1401 2 ST NW	PLAN 2511W BLOCK A LOTS 26, 27 AND 28
CRESCENT HEIGHTS	1409 2 ST NW	PLAN 2511W BLOCK A LOTS 24 AND 25
CRESCENT HEIGHTS	134 8 AV NW	PLAN 3946N BLOCK 26 LOT 35
CRESCENT HEIGHTS	136 8 AV NW	PLAN 3946N BLOCK 26 LOT 36
CRESCENT HEIGHTS	326 9 AV NE	PLAN 470P BLOCK 28 LOT 36
CRESCENT HEIGHTS	317 9 AV NE	PLAN 470P BLOCK 27 LOT 19
CRESCENT HEIGHTS	201 9 AV NE	PLAN 470P BLOCK 19 LOTS 19 AND 20
CRESCENT HEIGHTS	235 9 AV NE	PLAN CALGARY 470P BLOCK NINETEEN (19) THE EASTERLY THIRTY THREE AND ONE HALF (33 1/2) FEET OF LOT THIRTY SIX (36)
CRESCENT HEIGHTS	311 9 AV NE	PLAN 470P BLOCK 27 LOT 22
CRESCENT HEIGHTS	325 9 AV NE	PLAN 470P BLOCK 27 THE WEST HALF OF LOT 14 AND THE WHOLE OF LOT 15
CRESCENT HEIGHTS	312 8 AV NE	PLAN 470P BLOCK 27 LOT 33
CRESCENT HEIGHTS	315 8 AV NE	PLAN 1332N BLOCK 11 LOTS 39 AND 40
CRESCENT HEIGHTS	317 8 AV NE	PLAN 1332N BLOCK 11 LOT 41
CRESCENT HEIGHTS	226 9 AV NE	PLAN 470P BLOCK 20 LOT 6 (EXCEPTING THE EASTERLY 1 FOOT THEREOF) AND THE EASTERLY 7 FEET OF LOT 7
CRESCENT HEIGHTS	316 9 AV NE	PLAN 470P BLOCK 28 LOT 31 AND THE WEST 12 FEET 6 INCHES OF LOT 32
CRESCENT HEIGHTS	319 7 AV NE	PLAN 1332N BLOCK 10 LOT 42 AND THE WEST HALF OF LOT 43
		The state of the s
CRESCENT HEIGHTS	321 7 AV NE	PLAN CALGARY 1332N BLOCK TEN (10) THE EAST HALF OF LOT FORTY THREE (43) AND THE WHOLE OF LOT FORTY FOUR (44) PLAN 1332N BLOCK 10 LOT 51 AND THAT PORTION OF LOT 52 WHICH LIES TO THE WEST OF THE EAST 16 2/3 FEET OF THE SAID
CRESCENT HEIGHTS	337 7 AV NE	LOТ
CRESCENT HEIGHTS	111 7 AV NE	PLAN 4456R BLOCK 32 LOTS 39 AND 40
CRESCENT HEIGHTS	119 7 AV NE	PLAN 4456R BLOCK 32 LOTS 35 AND 36
		PLAN CALGARY 1332N BLOCK EIGHTEEN (18) THAT PORTION OF LOT TWO (2) WHICH LIES TO THE EAST OF THE WESTERLY TEN
CRESCENT HEIGHTS	205 8 AV NE	(10) FEET THEREOF AND THE WESTERLY TWENTY (20) FEET OF LOT THREE (3)
CRESCENT HEIGHTS	115 7 AV NW	PLAN 4456R BLOCK 33 THE EAST 15 FEET OF LOT 12 AND ALL OF LOT 13
CRESCENT HEIGHTS	125 10 AV NW	PLAN 3946N BLOCK 23 LOT 7
CRESCENT HEIGHTS	123 10 AV NW	PLAN 3946N BLOCK 23 LOT 8
CRESCENT HEIGHTS	121 9 AV NE	PLAN 3946N BLOCK 25 THAT PORTION OF LOT 35 WHICH LIES TO THE WEST OF THE EASTERLY 10 FEET THEREOF AND THE WHOLE OF LOTS 36 AND 37 AND THE EAST 10 FEET OF LOT 38
CRESCENT HEIGHTS	119 10 AV NE	PLAN 3946N BLOCK 24 LOT 36
CRESCENT HEIGHTS	117 10 AV NE	PLAN 3946N BLOCK 24 LOT 37
CRESCENT HEIGHTS	214 9 AV NE	PLAN 1412711 BLOCK 20 LOT 39
CRESCENT HEIGHTS	218 9 AV NE	PLAN 1412711 BLOCK 20 LOT 37
CRESCENT HEIGHTS	1430 2A ST NW	PLAN 4923R BLOCK 1 LOT 22

CRESCENT HEIGHTS	137 9 AV NE	PLAN 3946N BLOCK 25 LOT 27
CRESCENT HEIGHTS	129 10 AV NW	PLAN 1512686 BLOCK 23 LOT 39
CRESCENT HEIGHTS		PLAN 2511W BLOCK A LOT 23
CRESCENT HEIGHTS	1411 2 ST NW	PLAN 470P BLOCK 23 LOT 7
CRESCENT HEIGHTS	224 12 AV NE	PLAN 1710649 BLOCK 32 LOT 41
CRESCENT HEIGHTS	133 7 AV NE	PLAN 791P BLOCK 24 LOT 15
CRESCENT HEIGHTS	208 13 AV NE	PLAN 3946N BLOCK 9 THE WEST HALF OF LOT 4
CRESCENT HEIGHTS	327 13 AV NW	PLAN 4923R BLOCK 1 LOT 20
CRESCENT HEIGHTS	1431 2 ST NW	PLAN 470P BLOCK 19 LOT 8
CRESCENT HEIGHTS	222 8 AV NE	PLAN 4456R BLOCK 32 LOT 32
CRESCENT HEIGHTS	127 7 AV NE	PLAN 4456K BLOCK 32 LOT 32
CRESCENT HEIGHTS	129 7 AV NE	PLAN 3946N BLOCK 24 LOTS 38 AND THE EAST HALF OF LOT 39
CRESCENT HEIGHTS	115 10 AV NE	PLAN 3946N BLOCK 23 LOT 30
CRESCENT HEIGHTS	122 9 AV NW	
CRESCENT HEIGHTS	120 9 AV NW	PLAN 3946N BLOCK 23 LOT 29
CRESCENT HEIGHTS	1209 1 ST NE	CONDOMINUM PLAN 1711928 UNIT 4
CRESCENT HEIGHTS	1205 1 ST NE	CONDOMINIUM PLAN 1711928 UNIT 3
CRESCENT HEIGHTS	1201 1 ST NE	CONDOMINIUM PLAN 1711928 UNIT 2
CRESCENT HEIGHTS	138 11 AV NE	CONDOMINIUM PLAN 1711928 UNIT 1
CRESCENT HEIGHTS	714 2 ST NE	CONDOMINIUM PLAN 2111185 UNIT 4
CRESCENT HEIGHTS	716 2 ST NE	CONDOMINIUM PLAN 2111185 UNIT 3
CRESCENT HEIGHTS	718 2 ST NE	CONDOMINIUM PLAN 2111185 UNIT 2
CRESCENT HEIGHTS	301 7 AV NE	CONDOMINIUM PLAN 2111185 UNIT 1
CRESCENT HEIGHTS	#2 810 2 ST NE	CONDOMINIUM PLAN 0413946 UNIT 2
CRESCENT HEIGHTS	#1 810 2 ST NE	CONDOMINIUM PLAN 0413946 UNIT 1
CRESCENT HEIGHTS	#6 127 11 AV NE	CONDOMINIUM PLAN 8210413 UNIT 6
CRESCENT HEIGHTS	#2 111 11 AV NE	CONDOMINIUM PLAN 1014422 UNIT 2
CRESCENT HEIGHTS	#4 133 11 AV NW	CONDOMINIUM PLAN 8010490 UNIT 4
CRESCENT HEIGHTS	#102 233 7 AV NE	CONDOMINIUM PLAN 0811001 UNIT 2
CRESCENT HEIGHTS	#4 810 2 ST NE	CONDOMINIUM PLAN 0413946 UNIT 4
CRESCENT HEIGHTS	#8 810 2 ST NE	CONDOMINIUM PLAN 0413946 UNIT 8
CRESCENT HEIGHTS	#205 233 7 AV NE	CONDOMINIUM PLAN 0811001 UNIT 5
CRESCENT HEIGHTS	#2 125 10 AV NE	CONDOMINIUM PLAN 9312513 UNIT 2
CRESCENT HEIGHTS	#7 810 2 ST NE	CONDOMINIUM PLAN 0413946 UNIT 7
CRESCENT HEIGHTS	#3 127 11 AV NE	CONDOMINIUM PLAN 8210413 UNIT 3
CRESCENT HEIGHTS	#2 127 11 AV NE	CONDOMINIUM PLAN 8210413 UNIT 2
CRESCENT HEIGHTS	#2 133 11 AV NW	CONDOMINIUM PLAN 8010490 UNIT 2
CRESCENT HEIGHTS	#1 125 10 AV NE	CONDOMINIUM PLAN 9312513 UNIT 1
CRESCENT HEIGHTS	#5 810 2 ST NE	CONDOMINIUM PLAN 0413946 UNIT 5
CRESCENT HEIGHTS	#1 127 11 AV NE	CONDOMINIUM PLAN 8210413 UNIT 1
CRESCENT HEIGHTS	#4 127 11 AV NE	CONDOMINIUM PLAN 8210413 UNIT 4
CRESCENT HEIGHTS	#1 133 11 AV NW	CONDOMINIUM PLAN 8010490 UNIT 1
CRESCENT HEIGHTS	#4 125 10 AV NE	CONDOMINIUM PLAN 9312513 UNIT 4
CRESCENT HEIGHTS	#3 125 10 AV NE	CONDOMINIUM PLAN 9312513 UNIT 3
CRESCENT HEIGHTS	#5 127 11 AV NE	CONDOMINIUM PLAN 8210413 UNIT 5
CRESCENT HEIGHTS	#3 133 11 AV NW	CONDOMINIUM PLAN 8010490 UNIT 3
CRESCENT HEIGHTS	#3 810 2 ST NE	CONDOMINIUM PLAN 0413946 UNIT 3
CRESCENT HEIGHTS	#6 810 2 ST NE	CONDOMINIUM PLAN 0413946 UNIT 6
Mount Pleasant	527 18 AV NW	PLAN 29340 BLOCK 10 LOTS 27 AND 28
Mount Pleasant	529 18 AV NW	PLAN 29340 BLOCK 10 LOTS 25 AND 26
Mount Pleasant	612 18 AV NW	PLAN 29340 BLOCK 12 LOT 6
Mount Pleasant	618 18 AV NW	PLAN CALGARY 2934O BLOCK TWELVE (12) LOT NINE (9) AND THE EAST HALF OF LOT TEN (10)
	622 18 AV NW	PLAN 2934O BLOCK 12 THE WEST HALF OF LOT 10 AND THE WHOLE OF LOT 11
Mount Pleasant	022 TO WA 1444	Line

Mount Pleasant	636 18 AV NW	PLAN 29340 BLOCK 12 LOT 18
Mount Pleasant	615 18 AV NW	PLAN 29340 BLOCK 9 LOT 33 AND THE WEST HALF OF LOT 34
		PLAN 29340 BLOCK 12 LOTS 12, 13 AND THE EASTERLY 1.52 METRES OF LOT 14 EXCEPTING OUT OF LOT 12 THE EASTERLY 7.0
Mount Pleasant	626 18 AV NW	METRES IN PERPENDICULAR WIDTH THROUGHOUT SAID LOT 12
Mount Pleasant	623 18 AV NW	PLAN 2934O BLOCK 9 THE EAST HALF OF LOT 28 AND ALL OF LOT 29
Mount Pleasant	507 18 AV NW	PLAN 29340 BLOCK 10 LOT 37
Mount Pleasant	511 18 AV NW	PLAN 2934O BLOCK 10 LOT 35
Mount Pleasant	528 18 AV NW	PLAN 2934O BLOCK 11 LOT 14
		PLAN 29340 BLOCK 11 THE WEST 16 FEET, 8 INCHES OF LOT 16 AND THAT PORTION OF LOT 17 LYING EAST OF THE WESTERLY
Mount Pleasant	534 18 AV NW	FEET, 4 INCHES THROUGHOUT
		PLAN CALGARY 21290 BLOCK SEVEN (7) THE SOUTHERLY SIXTY (60) FEET OF LOT THIRTY FIVE (35) THE NORTHERLY THIRTY (30) FEET OF THE SOUTHERLY SIXTY (60) FEET OF LOT THIRTY SIX (36) AND THE SOUTHERLY THIRTY (30) FEET OF THE NORTHERLY
		NINETY FIVE (95) FEET THROUGHOUT OF LOTS THIRTY SEVEN (37) TO FORTY (40) INCLUSIVE EXCEPTING THEREOUT: THE
Mount Pleasant	1813 2 ST NW	EASTERLY TEN (10) FEET OF THE SOUTHERLY THIRTY (30) FEET THEREOF
		PLAN CALGARY 21290 BLOCK SEVEN (7) THOSE PORTIONS OF LOTS THIRTY FIVE (35) TO FORTY (40) INCLUSIVE WHICH LIE
Mount Pleasant	1815 2 ST NW	BETWEEN THE NORTH THIRTY FIVE (35) FEET THROUGHOUT AND THE SOUTH SIXTY (60) FEET THROUGHOUT
		PLAN 21290 BLOCK 7 FIRST: THE EAST 10 FEET OF THE SOUTH 30 FEET OF LOT 35 AND THE SOUTH 30 FEET OF LOT 36 AND SECONDLY: THOSE PORTIONS OF LOTS 37 TO 40 INCLUSIVE WHICH LIE TO THE SOUTH OF THE NORTH 95 FEET OF THE SAID
Mount Pleasant	1811 2 ST NW	LOTS 37 TO 40 INCLUSIVE
Mount Pleasant	453 20 AV NW	PLAN 21290 BLOCK 16 LOT 41
Mount Pleasant	455 20 AV NW	PLAN 21290 BLOCK 16 LOT 40
Mount Pleasant	514 17 AV NW	PLAN 29340 BLOCK 10 LOTS 7 AND 8
Mount Pleasant	631 18 AV NW	PLAN 29340 BLOCK 9 LOTS 25 AND 26
Mount Pleasant	528 17 AV NW	PLAN 29340 BLOCK 10 LOT 14
Mount Pleasant	314 17 AV NW	PLAN 21290 BLOCK 7 LOTS 7 AND THE EAST 12 FEET 6 INCHES OF LOT 8
Mount Pleasant	602 18 AV NW	PLAN 29340 BLOCK 12 LOTS 1 AND 2
Mount Pleasant	522 17 AV NW	PLAN 29340 BLOCK 10 LOT 11
		PLAN 2129 O BLOCK 16 LOT 2 EXCEPTING THEREOUT THAT PORTION DESCRIBED AS FOLLOWS: COMMENCING AT THE NORTH
		EAST CORNER OF SAID LOT 2, THENCE WESTERLY PARALLEL WITH THE SOUTH BOUNDARY OF SAID LOT TO THE WESTERN
Manus DI .		BOUNDARY THEREOF, THENCE NORTH ALONG THE WEST BOUNDARY OF SAID LOT 2 TO THE NORTH WEST CORNER, THENCE
Mount Pleasant	408 19 AV NW	SOUTH EASTERLY ALONG THE NORTH EASTERLY BOUNDARY TO THE PLACE OF COMMENCEMENT
Mount Pleasant	428 20 AV NW	PLAN 21290 BLOCK 23 LOT 14
Mount Pleasant	429 20 AV NW	PLAN 21290 BLOCK 16 LOT 53 AND THE WEST HALF OF LOT 54
Mount Pleasant	148 20 AV NW	PLAN 21290 BLOCK 23 LOT 24
Mount Pleasant	458 20 AV NW	PLAN 21290 BLOCK 23 LOT 29
Mount Pleasant	610 18 AV NW	PLAN 29340 BLOCK 12 LOT 5
Mount Pleasant	524 17 AV NW	PLAN 29340 BLOCK 10 LOT 12
Mount Pleasant	323 18 AV NW	PLAN 21290 BLOCK 7 LOTS 29 AND 30
Mount Pleasant	616 18 AV NW	PLAN 29340 BLOCK 12 LOTS 7 AND 8
Mount Pleasant	632 18 AV NW	PLAN 29340 BLOCK 12 LOTS 16 AND 17
Mount Pleasant	1816 3 ST NW	PLAN 21290 BLOCK 7 THE SOUTH 30 FEET THROUGHOUT THE NORTH 65 FEET OF LOTS 21, 22 AND 23 AND THE WESTERLY 15
Mount Pleasant		FEET OF THE SOUTH 30 FEET OF THE NORTH 65 FEET OF LOT 24
Mount Pleasant	627 18 AV NW	PLAN 29340 BLOCK 9 LOT 27 AND THE WEST HALF OF LOT 28
Mount Pleasant	516 18 AV NW	PLAN 29340 BLOCK 11 LOT 8
	536 18 AV NW	PLAN 29340 BLOCK 11 THE WEST 8 FEET 4 INCHES THROUGHOUT LOT 17 AND ALL LOT 18
Mount Pleasant Mount Pleasant	443 20 AV NW	PLAN 21290 BLOCK 16 LOTS 46 AND 47
	451 20 AV NW	PLAN 21290 BLOCK 16 LOT 42 AND THE WEST HALF OF LOT 43
Mount Pleasant	445 20 AV NW	PLAN 21290 BLOCK 16 LOT 45
Mount Pleasant	414 20 AV NW	PLAN 21290 BLOCK 23 LOTS 7 AND 8
		PLAN CALGARY 21290 BLOCK SEVEN (7) THE MOST SOUTHERLY THIRTY (30) FEET THROUGHOUT OF LOTS TWENTY ONE (21), TWENTY TWO (22), AND TWENTY THREE (23) AND THE WEST FIFTEEN (15) FEET OF THE SOUTH THIRTY (30) FEET OF LOT
Mount Pleasant	1812 3 ST NW	TWENTY FOUR (24)
Mount Pleasant	423 20 AV NW	PLAN 21290 BLOCK 16 LOT 56
Mount Pleasant	456 20 AV NW	PLAN 21290 BLOCK 23 LOT 28
Mount Pleasant	510 18 AV NW	PLAN 29340 BLOCK 11 LOT 5

SAID LOT TO INTERSECTION WITH A LIBE DRAWN PARALLEL WITH AND 12 1/2 FEET PERPENDICULARY. DISTANT SATE FROM SOUTH EAST BOUNDARY OF SHIP DOTS TO CHOMBERS AND EAST BOUNDARY OF SHIP CONTROL HES TO CHOMBERS AND SHIP CAST BOUNDARY OF SHIP CONTROL HES TO THE WEST SHIP CONTROL WITH THE SOUTH BOATS TO CHOMBERS AND SHIP CAST BOUNDARY TO THE POST OF COMMENT SHIP CAST BOUNDARY OF THE ROST OF THE WEST SHIP CAST BOUNDARY OF THE ROST IN AND 32 SHIP CAST BOUNDARY OF THE ROST IN AND 32 SHIP CAST BOUNDARY OF THE ROST IN AND 32 SHIP CAST BOUNDARY OF THE ROST IN AND 32 SHIP CAST BOUNDARY OF THE ROST IN AND 32 SHIP CAST BOUNDARY OF THE ROST IN AND 32 SHIP CAST BOUNDARY OF SHIP C			THE THE THREE PROPERTY AS FOLLOWS: A) COMMENCING AT THE
Mount Pleasant 513 18 AV NW	Mount Pleasant	407 19 AV NW	SOUTH EAST CORNER OF SAID LOT, THENCE WEST ALONG A LINE DRAWN AT RIGHT ANGLES TO THE WEST BOUNDARY OF SAID LOT TO INTERSECTION WITH A LINE DRAWN PARALLEL WITH AND 12 1/2 FEET PERPENDICULARLY DISTANT EASTERLY FROM SAID WEST BOUNDARY, THENCE SOUTH PARALLEL WITH SAID WEST BOUNDARY TO INTERSECTION WITH THE SOUTH EAST BOUNDARY OF SAID LOT, THENCE NORTH EAST ALONG SOUTH EAST BOUNDARY TO THE POINT OF COMMENCEMENT B) THAT PORTION OF LOT 66 WHICH LIES TO THE WEST OF A STRAIGHT LINE DRAWN PARALLEL WITH
PLAN 29940 BLOCK 11 OT 15 AND THAT PORTION OF LOT 16 WHICH LES EAST OF THE WEST 16 FEET 8 INCHES THEREOF IN MOUNT Pleasant		513 18 AV NW	PLAN 2934O BLOCK 10 LOT 34
Mount Pleasant G09 18 AV NW PLAN 29340 BLOCK 19 LOT 15 Mount Pleasant G09 18 AV NW PLAN 29340 BLOCK 12 THE SOUTH HALVES OF LOT 19, AND 20 PLAN 29340 BLOCK 19 LOT 14 AND 12 AND	inoune i idadani		
Mount Pleasant Mount	Mount Pleasant	532 18 AV NW	
Mount Pleasant 1826 5T NW PLAN 29340 BLOCK S LOTS 21 AND 22 WANNEY PRINCE STATEMENT OF AND LOT 2 THIRCE WESTERLY PARALLEL WITH THE SOUTH BOUNDARY OF SAID LOTTO THE WESTERR BOUNDARY CORRER OF SAID LOT 2 THIRCE WESTERLY PARALLEL WITH THE SOUTH BOUNDARY OF SAID LOTTO THE WESTERR BOUNDARY CORRER OF SAID LOT 2 THIRCE WESTERLY PARALLEL WITH THE SOUTH BOUNDARY OF SAID LOTTO THE WESTERR BOUNDARY TO THE PLACE OF COMMENCEMENT MOUNT Pleasant 409 20 AV NW PLAN 21290 BLOCK IS THAT FORTION OF LOT 65 DESCRIBED AS FOLLOWS: COMMENCING AT THE SOUTH EAST CORRER OF SAID LOT THEN WEST CORRER OF SAID LOT THE PLACE OF COMMENCEMENT FIRSTLY PLAN 21290 BLOCK IS LOT 63 FIRSTLY PLAN 21290 BLOCK IS THAT FORTION OF LOT 66 DESCRIBED AS FOLLOWS: COMMENCING AT THE SOUTH EAST CORRER OF SAID LOT THEN CREATED AND ALLE WITH AND LOT 27 FEET PERFENDICULARLY DISTANT LEASTER YEROM SAID WEST BOUNDARY TO FAIL AND THE SOUTH EAST BOUNDARY TO FAIL AND THE SOUTH EAST BOUNDARY TO FAIL AND THE SOUTH EAST BOUNDARY TO POINT OF COMMENCEMENT SECONDLY PLAN 21290 BLOCK IS LOT 67 MOUNT Pleasant 1910 25 ST NW PLAN 23400 BLOCK IS LOT 67 MOUNT Pleasant 380 25 ST NW PLAN 21290 BLOCK 7 THE RORTH 35 FEET THROUGHOUT OF LOTS 21, 22 AND 23 AND THE NORTHERLY 35 FEET OF THE WESTERLY 15 FEET OF LOT 24 FIRST 21290 BLOCK 7 THE RORTH 35 FEET THROUGHOUT OF LOTS 21, 22 AND 23 AND THE NORTHERLY 35 FEET OF THE WESTERLY 15 FEET OF LOT 24 MOUNT PLEASANT 311 7 AV NW PLAN 21290 BLOCK 7 THE RORTH 35 FEET THROUGHOUT LOT 35 TO 4 INCLUSIVE WHICH LIE TO THE MOST SOUTHERLY 95 FEET THREEOF PLAN 21290 BLOCK 7 THAT PORTION OF LOT 8 WHICH LIES WEST OF THE EASTERLY 12 FEET 6 INCHES THEREOF, OF LOT 34 MOUNT PLEASANT 14 AND 14 PLAN 21290 BLOCK 7 THAT PORTION OF LOT 8 WHICH LIES WEST OF THE EASTERLY 12 FEET 6 INCHES THEREOF, OF LOT 34 MOUNT PLEASANT 14 PLAN 21290 BLOCK 7 THAT PORTION OF LOT 8 WHICH LIES TO THE WEST OF THE EASTERLY 20 FEET THROUGHOUT LOT 3 TO 4 INCLUSIVE PLAN 21290 BLOCK 7 THAT PORTION OF LOT 13 WHICH LIES TO THE WEST OF THE EASTERLY 20 FEET THROUGHOUT LOT 13 TO 4 INCLUSIVE PLAN	Mount Pleasant	609 18 AV NW	
NOUNT Pleasant 2009 2 ST NW	Mount Pleasant	640 18 AV NW	
CORNER OF SAID LOT 2 THENCE WISTERLY PARALLEL WITH THE SOUTH BOUNDARY OF SAID LOTT OT HE WESTERN BOUNDARY THEREOF, THENCE NORTHERN TAKEN SOUNDARY TO THE PLACE OF COMMENCEMENT WOUNT Pleasant 409 20 AV NW PLAN 12390 BLOCK 15 LOT 63 FIRSTY: PLAN 12390 BLOCK 15 THAT PORTION OF LOT 66 DESCRIBED AS FOLLOWS: COMMENCING AT THE SOUTH EAST CORNER OF SAID LOT TO INTERSECTION WITH A LINE DRAWN PARALLEL WITH A TRACE TO THE WEST BOUNDARY OF SAID LOT TO INTERSECTION WITH A LINE DRAWN PARALLEL WITH A TRACE TO THE WEST BOUNDARY OF SAID LOT TO INTERSECTION WITH A LINE DRAWN PARALLEL WITH A TRACE TO THE WEST BOUNDARY OF SAID LOT TO INTERSECTION WITH A LINE DRAWN PARALLEL WITH A TRACE TO THE WEST BOUNDARY OF SAID LOT TO INTERSECTION WITH A LINE DRAWN PARALLEL WITH A TRACE TO THE WEST BOUNDARY OF SAID LOT TO INTERSECTION WITH A LINE DRAWN PARALLEL WITH A TRACE TO THE WEST BOUNDARY OF SAID LOT TO INTERSECTION WITH A LINE DRAWN PARALLEL WITH A TRACE TO THE WEST BOUNDARY OF SAID LOT TO INTERSECTION WITH A LINE DRAWN WEST BOUNDARY OF SAID LOT TO THE WEST BOUNDARY OF SAID LOT THE	Mount Pleasant	1822 6 ST NW	PLAN 29340 BLOCK 9 LOTS 21 AND 22
Mount Pleasant 409 20 AV NW PLAN 21290 BLOCK 15 LOT 63 FIRSTLY, PLAN 21290 BLOCK 15 THAT PORTION OF LOT 66 DESCRIBED AS FOLLOWS: COMMERCING AT THE SOUTH EAST CORNER OF SAID LOT THERICE WEST ALONG A LIVE DRAWN A THAT WAS 12 /12 FEFT PERFORMICLIALARY DISTANT EASTERLY FROM SAID WEST BOUNDARY, THENCE SOUTH PARALLEL WITH AAD 12 /12 FEFT PERFORMICLIALARY DISTANT EASTERLY FROM SAID WEST BOUNDARY, THENCE SOUTH PARALLEL WITH SAID WEST BOUNDARY TO INTERSECTION WITH THE SOUTH EAST BOUNDARY OF SAID LOT THENCE NORTH EAST ALONG SOUTH EAST BOUNDARY TO POINT OF COMMENCEMENT SECONDLY PLAN 21290 BLOCK 13 LOT 67 MOUNT Pleasant 1902 5 ST NW PLAN 21290 BLOCK 7 THE MOST 14 SPEET THROUGHOUT OF LOTS 21, 22 AND 23 AND THE NORTHERLY 35 FEET OF THE WESTERLY 12 FEET OF LOT 24 WESTERLY 15 FEET OF LOT 24 PLAN 21290 BLOCK 7 THAS PORTIONS OF LOTS 1 TO 4 INCLUSIVE WHICH LIE TO THE NORTH OF THE MOST SOUTHERLY 95 FEET OF THE WESTERLY 12 FEET OF LOT 24 MOUNT Pleasant 38.17 AV NW PLAN 21290 BLOCK 7 THAS PORTIONS OF LOTS 1 TO 4 INCLUSIVE WHICH LIE TO THE NORTH OF THE MOST SOUTHERLY 95 FEET THROUGHOUT LOTS 35 TO 40 MOUNT Pleasant 38.17 AV NW PLAN 21290 BLOCK 7 THAS PORTION OF LOT 13 WHICH LIES WEST OF THE EASTERLY 12 FEET OF INCHES THEREOF, OF LOT 30 THE EAST FLAN OF LOT 13 AND 18 MOUNT PLEASANT 1817 2 ST NW PLAN 21290 BLOCK 7 THAS PORTION OF LOT 13 WHICH LIES TO THE WEST 17 FEET THROUGHOUT THE SA LOT 13 AND 14 LOT 15	Mount Pleasant	2009 2 ST NW	CORNER OF SAID LOT 2 THENCE WESTERLY PARALLEL WITH THE SOUTH BOUNDARY OF SAID LOT TO THE WESTERN BOUNDARY THEREOF, THENCE NORTHERLY ALONG SAID WESTERN BOUNDARY TO THE NORTH WEST CORNER THEREOF, THENCE SOUTH
FIRSTLY PLAN 21290 BLOCK 15 THAT PORTION OF LOT 66 DESCRIBED AS FOLLOWS, COMMERCING AT THE SOUTH EAST CORNER OF SAID LOT THENCE WEST ALONG A LUB CRAWN AT RIGHT OF THE WEST BONDARY OF SAID LOT TO INTERSECTION WITH A LUB DRAWN PARALLEL WITH AND 12 J/2 FEET PERPENDICULARLY DISTANT EASTERLY FROM SAID WEST BOUNDARY OF SAID LOT THENCE WEST ALONG A LUB CRAWN AT RIGHT OF THE WEST OF THE WEST STEEN FROM SAID WEST BOUNDARY OF SAID LOT THENCE NORTH EAST ALONG SOUTH EAST BOUNDARY TO POINT OF COMMENCEMENT SECONDLY PLAN 21290 BLOCK 15 LOT 51 9 AND 20 PLAN 21290 BLOCK 15 LOT 51 9 AND 20 PLAN 21290 BLOCK 15 LOT 51 9 AND 20 PLAN 21290 BLOCK 15 LOT 51 9 AND 20 PLAN 21290 BLOCK 7 THE ROSTH 35 FEET THROUGHOUT OF LOTS 21, 22 AND 23 AND THE NORTHERLY 35 FEET OF IT 12 WESTER'LY SEFE OF LOT 24 PLAN 21290 BLOCK 7 THE ROSTH 35 FEET THROUGHOUT OF LOTS 21, 22 AND 23 AND THE NORTHERLY 35 FEET OF LOT 24 WESTER'LY SEFE OF LOT 24 PLAN 21290 BLOCK 7 THE ROSTH 35 FEET THROUGHOUT OF LOTS 21, 22 AND 23 AND THE MORTH OF THE MOST SOUTHERLY 95 PLAN 21290 BLOCK 7 THE ROSTH 35 FEET THROUGHOUT OF LOTS 21, 22 AND 23 AND THE MORTH OF THE MOST SOUTHERLY 95 PLAN 21290 BLOCK 7 THE ROSTH 35 FEET THROUGHOUT LOTS 15 TO 4 INCLUSIVE WHICH LIE TO THE NORTH OF THE MOST SOUTHERLY 95 PLAN 21290 BLOCK 7 THE PORTION OF LOT 8 WHICH LIES WEST OF THE EASTERLY 12 FEET 6 INCHES THEREOF, OF LOT 9 AND MOUNT Pleasant 1817 2 ST NW PLAN 21290 BLOCK 7 THE NORTHERLY 35 FEET THROUGHOUT LOTS 3 TO 40 MOUNT Pleasant 1827 2 ST NW PLAN 21290 BLOCK 7 THE NORTHERLY 35 FEET THROUGHOUT LOTS 3 TO 40 PLAN 21290 BLOCK 7 THE NORTHERLY 35 FEET THROUGHOUT LOT 15 TO 4 INCLUSIVE PLAN 21290 BLOCK 7 THE NORTHERLY 35 FEET THROUGHOUT LOT 15 TO 4 INCLUSIVE PLAN 21290 BLOCK 7 THE NORTHERLY 35 FEET THROUGHOUT LOT 15 TO 4 INCLUSIVE PLAN 21290 BLOCK 7 THE PORTION OF LOT 23 WHICH LIES TO THE EAST FRELY 20 FEET THREEOF AND ALL OF LOT 13 AND ALL OF LOT 14 AND THE EAST FRELY 20 FEET THREEOF AND ALL OF LOT 16 MOUNT Pleasant 1829 BLOCK 15 THAT PORTION OF LOT 25 WHICH LIES FOR THE WEST FRELY 17 FEET THEREOF, AND		409 20 AV NW	PLAN 21290 BLOCK 16 LOT 63
Mount Pleasant 1902 5 ST NW PLAN 23940 BLOCK 71 LOTS 19 AND 20 PLAN 21290 BLOCK 7 THE NORTH 35 FEET THROUGHOUT OF LOTS 21, 22 AND 23 AND THE NORTHERLY 35 FEET OF THE WESTERLY 15 FEET OF LOT 24 PLAN 21290 BLOCK 7 THOSE PORTIONS OF LOTS 1 TO 4 INCLUSIVE WHICH LIE TO THE NORTH OF THE MOST SOUTHERLY 95 FEET THREOF PLAN 21290 BLOCK 7 THOSE PORTIONS OF LOTS 1 TO 4 INCLUSIVE WHICH LIE TO THE NORTH OF THE MOST SOUTHERLY 95 FEET THREOF PLAN 21290 BLOCK 7 THAT PORTION OF LOT 8 WHICH LIES WEST OF THE EASTERLY 12 FEET 6 INCHES THEREOF, OF LOT 9 AI Mount Pleasant 1817 2 ST NW PLAN 21290 BLOCK 7 LOTS 17 AND 18 Mount Pleasant 1807 2 ST NW PLAN 21290 BLOCK 7 THE NORTHERLY 35 FEET THROUGHOUT LOTS 35 TO 40 Mount Pleasant 1807 2 ST NW PLAN 21290 BLOCK 7 THE NORTHERLY 35 FEET THROUGHOUT LOTS 1 TO 4 INCLUSIVE PLAN 21290 BLOCK 7 THE NORTH 30 FEET OF THE SOUTH 95 FEET THROUGHOUT LOTS 1 TO 4 INCLUSIVE PLAN 21290 BLOCK 7 THAT PORTION OF LOT 13 WHICH LIES TO THE WEST OF THE EASTERLY 20 FEET THROUGHOUT THE SA MOUNT Pleasant 328 17 AV NW PLAN 21290 BLOCK 7 THAT PORTION OF LOT 23 WHICH LIES TO THE WEST OF THE WEST THE THREOF AND ALL OF LOT MOUNT Pleasant 326 17 AV NW PLAN 21290 BLOCK 10 THAT PORTION OF LOT 23 WHICH LIES TO THE WEST OF THE WEST THEREOF AND ALL OF LOT MOUNT Pleasant 322 17 AV NW PLAN 21290 BLOCK 23 LOT 3 PLAN 21290 BLOCK 23 LOT 4 MOUNT Pleasant 406 20 AV NW PLAN 21290 BLOCK 23 LOT 4 MOUNT Pleasant 408 20 AV NW PLAN 21290 BLOCK 31 LOT 4 MOUNT Pleasant 412 0 AV NW PLAN 21290 BLOCK 61 THAT PORTION OF LOT 24 WHICH LIES TO THE EAST OF THE WEST ERLY 17 FEET THEREOF, AND ALL OF MOUNT Pleasant 450 20 AV NW PLAN 21290 BLOCK 23 LOT 3 MOUNT Pleasant 450 20 AV NW PLAN 21290 BLOCK 23 LOT 5 MOUNT PLEASANT 450 20 AV NW PLAN 21290 BLOCK 61 LOT 50 MOUNT PLEASANT 470 20 AV NW PLAN 21290 BLOCK 7 THAT PORTION OF LOT 24 WHICH LIES EAST OF THE WESTERLY 15 FEET OF SAID LOT MOUNT PLEASANT 471 20 AV NW PLAN 21290 BLOCK 7 THAT			CORNER OF SAID LOT THENCE WEST ALONG A LINE DRAWN AT RIGHT ANGLES TO THE WEST BOUNDARY OF SAID LOT TO INTERSECTION WITH A LINE DRAWN PARALLEL WITH AND 12 1/2 FEET PERPENDICULARLY DISTANT EASTERLY FROM SAID WEST BOUNDARY, THENCE SOUTH PARALLEL WITH SAID WEST BOUNDARY TO INTERSECTION WITH THE SOUTH EAST BOUNDARY OF SAID LOT THENCE NORTH EAST ALONG SOUTH EAST BOUNDARY TO POINT OF COMMENCEMENT SECONDLY:
PLAN 21290 BLOCK 7 THE NORTH 35 FEET THROUGHOUT OF LOTS 21, 22 AND 23 AND THE NORTHERLY 35 FEET OF THE WEST OF THE MOST SOUTHERLY 95 FEET OF LOT 24	1113.00		PLAN 29340 BLOCK 11 LOTS 19 AND 20
Mount Pleasant 1809 2 ST NW PLAN 21290 BLOCK 7 THOSE PORTIONS OF LOTS 1 TO 4 INCLUSIVE WHICH LIE TO THE NORTH OF THE MOST SOUTHERLY 95 PEET THEREOF PLAN 21290 BLOCK 7 THAT PORTION OF LOT 8 WHICH LIES WEST OF THE EASTERLY 12 FEET 6 INCHES THEREOF, OF LOT 9 AI Mount Pleasant 318 17 AV NW PLAN 21290 BLOCK 7 THAT PORTION OF LOT 8 WHICH LIES WEST OF THE EASTERLY 12 FEET 6 INCHES THEREOF, OF LOT 9 AI Mount Pleasant 1817 2 ST NW PLAN 21290 BLOCK 7 THE NORTHERLY 35 FEET THROUGHOUT LOTS 35 TO 40 Mount Pleasant 1807 2 ST NW PLAN 21290 BLOCK 7 THE NORTHERLY 35 FEET THROUGHOUT LOTS 3 TO 40 Mount Pleasant 328 17 AV NW PLAN 21290 BLOCK 7 THAT PORTION OF LOT 13 WHICH LIES TO THE WEST OF THE EASTERLY 20 FEET THROUGHOUT THE SA Mount Pleasant 328 17 AV NW PLAN 21290 BLOCK 7 THAT PORTION OF LOT 13 WHICH LIES TO THE WEST OF THE WEST 17 FEET THEREOF AND ALL OF LOT Mount Pleasant 326 17 AV NW PLAN 21290 BLOCK 7 THAT PORTION OF LOT 23 WHICH LIES TO THE WEST 17 FEET THEREOF AND ALL OF LOT Mount Pleasant 326 17 AV NW PLAN 21290 BLOCK 7 THAT PORTION OF LOT 15 LYING TO THE WEST OF THE EASTERLY 10 FEET THEREOF AND THE WHOLE OF MOUNT Pleasant 406 20 AV NW PLAN 21290 BLOCK 7 THAT PORTION OF LOT 15 LYING TO THE WEST OF THE EASTERLY 10 FEET THEREOF AND THE WHOLE OF MOUNT Pleasant 406 20 AV NW PLAN 21290 BLOCK 23 LOT 3 MOUNT Pleasant 407 20 AV NW PLAN 21290 BLOCK 23 LOT 3 MOUNT Pleasant 408 20 AV NW PLAN 21290 BLOCK 23 LOT 5 MOUNT Pleasant 409 20 AV NW PLAN 21290 BLOCK 23 LOT 55 MOUNT Pleasant 409 20 AV NW PLAN 21290 BLOCK 23 LOT 55 MOUNT Pleasant 409 20 AV NW PLAN 21290 BLOCK 23 LOT 55 MOUNT Pleasant 409 20 AV NW PLAN 21290 BLOCK 23 LOT 56 MOUNT Pleasant 409 20 AV NW PLAN 21290 BLOCK 23 LOT 56 MOUNT PLEASANT 409 20 AV NW PLAN 21290 BLOCK 16 LOT 56 MOUNT PLEASANT 409 20 AV NW PLAN 21290 BLOCK 16 LOT 56 MOUNT PLEASANT 409 20 AV NW PLAN 21290 BLOCK 16 LOT 56 MOUNT PLEASANT 409 20 AV NW PLAN 21290 BLOCK 16 LOT 56 MOUNT PLEASANT 409 20 AV NW PLAN 21290 BLOCK 16 LOT 56 MOUNT PLEASANT			PLAN 21290 BLOCK 7 THE NORTH 35 FEET THROUGHOUT OF LOTS 21, 22 AND 23 AND THE NORTHERLY 35 FEET OF THE WESTERLY 15 FEET OF LOT 24
Mount Pleasant 318 17 AV NW THE MESTERLY 20 SECT THAT PORTION OF LOT 3 WHICH LIES WEST OF THE EASTERLY 12 FEET 6 INCHES THEREOF, OF LOT 9 AL THE EAST HALF OF LOT 10 Mount Pleasant 318 17 AV NW PLAN 21290 BLOCK 7 THAT PORTION OF LOT 3 WHICH LIES TO THE EASTERLY 20 FEET THROUGHOUT LOTS 1 TO 4 INCLUSIVE Mount Pleasant 1807 2 ST NW PLAN 21290 BLOCK 7 THE NORTH 30 FEET OF THE SOUTH 95 FEET THROUGHOUT LOTS 1 TO 4 INCLUSIVE PLAN 21290 BLOCK 7 THAT PORTION OF LOT 13 WHICH LIES TO THE WEST OF THE EASTERLY 20 FEET THROUGHOUT LOTS 1 TO 4 INCLUSIVE Mount Pleasant 328 17 AV NW LOT 13 AND ALL OF LOT 14 AND THE EASTERLY 10 FEET THROUGHOUT LOT 15 Mount Pleasant 326 17 AV NW THE WESTERLY 20 FEET THROUGHOUT LOT 13 WHICH LIES TO THE WEST OF THE WEST 17 FEET THEREOF AND ALL OF LOT 16 Mount Pleasant 326 17 AV NW THE WESTERLY 20 FEET THROUGHOUT LOT 12 AND THE EASTERLY 20 FEET THROUGHOUT LOT 13 Mount Pleasant 322 17 AV NW LOT 136 Mount Pleasant 322 17 AV NW LOT 136 Mount Pleasant 406 20 AV NW PLAN 21290 BLOCK 23 LOT 3 Mount Pleasant 408 20 AV NW PLAN 21290 BLOCK 23 LOT 3 Mount Pleasant 408 20 AV NW PLAN 21290 BLOCK 23 LOT 3 Mount Pleasant 408 20 AV NW PLAN 21290 BLOCK 23 LOT 3 Mount Pleasant 412 0A AV NW PLAN 21290 BLOCK 23 LOT 5 Mount Pleasant 412 0A AV NW PLAN 21290 BLOCK 23 LOT 5 Mount Pleasant 450 20 AV NW PLAN 21290 BLOCK 23 LOT 5 Mount Pleasant 450 20 AV NW PLAN 21290 BLOCK 23 LOT 5 LOT 55 Mount Pleasant 450 20 AV NW PLAN 21290 BLOCK 23 LOT 5 LOT 55 Mount Pleasant 450 20 AV NW PLAN 21290 BLOCK 23 LOT 5 LOT 55 Mount Pleasant 450 20 AV NW PLAN 21290 BLOCK 16 LOT 62 Mount Pleasant 450 20 AV NW PLAN 21290 BLOCK 16 LOT 55 Mount Pleasant 450 20 AV NW PLAN 21290 BLOCK 16 LOT 55 Mount Pleasant 450 20 AV NW PLAN 21290 BLOCK 16 LOT 55 Mount Pleasant 470 20 AV NW PLAN 21290 BLOCK 16 LOT 55 Mount Pleasant 471 20 AV NW PLAN 21290 BLOCK 16 LOT 55 Mount Pleasant 472 20 AV NW PLAN 21290 BLOCK 16 LOT 55 AND 59 Mount Pleasant 472 20 AV NW PLAN 21290 BLOCK 16 LOT 55 AND 59 Mount Pleasant 477 20 AV NW PLAN 21290 BLOCK 16	Would Fleasant	1820 3 31 147	PLAN 21290 BLOCK 7 THOSE PORTIONS OF LOTS 1 TO 4 INCLUSIVE WHICH LIE TO THE NORTH OF THE MOST SOUTHERLY 95
Mount Pleasant 318 17 AV NW PLAN 21290 BLOCK 7 LOTS 17 AND 18 Mount Pleasant 1817 2 ST NW PLAN 21290 BLOCK 7 THE NORTHERLY 35 FEET THROUGHOUT LOTS 35 TO 40 Mount Pleasant 1807 2 ST NW PLAN 21290 BLOCK 7 THE NORTHERLY 35 FEET OF THE SOUTH 95 FEET THROUGHOUT LOTS 1 TO 4 INCLUSIVE PLAN 21290 BLOCK 7 THAT PORTION OF LOT 13 WHICH LIES TO THE WEST OF THE EASTERLY 20 FEET THROUGHOUT THE SA Mount Pleasant 328 17 AV NW LOT 13 AND ALL OF LOT 14 AND THE EASTERLY 10 FEET THROUGHOUT LOT 15 Mount Pleasant 326 17 AV NW THE WESTERLY 20 FEET THROUGHOUT LOT 12 WHICH LIES TO THE WEST OF THE WEST 17 FEET THREOF AND ALL OF LOT 16 Mount Pleasant 326 17 AV NW THE WESTERLY 20 FEET THROUGHOUT LOT 12 AND THE EASTERLY 20 FEET THROUGHOUT LOT 13 Mount Pleasant 322 17 AV NW THE WESTERLY 20 FEET THROUGHOUT LOT 12 AND THE EASTERLY 20 FEET THROUGHOUT LOT 13 Mount Pleasant 406 20 AV NW PLAN 21290 BLOCK 7 THAT PORTION OF LOT 15 LYING TO THE WEST OF THE EASTERLY 10 FEET THEREOF AND THE WHOLE OF A NORTH SAME AND	Mount Pleasant	1809 2 ST NW	FEET THEREOF
Mount Pleasant 336 17 AV NW PLAN 21290 BLOCK 7 LOTS 17 AND 18 Mount Pleasant 1817 2 ST NW PLAN 21290 BLOCK 7 THE NORTHERLY 35 FEET THROUGHOUT LOTS 15 TO 40 Mount Pleasant 1807 2 ST NW PLAN 21290 BLOCK 7 THE NORTHERLY 35 FEET THROUGHOUT LOTS 1 TO 4 INCLUSIVE PLAN 21290 BLOCK 7 THE NORTHERLY 35 FEET THROUGHOUT LOTS 1 TO 4 INCLUSIVE PLAN 21290 BLOCK 7 THAT PORTION OF LOT 13 WHICH LIES TO THE WEST OF THE EASTERLY 20 FEET THROUGHOUT THE SA Mount Pleasant 328 17 AV NW LOT 13 AND ALL OF LOT 14 AND THE EASTERLY 10 FEET THROUGHOUT LOT 15 Mount Pleasant 326 17 AV NW THE WESTERLY 20 FEET THROUGHOUT LOT 12 AND THE EASTERLY 20 FEET THROUGHOUT LOT 13 Mount Pleasant 326 17 AV NW LOT 16 Mount Pleasant 405 20 AV NW PLAN 21290 BLOCK 23 LOT 3 Mount Pleasant 408 20 AV NW PLAN 21290 BLOCK 23 LOT 3 Mount Pleasant 433 20 AV NW LOT 51 Mount Pleasant 433 20 AV NW PLAN 21290 BLOCK 16 THAT PORTION OF LOT 50 WHICH LIES TO THE EAST OF THE WESTERLY 17 FEET THEREOF, AND ALL O LOT 51 Mount Pleasant 433 20 AV NW PLAN 21290 BLOCK 16 THAT PORTION OF LOT 50 WHICH LIES TO THE EAST OF THE WESTERLY 17 FEET THEREOF, AND ALL O Mount Pleasant 433 20 AV NW PLAN 21290 BLOCK 16 THAT PORTION OF LOT 50 WHICH LIES TO THE EAST OF THE WESTERLY 17 FEET THEREOF, AND ALL O Mount Pleasant 450 20 AV NW PLAN 21290 BLOCK 23 LOT 25 Mount Pleasant 404 20 AV NW PLAN 21290 BLOCK 23 LOT 25 Mount Pleasant 407 20 AV NW PLAN 21290 BLOCK 23 LOT 51 Mount Pleasant 407 20 AV NW PLAN 21290 BLOCK 23 LOT 54 Mount Pleasant 407 20 AV NW PLAN 21290 BLOCK 16 LOT 54 Mount Pleasant 407 20 AV NW PLAN 21290 BLOCK 16 LOT 57 Mount Pleasant 407 20 AV NW PLAN 21290 BLOCK 16 LOT 58 AND 65 Mount Pleasant 407 20 AV NW PLAN 21290 BLOCK 16 LOT 58 AND 65 Mount Pleasant 407 20 AV NW PLAN 21290 BLOCK 16 LOT 58 AND 65 Mount Pleasant 407 20 AV NW PLAN 21290 BLOCK 16 LOT 58 AND 65 Mount Pleasant 407 20 AV NW PLAN 21290 BLOCK 16 LOT 58 AND 65 Mount Pleasant 407 20 AV NW PLAN 21290 BLOCK 16 LOT 58 AND 65 Mount Pleasant 407 20 AV NW PLAN 21290 BLOCK 16 LOT 58 AND 65	Mount Pleasant	318 17 AV NW	
Mount Pleasant 1817 2 ST NW PLAN 21290 BLOCK 7 THE NORTHERLY 35 FEET THROUGHOUT LOTS 35 TO 40 Mount Pleasant 1807 2 ST NW PLAN 21290 GLOCK 7 THE NORTH 30 FEET OF THE SOUTH 95 FEET THROUGHOUT LOTS 1 TO 4 INCLUSIVE PLAN 21290 BLOCK 7 THAT PORTION OF LOT 13 WHICH LIES TO THE WEST OF THE EASTERLY 20 FEET THROUGHOUT THE SA Mount Pleasant 328 17 AV NW PLAN 22940 BLOCK 10 THAT PORTION OF LOT 23 WHICH LIES TO THE WEST OF THE WEST 17 FEET THROUGHOUT THE SA Mount Pleasant 326 17 AV NW PLAN 22940 BLOCK 10 THAT PORTION OF LOT 23 WHICH LIES TO THE WEST 0F THE WEST 17 FEET THEREOF AND ALL OF LOT Mount Pleasant 326 17 AV NW THE WESTERLY 20 FEET THROUGHOUT LOT 12 AND THE EASTERLY 20 FEET THROUGHOUT LOT 13 PLAN 21290 BLOCK 7 THAT PORTION OF LOT 15 LYING TO THE WEST OF THE EASTERLY 10 FEET THEREOF AND THE WHOLE OF COMMON OF LOT 15 LYING TO THE WEST OF THE EASTERLY 10 FEET THEREOF AND THE WHOLE OF COMMON OF LOT 15 LYING TO THE WEST OF THE WESTERLY 10 FEET THEREOF AND THE WHOLE OF COMMON OF LOT 15 LYING TO THE WEST OF THE WESTERLY 10 FEET THEREOF AND THE WHOLE OF COMMON OF LOT 15 LYING TO THE WEST OF THE WESTERLY 10 FEET THEREOF AND THE WHOLE OF COMMON OF LOT 15 LYING TO THE WEST OF THE WESTERLY 10 FEET THEREOF AND THE WHOLE OF COMMON OF LOT 15 LYING TO THE WEST OF THE WESTERLY 17 FEET THEREOF, AND ALL OF LOT 16 Mount Pleasant 408 20 AV NW PLAN 21290 BLOCK 16 THAT PORTION OF LOT 50 WHICH LIES TO THE EAST OF THE WESTERLY 17 FEET THEREOF, AND ALL OF LOT 18 LYING TO THE WESTERLY 18 FEET OF SAID LOT Mount Pleasant 402 20 AV NW PLAN 21290 BLOCK 23 LOT 25 Mount Pleasant 403 20 AV NW PLAN 21290 BLOCK 7 THAT PORTION OF LOT 24 WHICH LIES EAST OF THE WESTERLY 15 FEET OF SAID LOT Mount Pleasant 407 20 AV NW PLAN 21290 BLOCK 16 LOT 56 Mount Pleasant 407 20 AV NW PLAN 21290 BLOCK 16 LOT 58 Mount Pleasant 407 20 AV NW PLAN 21290 BLOCK 16 LOT 58 Mount Pleasant 407 20 AV NW PLAN 21290 BLOCK 16 LOT 58 AND 59 MOUNT PLEASANT 407 20 AV NW PLAN 21290 BLOCK 16 LOT 58 AND 59 MOUNT PLEASANT 408 20 AV NW PLAN 212			PLAN 21290 BLOCK 7 LOTS 17 AND 18
Mount Pleasant 328 17 AV NW PLAN 2129 O. BLOCK 7 THE NORTH 30 FEET OF THE SOUTH 95 FEET THROUGHOUT LOTS 1 TO 4 INCLUSIVE Mount Pleasant 328 17 AV NW LOT 13 AND ALL OF LOT 14 AND THE EASTERLY 10 FEET THROUGHOUT LOT 15 Mount Pleasant 326 17 AV NW PLAN 29340 BLOCK 10 THAT PORTION OF LOT 23 WHICH LIES TO THE WEST OF THE WEST 17 FEET THEREOF AND ALL OF LOT 14 AND THE EASTERLY 10 FEET THROUGHOUT LOT 15 Mount Pleasant 326 17 AV NW THE WESTERLY 20 FEET THROUGHOUT LOT 12 AND THE EASTERLY 20 FEET THROUGHOUT LOT 13 Mount Pleasant 332 17 AV NW LOT 16 Mount Pleasant 406 20 AV NW PLAN 21290 BLOCK 23 LOT 3 Mount Pleasant 408 20 AV NW PLAN 21290 BLOCK 23 LOT 4 Mount Pleasant 433 20 AV NW PLAN 21290 BLOCK 16 THAT PORTION OF LOT 50 WHICH LIES TO THE EAST OF THE WESTERLY 17 FEET THEREOF, AND ALL OH LOT 51 Mount Pleasant 411 20 AV NW PLAN 21290 BLOCK 23 LOT 25 Mount Pleasant 450 20 AV NW PLAN 21290 BLOCK 23 LOT 25 Mount Pleasant 404 20 AV NW PLAN 21290 BLOCK 23 LOT 25 Mount Pleasant 404 20 AV NW PLAN 21290 BLOCK 23 LOT 25 Mount Pleasant 404 20 AV NW PLAN 21290 BLOCK 23 LOT 25 Mount Pleasant 404 20 AV NW PLAN 21290 BLOCK 23 LOT 25 Mount Pleasant 404 20 AV NW PLAN 21290 BLOCK 21 LOT 28 Mount Pleasant 407 20 AV NW PLAN 21290 BLOCK 7 THAT PORTION OF LOT 24 WHICH LIES EAST OF THE WESTERLY 15 FEET OF SAID LOT Mount Pleasant 407 20 AV NW PLAN 21290 BLOCK 7 LOT 28 Mount Pleasant 407 20 AV NW PLAN 21290 BLOCK 16 LOT 57 Mount Pleasant 407 20 AV NW PLAN 21290 BLOCK 16 LOT 57 Mount Pleasant 407 20 AV NW PLAN 21290 BLOCK 16 LOT 58 Mount Pleasant 407 20 AV NW PLAN 21290 BLOCK 16 LOT 58 Mount Pleasant 407 20 AV NW PLAN 21290 BLOCK 16 LOT 58 AND 65 Mount Pleasant 407 20 AV NW PLAN 21290 BLOCK 16 LOTS 58 AND 59 Mount Pleasant 407 20 AV NW PLAN 21290 BLOCK 16 LOTS 58 AND 59 Mount Pleasant 407 20 AV NW PLAN 21290 BLOCK 16 THE EAST FALL OF LOT 43 AND ALL OF LOT 44 Mount Pleasant 407 20 AV NW PLAN 21290 BLOCK 16 THE EAST FALL OF LOT 43 AND ALL OF LOT 44			PLAN 21290 BLOCK 7 THE NORTHERLY 35 FEET THROUGHOUT LOTS 35 TO 40
PLAN 21290 BLOCK 7 THAT PORTION OF LOT 13 WHICH LIES TO THE WEST OF THE EASTERLY 20 FEET THROUGHOUT THE SA LOT 13 AND ALL OF LOT 14 AND THE EASTERLY 10 FEET THROUGHOUT LOT 15 Mount Pleasant 328 17 AV NW PLAN 29340 BLOCK 10 THAT PORTION OF LOT 23 WHICH LIES TO THE EAST OF THE WEST 17 FEET THEREOF AND ALL OF LOT 18 WHICH LIES TO THE EAST OF THE WEST 17 FEET THEREOF AND ALL OF LOT 18 WHICH LIES TO THE EAST OF THE WEST 17 FEET THEREOF AND ALL OF LOT 18 WHICH LIES TO THE EAST OF THE WEST 17 FEET THEREOF AND ALL OF LOT 18 WHICH LIES TO THE EAST OF THE WEST 17 FEET THEREOF AND THE WHOLE OF AND THE WEST OF THE EASTERLY 10 FEET THEREOF AND THE WHOLE OF AND THE WHOLE OF AND THE WEST OF THE EASTERLY 10 FEET THEREOF AND THE WHOLE OF AND THE WHOLE OF AND THE WEST OF THE EAST OF THE WESTERLY 10 FEET THEREOF AND THE WHOLE OF AND THE WEST OF THE WESTERLY 10 FEET THEREOF AND THE WHOLE OF AND THE WEST OF THE WESTERLY 10 FEET THEREOF AND THE WHOLE OF AND THE WHOLE OF AND THE WEST OF THE WESTERLY 17 FEET THEREOF AND THE WHOLE OF AND THE WEST OF THE WESTERLY 17 FEET THEREOF AND THE WHOLE OF AND THE WEST OF THE WESTERLY 17 FEET THEREOF AND ALL OF THE WEST OF TH		1807 2 ST NW	PLAN 2129 O. BLOCK 7 THE NORTH 30 FEET OF THE SOUTH 95 FEET THROUGHOUT LOTS 1 TO 4 INCLUSIVE
Mount Pleasant 326 17 AV NW PLAN 29340 BLOCK 10 THAT PORTION OF LOT 23 WHICH LIES TO THE EAST OF THE WEST 17 FEET THEREOF AND ALL OF LOT Mount Pleasant 326 17 AV NW THE WESTERLY 20 FEET THROUGHOUT LOT 12 AND THE EASTERLY 20 FEET THROUGHOUT LOT 13 PLAN 21290 BLOCK 7 THAT PORTION OF LOT 15 LYING TO THE WEST OF THE EASTERLY 10 FEET THEREOF AND THE WHOLE OF LOT 16 Mount Pleasant 406 20 AV NW PLAN 21290 BLOCK 23 LOT 3 Mount Pleasant 408 20 AV NW PLAN 21290 BLOCK 16 THAT PORTION OF LOT 50 WHICH LIES TO THE EAST OF THE WESTERLY 17 FEET THEREOF, AND ALL OF PLAN 21290 BLOCK 16 LOT 62 Mount Pleasant 411 20 AV NW PLAN 21290 BLOCK 23 LOT 25 Mount Pleasant 404 20 AV NW PLAN 21290 BLOCK 23 LOT 25 Mount Pleasant 404 20 AV NW PLAN 21290 BLOCK 23 LOT 25 Mount Pleasant 404 20 AV NW PLAN 21290 BLOCK 23 LOT 25 Mount Pleasant 404 20 AV NW PLAN 21290 BLOCK 23 LOT 26 Mount Pleasant 404 20 AV NW PLAN 21290 BLOCK 7 THAT PORTION OF LOT 24 WHICH LIES EAST OF THE WESTERLY 15 FEET OF SAID LOT Mount Pleasant 407 20 AV NW PLAN 21290 BLOCK 16 LOT 57 Mount Pleasant 407 20 AV NW PLAN 21290 BLOCK 16 LOT 55 Mount Pleasant 407 20 AV NW PLAN 21290 BLOCK 16 LOT 55 Mount Pleasant 407 20 AV NW PLAN 21290 BLOCK 16 LOT 55 Mount Pleasant 407 20 AV NW PLAN 21290 BLOCK 16 LOT 55 8 AND 59 Mount Pleasant 407 20 AV NW PLAN 21290 BLOCK 16 LOT 55 8 AND 59 Mount Pleasant 407 20 AV NW PLAN 21290 BLOCK 16 LOT 55 8 AND 59 Mount Pleasant 407 20 AV NW PLAN 21290 BLOCK 16 LOT 55 8 AND 59 Mount Pleasant 407 20 AV NW PLAN 21290 BLOCK 16 LOT 55 8 AND 59 Mount Pleasant 407 20 AV NW PLAN 21290 BLOCK 16 LOT 55 8 AND 59 Mount Pleasant 407 20 AV NW PLAN 21290 BLOCK 16 LOT 55 8 AND 59 Mount Pleasant 407 20 AV NW PLAN 21290 BLOCK 16 LOT 55 8 AND 59 Mount Pleasant 407 20 AV NW PLAN 21290 BLOCK 16 LOT 55 8 AND 59 MOUNT PLAN 21290 BLOCK 11 LOT 12 AND THE MOST PASTERLY 18 FEET OF LOT 12		328 17 AV NW	PLAN 21290 BLOCK 7 THAT PORTION OF LOT 13 WHICH LIES TO THE WEST OF THE EASTERLY 20 FEET THROUGHOUT THE SAID LOT 13 AND ALL OF LOT 14 AND THE EASTERLY 10 FEET THROUGHOUT LOT 15
Mount Pleasant 326 17 AV NW THE WESTERLY 20 FEET THROUGHOUT LOT 12 AND THE EASTERLY 20 FEET THROUGHOUT LOT 13 Mount Pleasant 326 17 AV NW Mount Pleasant 406 20 AV NW PLAN 21290 BLOCK 23 LOT 3 Mount Pleasant 408 20 AV NW PLAN 21290 BLOCK 23 LOT 4 PLAN 21290 BLOCK 23 LOT 4 PLAN 21290 BLOCK 16 THAT PORTION OF LOT 50 WHICH LIES TO THE EAST OF THE WESTERLY 17 FEET THEREOF, AND ALL O LOT 51 Mount Pleasant 433 20 AV NW Mount Pleasant 411 20 AV NW PLAN 21290 BLOCK 23 LOT 25 Mount Pleasant 450 20 AV NW PLAN 21290 BLOCK 23 LOT 25 Mount Pleasant 404 20 AV NW PLAN 21290 BLOCK 23 LOT 5 1 AND 2 Mount Pleasant 405 20 AV NW PLAN 21290 BLOCK 23 LOT 5 1 AND 2 Mount Pleasant 407 20 AV NW PLAN 21290 BLOCK 7 THAT PORTION OF LOT 24 WHICH LIES EAST OF THE WESTERLY 15 FEET OF SAID LOT Mount Pleasant 421 20 AV NW PLAN 21290 BLOCK 7 LOT 28 Mount Pleasant 421 20 AV NW PLAN 21290 BLOCK 16 LOT 57 Mount Pleasant 427 20 AV NW PLAN 21290 BLOCK 16 LOT 58 AND 59 Mount Pleasant 447 20 AV NW PLAN 21290 BLOCK 16 THE MOST FASTERLY 18 FEET OF LOT 12 PLAN 21290 BLOCK 16 THE MOST FASTERLY 18 FEET OF LOT 12 PLAN 21290 BLOCK 16 THE MOST FASTERLY 18 FEET OF LOT 12	Modific Fleasairc	325 17 AV WW	The second secon
Mount Pleasant 406 20 AV NW PLAN 21290 BLOCK 23 LOT 3 Mount Pleasant 408 20 AV NW PLAN 21290 BLOCK 23 LOT 4 Mount Pleasant 433 20 AV NW PLAN 21290 BLOCK 16 THAT PORTION OF LOT 50 WHICH LIES TO THE EAST OF THE WESTERLY 17 FEET THEREOF, AND ALL O Mount Pleasant 411 20 AV NW PLAN 21290 BLOCK 16 LOT 62 Mount Pleasant 450 20 AV NW PLAN 21290 BLOCK 23 LOT 25 Mount Pleasant 450 20 AV NW PLAN 21290 BLOCK 23 LOT 25 Mount Pleasant 404 20 AV NW PLAN 21290 BLOCK 23 LOT 5 1 AND 2 Mount Pleasant 335 18 AV NW PLAN 21290 BLOCK 7 THAT PORTION OF LOT 24 WHICH LIES EAST OF THE WESTERLY 15 FEET OF SAID LOT Mount Pleasant 325 18 AV NW PLAN 21290 BLOCK 7 LOT 28 Mount Pleasant 421 20 AV NW PLAN 21290 BLOCK 16 LOT 57 Mount Pleasant 407 20 AV NW PLAN 21290 BLOCK 16 LOT 57 Mount Pleasant 407 20 AV NW PLAN 21290 BLOCK 16 LOT 57 Mount Pleasant 407 20 AV NW PLAN 21290 BLOCK 16 LOT 58 AND 59 Mount Pleasant 447 20 AV NW PLAN 21290 BLOCK 16 THE EAST HALF OF LOT 43 AND ALL OF LOT 44 Mount Pleasant 447 20 AV NW PLAN 21290 BLOCK 16 THE EAST HALF OF LOT 43 AND ALL OF LOT 44 Mount Pleasant 447 20 AV NW PLAN 21290 BLOCK 16 THE EAST HALF OF LOT 11 AND THE MOST FASTERLY 18 FEFT OF LOT 12	Mount Pleasant	535 18 AV NW	
Mount Pleasant 332 17 AV NW LOT 16 Mount Pleasant 406 20 AV NW PLAN 21290 BLOCK 23 LOT 3 Mount Pleasant 408 20 AV NW PLAN 21290 BLOCK 16 THAT PORTION OF LOT 50 WHICH LIES TO THE EAST OF THE WESTERLY 17 FEET THEREOF, AND ALL O Mount Pleasant 433 20 AV NW LOT 51 Mount Pleasant 411 20 AV NW PLAN 21290 BLOCK 16 LOT 62 Mount Pleasant 450 20 AV NW PLAN 21290 BLOCK 23 LOT 25 Mount Pleasant 404 20 AV NW PLAN 21290 BLOCK 23 LOTS 1 AND 2 Mount Pleasant 335 18 AV NW PLAN 21290 BLOCK 7 THAT PORTION OF LOT 24 WHICH LIES EAST OF THE WESTERLY 15 FEET OF SAID LOT Mount Pleasant 325 18 AV NW PLAN 21290 BLOCK 16 LOT 57 Mount Pleasant 421 20 AV NW PLAN 21290 BLOCK 16 LOT 57 Mount Pleasant 407 20 AV NW PLAN 21290 BLOCK 16 LOTS 58 AND 59 Mount Pleasant 447 20 AV NW PLAN 21290 BLOCK 16 THE EAST HALF OF LOT 43 AND ALL OF LOT 44 Mount Pleasant 447 20 AV NW PLAN 21290 BLOCK 16 THE EAST HALF OF LOT 30 FEET OF LOT 11 AND THE MOST FASTERLY 18 FEET OF LOT 12	Mount Pleasant	326 17 AV NW	THE WESTERLY 20 FEET THROUGHOUT LOT 12 AND THE EASTERLY 20 FEET THROUGHOUT LOT 13
Mount Pleasant 406 20 AV NW PLAN 21290 BLOCK 23 LOT 3 Mount Pleasant 408 20 AV NW PLAN 21290 BLOCK 23 LOT 4 Mount Pleasant 433 20 AV NW LOT 51 Mount Pleasant 411 20 AV NW PLAN 21290 BLOCK 16 LOT 62 Mount Pleasant 450 20 AV NW PLAN 21290 BLOCK 23 LOT 25 Mount Pleasant 404 20 AV NW PLAN 21290 BLOCK 23 LOT 25 Mount Pleasant 404 20 AV NW PLAN 21290 BLOCK 23 LOT 51 AND 2 Mount Pleasant 335 18 AV NW PLAN 21290 BLOCK 7 THAT PORTION OF LOT 24 WHICH LIES EAST OF THE WESTERLY 15 FEET OF SAID LOT Mount Pleasant 325 18 AV NW PLAN 21290 BLOCK 7 LOT 28 Mount Pleasant 421 20 AV NW PLAN 21290 BLOCK 16 LOT 57 Mount Pleasant 407 20 AV NW PLAN 21290 BLOCK 16 LOT 564 AND 65 Mount Pleasant 407 20 AV NW PLAN 21290 BLOCK 16 LOTS 58 AND 59 Mount Pleasant 447 20 AV NW PLAN 21290 BLOCK 16 THE EAST HALF OF LOT 43 AND ALL OF LOT 44 Mount Pleasant 447 20 AV NW PLAN 21290 BLOCK 16 THE EAST HALF OF LOT 43 AND ALL OF LOT 44 Mount Pleasant 447 20 AV NW PLAN 21290 BLOCK 16 THE EAST HALF OF LOT 43 AND ALL OF LOT 44		222 47 41/4114/	
Mount Pleasant 433 20 AV NW PLAN 21290 BLOCK 23 LOT 4 Mount Pleasant 433 20 AV NW LOT 51 Mount Pleasant 450 20 AV NW PLAN 21290 BLOCK 16 LOT 62 Mount Pleasant 450 20 AV NW PLAN 21290 BLOCK 23 LOT 25 Mount Pleasant 404 20 AV NW PLAN 21290 BLOCK 23 LOT 25 Mount Pleasant 335 18 AV NW PLAN 21290 BLOCK 23 LOTS 1 AND 2 Mount Pleasant 325 18 AV NW PLAN 21290 BLOCK 7 THAT PORTION OF LOT 24 WHICH LIES EAST OF THE WESTERLY 15 FEET OF SAID LOT Mount Pleasant 325 18 AV NW PLAN 21290 BLOCK 7 LOT 28 Mount Pleasant 421 20 AV NW PLAN 21290 BLOCK 16 LOT 57 Mount Pleasant 477 20 AV NW PLAN 21290 BLOCK 16 LOTS 64 AND 65 Mount Pleasant 477 20 AV NW PLAN 21290 BLOCK 16 LOTS 58 AND 59 Mount Pleasant 477 20 AV NW PLAN 21290 BLOCK 16 THE EAST HALF OF LOT 43 AND ALL OF LOT 44 Mount Pleasant 477 20 AV NW PLAN 21290 BLOCK 16 THE EAST HALF OF LOT 43 AND ALL OF LOT 44 Mount Pleasant 477 20 AV NW PLAN 21290 BLOCK 16 THE EAST HALF OF LOT 43 AND ALL OF LOT 44 Mount Pleasant 477 20 AV NW PLAN 21290 BLOCK 16 THE EAST HALF OF LOT 43 AND ALL OF LOT 44			
Mount Pleasant 433 20 AV NW PLAN 21290 BLOCK 16 THAT PORTION OF LOT 50 WHICH LIES TO THE EAST OF THE WESTERLY 17 FEET THEREOF, AND ALL O Mount Pleasant 411 20 AV NW PLAN 21290 BLOCK 16 LOT 62 Mount Pleasant 450 20 AV NW PLAN 21290 BLOCK 23 LOT 25 Mount Pleasant 335 18 AV NW PLAN 21290 BLOCK 7 THAT PORTION OF LOT 24 WHICH LIES EAST OF THE WESTERLY 15 FEET OF SAID LOT Mount Pleasant 325 18 AV NW PLAN 21290 BLOCK 7 LOT 28 Mount Pleasant 421 20 AV NW PLAN 21290 BLOCK 7 LOT 57 Mount Pleasant 407 20 AV NW PLAN 21290 BLOCK 16 LOT 57 Mount Pleasant 407 20 AV NW PLAN 21290 BLOCK 16 LOT 58 AND 65 Mount Pleasant 447 20 AV NW PLAN 21290 BLOCK 16 THE EAST HALF OF LOT 43 AND ALL OF LOT 44 Mount Pleasant 447 20 AV NW PLAN 21290 BLOCK 16 THE EAST HALF OF LOT 43 AND ALL OF LOT 44			
Mount Pleasant 411 20 AV NW PLAN 21290 BLOCK 16 LOT 62 Mount Pleasant 450 20 AV NW PLAN 21290 BLOCK 23 LOT 25 Mount Pleasant 404 20 AV NW PLAN 21290 BLOCK 23 LOTS 1 AND 2 Mount Pleasant 335 18 AV NW PLAN 21290 BLOCK 7 THAT PORTION OF LOT 24 WHICH LIES EAST OF THE WESTERLY 15 FEET OF SAID LOT Mount Pleasant 325 18 AV NW PLAN 21290 BLOCK 7 LOT 28 Mount Pleasant 421 20 AV NW PLAN 21290 BLOCK 16 LOT 57 Mount Pleasant 407 20 AV NW PLAN 21290 BLOCK 16 LOTS 64 AND 65 Mount Pleasant 417 20 AV NW PLAN 21290 BLOCK 16 LOTS 58 AND 59 Mount Pleasant 447 20 AV NW PLAN 21290 BLOCK 16 THE EAST HALF OF LOT 43 AND ALL OF LOT 44 Mount Pleasant 447 20 AV NW PLAN 21290 BLOCK 16 THE EAST HALF OF LOT 43 AND ALL OF LOT 44			PLAN 21290 BLOCK 16 THAT PORTION OF LOT 50 WHICH LIES TO THE EAST OF THE WESTERLY 17 FEET THEREOF, AND ALL OF
Mount Pleasant 450 20 AV NW PLAN 21290 BLOCK 23 LOT 25 Mount Pleasant 404 20 AV NW PLAN 21290 BLOCK 23 LOTS 1 AND 2 Mount Pleasant 335 18 AV NW PLAN 21290 BLOCK 7 THAT PORTION OF LOT 24 WHICH LIES EAST OF THE WESTERLY 15 FEET OF SAID LOT Mount Pleasant 325 18 AV NW PLAN 21290 BLOCK 7 LOT 28 Mount Pleasant 421 20 AV NW PLAN 21290 BLOCK 16 LOT 57 Mount Pleasant 407 20 AV NW PLAN 21290 BLOCK 16 LOTS 64 AND 65 Mount Pleasant 417 20 AV NW PLAN 21290 BLOCK 16 LOTS 58 AND 59 Mount Pleasant 447 20 AV NW PLAN 21290 BLOCK 16 THE EAST HALF OF LOT 43 AND ALL OF LOT 44 Mount Pleasant 447 20 AV NW PLAN 21290 BLOCK 16 THE EAST HALF OF LOT 43 AND ALL OF LOT 44			
Mount Pleasant 404 20 AV NW PLAN 21290 BLOCK 23 LOTS 1 AND 2 Mount Pleasant 335 18 AV NW PLAN 21290 BLOCK 7 THAT PORTION OF LOT 24 WHICH LIES EAST OF THE WESTERLY 15 FEET OF SAID LOT Mount Pleasant 325 18 AV NW PLAN 21290 BLOCK 7 LOT 28 Mount Pleasant 421 20 AV NW PLAN 21290 BLOCK 16 LOT 57 Mount Pleasant 407 20 AV NW PLAN 21290 BLOCK 16 LOTS 64 AND 65 Mount Pleasant 417 20 AV NW PLAN 21290 BLOCK 16 LOTS 58 AND 59 Mount Pleasant 447 20 AV NW PLAN 21290 BLOCK 16 THE EAST HALF OF LOT 43 AND ALL OF LOT 44 Mount Pleasant 447 20 AV NW PLAN 21290 BLOCK 16 THE EAST HALF OF LOT 43 AND ALL OF LOT 44			
Mount Pleasant 335 18 AV NW PLAN 21290 BLOCK 7 THAT PORTION OF LOT 24 WHICH LIES EAST OF THE WESTERLY 15 FEET OF SAID LOT Mount Pleasant 325 18 AV NW PLAN 21290 BLOCK 7 LOT 28 Mount Pleasant 421 20 AV NW PLAN 21290 BLOCK 16 LOT 57 Mount Pleasant 407 20 AV NW PLAN 21290 BLOCK 16 LOTS 64 AND 65 Mount Pleasant 417 20 AV NW PLAN 21290 BLOCK 16 LOTS 58 AND 59 Mount Pleasant 447 20 AV NW PLAN 21290 BLOCK 16 THE EAST HALF OF LOT 43 AND ALL OF LOT 44 Mount Pleasant 447 20 AV NW PLAN 21290 BLOCK 16 THE EAST HALF OF LOT 43 AND ALL OF LOT 44			
Mount Pleasant 325 18 AV NW PLAN 21290 BLOCK 7 LOT 28 Mount Pleasant 421 20 AV NW PLAN 21290 BLOCK 16 LOT 57 Mount Pleasant 407 20 AV NW PLAN 21290 BLOCK 16 LOTS 64 AND 65 Mount Pleasant 417 20 AV NW PLAN 21290 BLOCK 16 LOTS 58 AND 59 Mount Pleasant 447 20 AV NW PLAN 21290 BLOCK 16 THE EAST HALF OF LOT 43 AND ALL OF LOT 44			
Mount Pleasant 421 20 AV NW PLAN 21290 BLOCK 16 LOT 57 Mount Pleasant 407 20 AV NW PLAN 21290 BLOCK 16 LOTS 64 AND 65 Mount Pleasant 417 20 AV NW PLAN 21290 BLOCK 16 LOTS 58 AND 59 Mount Pleasant 447 20 AV NW PLAN 21290 BLOCK 16 THE EAST HALF OF LOT 43 AND ALL OF LOT 44 Mount Pleasant 447 20 AV NW PLAN 21290 BLOCK 16 THE EAST HALF OF LOT 43 AND ALL OF LOT 44		_	
Mount Pleasant 407 20 AV NW PLAN 21290 BLOCK 16 LOTS 64 AND 65 Mount Pleasant 417 20 AV NW PLAN 21290 BLOCK 16 LOTS 58 AND 59 Mount Pleasant 447 20 AV NW PLAN 21290 BLOCK 16 THE EAST HALF OF LOT 43 AND ALL OF LOT 44 Mount Pleasant 447 20 AV NW PLAN 21290 BLOCK 16 THE EAST HALF OF LOT 43 AND ALL OF LOT 44			NOVO CONTRACTOR CONTRA
Mount Pleasant 417 20 AV NW PLAN 21290 BLOCK 16 LOTS 58 AND 59 Mount Pleasant 447 20 AV NW PLAN 21290 BLOCK 16 THE EAST HALF OF LOT 43 AND ALL OF LOT 44 PLAN 21290 BLOCK 32 THE MOST WESTERLY 20 SEET OF LOT 11 AND THE MOST FASTERLY 18 FEET OF LOT 12			February Control
Mount Pleasant 447 20 AV NW PLAN 21290 BLOCK 16 THE EAST HALF OF LOT 43 AND ALL OF LOT 44 PLAN 21290 BLOCK 23 THE MOST WESTERLY 20 FEET OF LOT 11 AND THE MOST FASTERLY 18 FEET OF LOT 12			
DIAM 21200 PLOCK 22 THE MOST WESTERLY 20 SEET OF LOT 11 AND THE MOST FASTERLY 18 FEFT OF LOT 12		_	5.473.7257.
TA A DE LA TANTA ANTANTA DE LE LE LA TANTA LE LE LA TANTA LA			
DIAN 21200 BLOCK 22 THE WEST HALF OF LOT 18 AND ALL OF LOT 19	Mount Pleasant	424 20 AV NW	6EM2
Mount Pleasant 438 20 AV NW PLAN 21290 BLOCK 23 THE WEST HALF OF LOT 18 AND ALL OF LOT 19 Mount Pleasant 409 18 AV NW PLAN 21290 BLOCK 6 LOT 20			- carvor

Mount Pleasant	508 18 AV NW	PLAN 29340 BLOCK 11 LOT 4
Mount Pleasant	1910 6 ST NW	PLAN CALGARY 29340 BLOCK TWELVE (12) THE NORTH HALVES OF LOTS NINETEEN (19) AND TWENTY (20)
Mount Pleasant	2011 2 ST NW	PLAN 21290 BLOCK 16 LOT 67
Mount Pleasant	520 17 AV NW	PLAN 29340 BLOCK 10 LOT 10
Mount Pleasant	617 18 AV NW	PLAN 29340 BLOCK 9 LOT 32
Mount Pleasant	619 18 AV NW	PLAN 29340 BLOCK 9 LOT 31
Mount Pleasant	523 18 AV NW	PLAN 29340 BLOCK 10 LOT 29
Mount Pleasant	539 18 AV NW	PLAN 2934O BLOCK 10 LOT 21 AND THE WEST 9 FEET OF LOT 22
Mount Pleasant	454 20 AV NW	PLAN 21290 BLOCK 23 LOT 27
Mount Pleasant	518 17 AV NW	PLAN 29340 BLOCK 10 LOT 9
Mount Pleasant	315 18 AV NW	PLAN 21290 BLOCK 7 LOT 34
Mount Pleasant	319 18 AV NW	PLAN 21290 BLOCK 7 LOTS 31 AND 32
		PLAN 2934O BLOCK 12 THAT PORTION OF LOT 14 WHICH LIES WEST OF A LINE DRAWN PARALLEL WITH AND
Mount Pleasant	628 18 AV NW	PERPENDICULARLY DISTANT 5 FEET FROM THE EASTERN BOUNDARY THEREOF AND ALL OF LOT 15
Mount Pleasant	611 18 AV NW	PLAN CALGARY 2934O BLOCK NINE (9) THE EAST HALF OF LOT THIRTY FOUR (34) AND ALL OF LOT THIRTY FIVE (35)
Mount Pleasant	624 18 AV NW	PLAN 29340 BLOCK 12 THE EAST 7.01 METRES OF LOT 12
Mount Pleasant	621 18 AV NW	PLAN 29340 BLOCK 9 LOT 30
Mount Pleasant	522 18 AV NW	PLAN 2934O BLOCK 11 LOT 11 AND THAT PORTION OF LOT 12 LYING TO THE EAST OF THE WESTERLY 10 FEET THEREOF
Mount Pleasant	515 18 AV NW	THE EAST HALF OF LOT 32 AND THE WHOLE OF LOT 33
Mount Pleasant	519 18 AV NW	PLAN 2934O BLOCK TEN (10) LOT THIRTY ONE (31) AND THE WEST HALF OF LOT THIRTY TWO (32)
Mount Pleasant	521 18 AV NW	PLAN 2934O BLOCK 10 LOT 30
Mount Pleasant	437 20 AV NW	PLAN CALGARY 2129O BLOCK SIXTEEN (16) THAT PORTION OF LOT FORTY NINE (49) WHICH LIES TO THE EAST OF THE WEST EIGHT (8) FEET THEREOF AND THE WEST SEVENTEEN (17) FEET OF LOT FIFTY (50)
Mount Pleasant	439 20 AV NW	PLAN CALGARY 21290 BLOCK SIXTEEN (16) LOT FORTY EIGHT (48) AND THE MOST WESTERLY EIGHT (8) FEET OF LOT FORTY NINE (49)
Mount Pleasant	418 20 AV NW	PLAN 21290 BLOCK 23 LOT 9
Mount Pleasant	1813 3 ST NW	PLAN 21290 BLOCK 6 THE SOUTHERLY 45 FEET OF THE NORTHERLY 85 FEET OF LOTS 21 TO 24 INCLUSIVE
Mount Pleasant	509 18 AV NW	PLAN 29340 BLOCK 10 LOT 36
Mount Pleasant	601 18 AV NW	PLAN 29340 BLOCK 9 LOT 39
Mount Pleasant	329 18 AV NW	PLAN 1313312 BLOCK 7 LOT 42
Mount Pleasant	637 18 AV NW	PLAN 29340 BLOCK 9 LOT 23
Mount Pleasant	518 18 AV NW	PLAN 2934U BLOCK 11 LOTS 9 AND 10
Mount Pleasant	512 17 AV NW	PLAN 29340 BLOCK 10 LOTS 5 AND 6
Mount Pleasant	532 17 AV NW	PLAN 29340 BLOCK 10 LOT 16
Mount Pleasant	457 20 AV NW	PLAN 21290 BLOCK 16 LOT 39
Mount Pleasant	412 20 AV NW	PLAN 21290 BLOCK 23 LOTS 5 AND 6
Mount Pleasant	440 20 AV NW	PLAN 21290 BLOCK 23 LOTS 20 AND 21 PLAN 21290 BLOCK 23 LOT 10 AND THAT PORTION OF LOT 11 WHICH LIES TO THE EAST OF THE WESTERLY 20 FEET OF THE
Mount Pleasant	420 20 AV NW	SAID LOT 11
Mount Pleasant	426 20 AV NW	PLAN CALGARY 21290 BLOCK TWENTY THREE (23) THAT PORTION OF LOT TWELVE (12) WHICH LIES TO THE WEST OF THE EAST FIVE AND FOUR HUNDRED AND EIGHTY SIX THOUSANDTHS (5.486) METRES THEREOF AND THE WHOLE OF LOT THIRTEEN (13)
Mount Pleasant	434 20 AV NW	PLAN 21290 BLOCK 23 LOT 17 AND THE EAST HALF OF LOT 18
Mount Pleasant	444 20 AV NW	PLAN 21290 BLOCK 23 LOTS 22 AND 23
Mount Pleasant	1817 3 ST NW	PLAN 21290 BLOCK 6 THE NORTHERLY 40 FEET THROUGHOUT OF LOTS 21 TO 24 INCLUSIVE
		PLAN CALGARY 21290 BLOCK SEVEN (7) THE NORTH THIRTY (30) FEET OF THE SOUTH SIXTY (60) FEET THROUGHOUT LOTS
Mount Blossont	1914 2 CT 5044	TWENTY ONE (21) AND TWENTY TWO (22) AND TWENTY THREE (23) AND THE WEST FIFTEEN (15) FEET OF THE NORTH THIRTY
Mount Pleasant	1814 3 ST NW	(30) FEET OF THE SOUTH SIXTY (60) FEET OF LOT TWENTY FOUR (24)
Mount Pleasant	340 17 AV NW	PLAN 21290 BLOCK 7 LOTS 19 AND 20
Mount Pleasant	415 20 AV NW	PLAN 21290 BLOCK 16 LOTS 60 AND 61
Mount Pleasant	322 17 AV NW	PLAN 21290 BLOCK 7 THE WEST HALF OF LOT 10 AND THE WHOLE OF LOT 11 AND THAT PORTION OF LOT 12 WHICH LIES EAST OF THE WEST 20 FEET THEREOF
Mount Pleasant	607 18 AV NW	PLAN 29340 BLOCK 9 LOTS 37 AND 38
		PLAN CALGARY 2934O BLOCK ELEVEN (11) THE WESTERLY TEN (10) FEET THROUGHOUT LOT TWELVE (12) AND ALL OF LOT
Mount Pleasant	526 18 AV NW	THIRTEEN (13)

la	4400 5 57 1114	PLAN CALGARY 5299T BLOCK SEVENTEEN (17) LOT THIRTY ONE (31) AND THE NORTH HALF OF LOT THIRTY TWO (32)
Rosedale	1420 6 ST NW	PLAN 2187V BLOCK 2 LOTS 37 AND 38
Rosedale	1608 5 ST NW	PLAN 2187V BLOCK 2 LOTS 31 AND 32
Rosedale	1620 5 ST NW	PLAN 2187V BLOCK 2 LOTS 25 AND 26
Rosedale	1630 5 ST NW	PLAN 2187V BLOCK 2 LOTS 23 AND 24
Rosedale	1634 5 ST NW	
Rosedale	1601 5 ST NW	PLAN 2187V BLOCK 3 LOTS 1 AND 2
Rosedale	1603 5 ST NW	PLAN 2187V BLOCK 3 LOTS 3 AND 4
Rosedale	1623 5 ST NW	PLAN 2187V BLOCK 3 LOTS 11 AND 12
Rosedale	1635 5 ST NW	PLAN 2187V BLOCK 3 LOTS 17 AND 18
Rosedale	1631 6A ST NW	PLAN 2187V BLOCK 5 LOTS 15 AND 16
Rosedale	1407 4 ST NW	PLAN 5299T BLOCK 19 THE NORTH HALF OF LOT 2 AND ALL OF LOT 3
Rosedale	1409B 4 ST NW	PLAN 5299T BLOCK 19 LOT 5
Rosedale	1411 4 ST NW	PLAN 5299T BLOCK 19 LOT 6
Rosedale	1421 4 ST NW	PLAN 5299T BLOCK 19 THE NORTH HALF OF LOT 10 AND THE WHOLE OF LOT 11
Rosedale	1427 4 ST NW	PLAN 5299T BLOCK 19 LOTS 13 AND 14
Rosedale	620 ALEXANDER CR NW	PLAN 2187V ALL IN BLOCK 22 THE SOUTHERLY 15 FEET OF LOT 12 AND ALL OF LOT 13
B4-1-	1240 C CT NUM	PLAN 2187V BLOCK 22 THAT PORTION OF LOT 10 WHICH LIES SOUTH OF THE MOST NORTHERLY 17 FEET THEREOF AND THE WHOLE OF LOT 11 AND THE MOST NORTHERLY 10 FEET OF LOT 12
Rosedale	1310 6 ST NW	PLAN 5299T BLOCK 17 LOTS 23 AND 24
Rosedale	1436 6 ST NW	PLAN 2187V BLOCK 16 LOTS 3 AND 4
Rosedale	1407 6 ST NW	PLAN 2187V BLOCK 1 LOTS 37 AND 38
Rosedale	1606 4A ST NW	
Rosedale	1620 4A ST NW	PLAN 2187V BLOCK 1 LOTS 31 AND 32 PLAN 2187V BLOCK 3 LOTS 39 AND 40
Rosedale	1602 6 ST NW	
Rosedale	1606 6 ST NW	PLAN 2187V BLOCK 3 LOTS 37 AND 38
Rosedale	1419 6 ST NW	PLAN 2187V BLOCK 16 THE NORTHERLY 12 FEET 6 INCHES OF LOT 9 AND ALL OF LOT 10
Rosedale	1628 4A ST NW	PLAN 2187V BLOCK 1 LOTS 27 AND 28
Rosedale	1427 6 ST NW	PLAN 2187V BLOCK 16 LOTS 13 AND 14
Rosedale	1618 6 ST NW	PLAN 2187V BLOCK 3 LOTS 31 AND 32
Rosedale	1439 6 ST NW	PLAN 2187V BLOCK 16 LOTS 19 AND 20
Rosedale	1632 6 ST NW	PLAN 2187V BLOCK 3 LOTS 25 AND 26
Rosedale	1613 6 ST NW	PLAN 2187V BLOCK 4 LOTS 7 AND 8 PLAN 2187V BLOCK 22 THAT PORTION OF LOT 8 WHICH LIES SOUTH OF THE MOST NORTHERLY 24 FEET, ALL ON LOT 9 AND THE
Rosedale	1312 6 ST NW	MOST NORTHERLY 17 FEET OF LOT 10
Rosedale	1633 6 ST NW	PLAN 2187V BLOCK 4 LOTS 17 AND 18
Rosedale	642 ALEXANDER CR NW	PLAN 2187V BLOCK 23 THOSE PORTIONS OF LOTS 12 TO 15 INCLUSIVE WHICH LIE WESTERLY OF A LINE DRAWN PARALLEL WITH AND DISTANT 60 FEET PERPENDICULARLY EASTERLY FROM THE WESTERN BOUNDARIES OF THE SAID LOTS
Rosedale	617 ALEXANDER CR NW	PLAN 2187V BLOCK 34 LOTS 9 AND 10
Rosedale	1622 5 ST NW	PLAN 2187V BLOCK 2 LOTS 29 AND 30
Rosedale	1626 5 ST NW	PLAN 2187V BLOCK 2 LOTS 27 AND 28
Rosedale	1611 5 ST NW	PLAN 2187V BLOCK 3 LOTS 5 AND 6
Rosedale	637 ALEXANDER CR NW	PLAN 2187V BLOCK 34 LOTS 20 AND 21
Rosedale	629 ALEXANDER CR NW	PLAN 2187V BLOCK 34 THE WEST HALF OF LOT 14 AND THE WHOLE OF LOT 15
Rosedale	630 ALEXANDER CR NW	PLAN 2187V BLOCK 23 LOT 1
Rosedale	1603 4A ST NW	PLAN 2187V BLOCK 2 LOTS 1 AND 2
Rosedale	1615 4A ST NW	PLAN 2187V BLOCK 2 LOTS 7 AND 8
Rosedale	1623 4A ST NW	PLAN 2187V BLOCK 2 LOTS 11 AND 12
Rosedale	1619 4A ST NW	PLAN 2187V BLOCK 2 LOTS 9 AND 10
Rosedale	1615 5 ST NW	PLAN 2187V BLOCK 3 LOTS 7 AND 8
Rosedale	1629 5 ST NW	PLAN 2187V BLOCK 3 LOTS 15 AND 16
Rosedale	1413 4 ST NW	PLAN 5299T BLOCK 19 LOT 7
	1417 4 ST NW	PLAN 5299T BLOCK 19 LOTS 8, 9 AND THE SOUTH HALF OF LOT 10
Rosedale	T-4-1, 4-21 MAA	

	Ť	PLAN 29340 BLOCK 10 THAT PORTION OF LOT 22 WHICH LIES EAST OF THE WEST 9 FEET THEREOF AND THE WEST 17 FEET OF
Mount Pleasant	537 18 AV NW	LOT 23
Mount Pleasant	540 17 AV NW	PLAN 2934O BLOCK 10 LOTS 19 AND 20
Mount Pleasant	425 20 AV NW	PLAN 2129O BLOCK 16 THE EAST HALF OF LOT 54 AND THE WHOLE OF LOT 55
Mount Pleasant	530 17 AV NW	PLAN 29340 BLOCK 10 LOT 15
Mount Pleasant	317 18 AV NW	PLAN 21290 BLOCK 7 LOT 33
Mount Pleasant	308 17 AV NW	PLAN 21290 BLOCK 7 LOT 5
Mount Pleasant	1801 2 ST NW	PLAN 21290 BLOCK 7 THE SOUTHERLY 35 FEET THROUGHOUT LOTS 1 TO 4 INCLUSIVE
Mount Pleasant	1805 2 ST NW	PLAN 21290 BLOCK 7 THE NORTHERLY 30 FEET OF THE SOUTHERLY 65 FEET THROUGHOUT LOTS 1 TO 4
Mount Pleasant	415 18 AV NW	PLAN 21290 BLOCK 6 LOTS 17 AND 18
Mount Pleasant	452 20 AV NW	PLAN 21290 BLOCK 23 LOT 26
Mount Pleasant	432 20 AV NW	PLAN 21290 BLOCK 23 LOT 16
Mount Pleasant	430 20 AV NW	PLAN 21290 BLOCK 23 LOT 15
IVIOUITE FIEGSBITE	430 20 AV 16W	PLAN CALGARY 21290 BLOCK SIX (6) THE SOUTH FORTY (40) FEET THROUGHOUT LOTS TWENTY ONE (21) TO TWENTY FOUR
Mount Pleasant	1811 3 ST NW	(24) INCLUSIVE
Mount Pleasant	526 17 AV NW	PLAN 29340 BLOCK 10 LOT 13
Mount Pleasant	536 17 AV NW	PLAN 2934O BLOCK 10 LOTS 17 AND 18
Mount Pleasant	411 18 AV NW	PLAN 21290 BLOCK 6 LOT 19
Mount Pleasant	635 18 AV NW	PLAN 2934O BLOCK 9 LOT 24
Mount Pleasant	331 18 AV NW	PLAN 1313312 BLOCK 7 LOT 41
Mount Pleasant	327 18 AV NW	PLAN 1313312 BLOCK 7 LOT 43
Mount Pleasant	403 20 AV NW	PLAN 21290 BLOCK 16 LOT 66
Mount Pleasant	1819 5 ST NW	PLAN 2934O BLOCK 9 LOT 40
Mount Pleasant	512 18 AV NW	PLAN 29340 BLOCK 11 LOT 6
Mount Pleasant	514 18 AV NW	PLAN 29340 BLOCK 11 LOT 7
Rosedale	1634 7 ST NW	PLAN 2187V BLOCK 5 LOTS 23 AND 24
Rosedale	1416 6 ST NW	PLAN 5299T BLOCK 17 THE SOUTH HALF OF LOT 32 AND ALL OF LOT 33
Rosedale	1604 4A ST NW	PLAN 2187V BLOCK 1 LOTS 39 AND 40
Rosedale	1616 4A ST NW	PLAN 2187V BLOCK 1 LOTS 33 AND 34
Rosedale	1626 4A ST NW	PLAN 2187V BLOCK 1 LOTS 29 AND 30
Rosedale	1605 4A ST NW	PLAN 2187V BLOCK 2 LOTS 3 AND 4
Rosedale	1611 4A ST NW	PLAN 2187V BLOCK 2 LOTS 5 AND 6
Rosedale	1625 4A ST NW	PLAN 2187V BLOCK 2 LOTS 13 AND 14
Rosedale	1629 4A ST NW	PLAN 2187 V BLOCK 2 LOT 15 AND THE SOUTHERLY 10 FEET OF LOT 16
Rosedale	1311 6A ST NW	PLAN 2187V BLOCK 24 LOTS 7 AND 8
Rosedale	1424 6A ST NW	PLAN 2187V BLOCK 16 LOTS 29 AND 30
Rosedale	1436 6A ST NW	PLAN 2187V BLOCK 16 LOTS 23 AND 24
Rosedale	1608 6A ST NW	PLAN 2187V BLOCK 4 LOTS 37 AND 38
Rosedale	1632 6A ST NW	PLAN 2187V BLOCK 4 LOTS 25 AND 26
Rosedale	516 14 AV NW	PLAN 2187V BLOCK 2 LOTS 39 AND 40
Rosedale	1615 6A ST NW	PLAN 2187V BLOCK 5 LOTS 7 AND 8
Rosedale	1410 6A ST NW	PLAN 2187V BLOCK 16 LOTS 35 AND 36
Rosedale	1310 6A ST NW	PLAN 2187V BLOCK 23 LOTS 10 AND 11
Rosedale	1406 6A ST NW	PLAN 2187V BLOCK 16 LOTS 37 AND 38
Rosedale	1430 6A ST NW	PLAN 2187V BLOCK 16 LOTS 25 AND 26
Rosedale	1612 5 ST NW	PLAN 2187V BLOCK 2 LOTS 35 AND 36
		PLAN 2187V BLOCK 2 LOTS 33 AND 34
Rosedale	1616 5 ST NW	PLAN 2187V BLOCK 1 LOTS 25 AND 26
Rosedale	1630 4A ST NW	
Rosedale	1610 6A ST NW	PLAN 2187V BLOCK 4 LOTS 35 AND 36 PLAN 2187V BLOCK 4 LOTS 27 AND 28
Rosedale	1628 6A ST NW	
Rosedale	1301 6A ST NW	THAT PORTION OF LOT 2 WHICH IS SHOWN ON PLAN 7231EE AND THEREON COLORED PINK
Rosedale	1303 6 ST NW	PLAN 2187V BLOCK 23 LOT 2, AND THE SOUTH HALF OF LOT 3

Rosedale	1435 4 ST NW	PLAN 5299T BLOCK 19 THAT PORTION OF LOT 17 LYING NORTH OF THE SOUTHERLY 10 FEET THEREOF, THE WHOLE OF LOT 18 AND THAT PORTION OF LOT 19 LYING SOUTH OF THE NORTH 20 FEET OF SAID LOT 19
Rosedale	1439 4 ST NW	PLAN 5299T BLOCK 19 THE NORTH 20 FEET OF LOT 19 AND ALL OF LOT 20
Rosedale	1409A 4 ST NW	PLAN 5299T BLOCK 19 LOT 4
Rosedale	1402 6A ST NW	PLAN 2187V BLOCK 16 LOTS 39 AND 40
Rosedale	1602 7 ST NW	PLAN 2187V BLOCK 5 LOTS 39 AND 40
Rosedale	1606 7 ST NW	PLAN 2187V BLOCK 5 LOTS 37 AND 38
Rosedale	1622 7 ST NW	PLAN 2187V BLOCK 5 LOTS 29 AND 30
Rosedale	1630 7 ST NW	PLAN 2187V BLOCK 5 THE MOST SOUTHERLY 17 FEET OF LOT 26 AND THE MOST NORTHERLY 16 FEET OF LOT 27
Rosedale	1632 7 ST NW	PLAN CALGARY 2187V BLOCK FIVE (5) LOT TWENTY FIVE (25) AND THE NORTH EIGHT (8) FEET OF LOT TWENTY SIX (26)
	1307 6A ST NW	PLAN 2187V BLOCK 24 LOTS 5 AND 6
Rosedale	1616 7 ST NW	PLAN 2187V BLOCK 5 LOTS 33 AND 34
Rosedale	635 ALEXANDER CR NW	PLAN 2187V BLOCK 34 LOTS 18 AND 19
Rosedale	033 ALEXANDER CR NW	PLAN 2187V BLOCK 24 THOSE PORTIONS OF LOTS 1 TO 4 INCLUSIVE WHICH LIE TO THE WEST OF A LINE DRAWN PARALLEL
Rosedale	708 ALEXANDER CR NW	WITH AND 60 FEET PERPENDICULARLY DISTANT EASTERLY FROM THE WESTERN BOUNDARIES THEREOF
Rosedale	1402 6 ST NW	PLAN 5299T BLOCK 17 LOTS 39 AND 40
Rosedale	1410 6 ST NW	PLAN CALGARY 5299T BLOCK SEVENTEEN (17) LOT THIRTY SIX (36) AND THE NORTH HALF OF LOT THIRTY SEVEN (37)
Rosedale	1412 6 ST NW	PLAN 5299T BLOCK 17 LOTS 34 AND 35
Rosedale	1430 6 ST NW	PLAN 5299T BLOCK 17 LOTS 25 AND 26
Rosedale	1409 6 ST NW	PLAN CALGARY 2187V BLOCK SIXTEEN (16) LOT FIVE (5) AND THE SOUTH HALF OF LOT SIX (6)
Rosedale	1413 6 ST NW	PLAN 2187V BLOCK 16 THE NORTH HALF OF LOT 6 AND THE WHOLE OF LOT 7
NOSCOLIC		
Rosedale	1415 6 ST NW	PLAN 2187V BLOCK 16 LOT 8 AND THAT PORTION OF LOT 9 LYING SOUTH OF THE NORTHERLY 12 FEET 6 INCHES OF SAID LOT 9
Rosedale	1610 6 ST NW	PLAN 2187V BLOCK 3 LOTS 35 AND 36
Rosedale	1421 6 ST NW	PLAN 2187V BLOCK 16 LOTS 11 AND 12
Rosedale	1431 6 ST NW	PLAN 2187V BLOCK 16 LOTS 15 AND 16
Rosedale	1622 6 ST NW	PLAN 2187V BLOCK 3 LOTS 29 AND 30
Rosedale	1628 6 ST NW	PLAN 2187V BLOCK 3 LOTS 27 AND 28
Rosedale	1601 6 ST NW	PLAN 2187V BLOCK 4 LOTS 1 AND 2
Rosedale	1619 6 ST NW	PLAN 2187V BLOCK 4 LOTS 9 AND 10
Rosedale	1629 6 ST NW	PLAN 2187V BLOCK 4 LOTS 15 AND 16
Rosedale	702 ALEXANDER CR NW	PLAN 2187V BLOCK 24 THOSE PORTIONS OF LOTS 1 TO 4 INCLUSIVE WHICH LIE EASTERLY OF A LINE DRAWN PARALLEL WITH AND DISTANT 60 FEET PERPENDICULARLY EASTERLY FROM THE WESTERN BOUNDARY THEREOF EXCEPTING OUT OF LOT 2 THAT PORTION WHICH IS SHOWN ON PLAN 7231EE, AND THEREON COLOURED PINK
Rosedale	1614 6 ST NW	PLAN 2187V BLOCK 3 LOTS 33 AND 34
Rosedale	1620 7 ST NW	PLAN 2187V BLOCK 5 LOTS 31 AND 32
Rosedale	1401 4 ST NW	PLAN 5299T BLOCK 19 LOT 1 AND THE SOUTH HALF OF LOT 2
Rosedale	1626 7 ST NW	PLAN 2187V BLOCK 5 THE MOST SOUTHERLY 9 FEET THROUGHOUT OF LOT 27 AND ALL OF LOT 28
Rosedale	1429 4 ST NW	PLAN 5299T BLOCK 19 LOTS 15 AND 16, AND THE SOUTH 10 FEET OF LOT 17
Rosedale	1420 6A ST NW	PLAN 2187V BLOCK 16 LOTS 31 AND 32
Rosedale	1620 6A ST NW	PLAN 2187V BLOCK 4 LOTS 31 AND 32
Rosedale	1622 6A ST NW	PLAN 2187V BLOCK 4 LOTS 29 AND 30
Rosedale	1607 6A ST NW	PLAN 2187V BLOCK 5 LOTS 3 AND 4
Rosedale	1611 6A ST NW	
	1619 6A ST NW	PLAN 2187V BLOCK 5 LOTS 9 AND 10
Rosedale	+	PLAN 2187V BLOCK 5 LOTS 13 AND 14
Rosedale	1627 6A ST NW 1617 5 ST NW	PLAN 2187V BLOCK 3 LOTS 9 AND 10
Rosedale		PLAN 2187V BLOCK 3 LOTS 13 AND 14
Rosedale	1625 5 ST NW	PLAN 2187V BLOCK 23 THOSE PORTIONS OF LOTS 12 TO 15 INCLUSIVE WHICH LIE EAST OF A LINE DRAWN PARALLEL WITH AND
Rosedale	640 ALEXANDER CR NW	PERPENDICULARLY DISTANT 60 FEET FROM THE WESTERN BOUNDARIES OF THE SAID LOTS
Rosedale	609 ALEXANDER CR NW	PLAN 2187V BLOCK 34 LOTS 5 AND 6
Rosedale	621 ALEXANDER CR NW	PLAN 2187V BLOCK 34 LOTS 11 AND 12
Rosedale	639 ALEXANDER CR NW	PLAN 2187V BLOCK 34 LOTS 22 AND 23

Rosedale	1311 6 ST NW	PLAN 2187V BLOCK 23 LOT 5 AND THAT PORTION OF LOT 6 WHICH LIES SOUTH OF THE NORTHERLY 15 FEET, 6 INCHES OF SAID LOT 6
Rosedale	1406 6 ST NW	PLAN CALGARY 5299T BLOCK SEVENTEEN (17) THE SOUTH HALF OF LOT THIRTY SEVEN (37) AND ALL OF LOT THIRTY EIGHT (38)
Rosedale	1316 6 ST NW	PLAN 2187V BLOCK 22 LOT 7 AND THE NORTH 24 FEET OF LOT 8
Rosedale	1611 6 ST NW	
Rosedale	1623 6 ST NW	PLAN 2187V BLOCK 4 LOTS 11 AND 12
Rosedale	1627 6 ST NW	PLAN 2187V BLOCK 4 LOTS 13 AND 14
Rosedale	1423 4 ST NW	PLAN 5299T BLOCK 19 LOT 12
Rosedale	1422 6 ST NW	PLAN 5299T BLOCK 17 LOTS 29 AND 30
Rosedale	1315 6 ST NW	PLAN 2187V BLOCK 23 THE NORTHERLY 15 FEET 6 INCHES OF LOT 6 AND THE WHOLE OF LOT 7
Rosedale	615 ALEXANDER CR NW	PLAN 2187V BLOCK 34 LOTS 7 AND 8
Rosedale	633 ALEXANDER CR NW	
Rosedale	625 ALEXANDER CR NW	PLAN CALGARY 2187V BLOCK THIRTY FOUR (34) LOT THIRTEEN (13) AND THE EAST HALF OF LOT FOURTEEN (14)
Rosedale	1414 6A ST NW	1 2 W S RESAM 2207 V BLOCK THIRT TOOK (34) LOT THIRTEEN (13) AND THE EAST HALF OF LOT FOURTEEN (14)
Rosedale	1339 6A ST NW	PLAN 2187V BLOCK 24 LOTS 9 AND 10
Rosedale	1428 6A ST NW	PLAN 2187V BLOCK 16 LOTS 27 AND 28
Rosedale	1440 6A ST NW	PLAN 2187V BLOCK 16 LOTS 21 AND 22
Rosedale	1602 6A ST NW	PLAN 2187V BLOCK 4 LOTS 39 AND 40
Rosedale	1614 6A ST NW	PLAN 2187V BLOCK 4 LOTS 33 AND 40 PLAN 2187V BLOCK 4 LOTS 33 AND 34
Rosedale		
Rosedale	1601 6A ST NW	PLAN 2487V BLOCK 5 LOTS 1 AND 2
	1623 6A ST NW	PLAN 2187V BLOCK 5 LOTS 11 AND 12
Rosedale	1426 6 ST NW	PLAN 5299T BLOCK 17 LOTS 27 AND 28
Rosedale	1440 6 ST NW	PLAN 5299T BLOCK 17 LOTS 21 AND 22
Rosedale	1403 6 ST NW	PLAN 2187V BLOCK 16 LOTS 1 AND 2
Rosedale	1435 6 ST NW	PLAN 2187V BLOCK 16 LOTS 17 AND 18
Rosedale	1607 6 ST NW	PLAN 2187V BLOCK 4 LOTS 3 AND 4
Rosedale	1610 7 ST NW	PLAN 2187V BLOCK 5 LOTS 35 AND 36
Rosedale	1316 6A ST NW	PLAN 2187V BLOCK 23 LOTS 8 AND 9
Renfrew	514 10 AV NE	PLAN 470 P BLOCK 45 THE WEST HALF OF LOT 13 AND ALL OF LOT 14
Renfrew	531 10 AV NE	PLAN 470 P BLOCK 44 LOT 36 AND THAT PORTION OF LOT 37 WHICH LIES WEST OF THE EAST 9 FEET THROUGHOUT
Renfrew	532 10 AV NE	PLAN 470P BLOCK 45 THAT PORTION OF LOT 4 WHICH LIES TO THE WEST OF THE EASTERLY 12 1/2 FEET OF LOT 4 AND ALL OF LOT 5
Renfrew	522 10 AV NE	PLAN 470P BLOCK 45 LOT 10
Renfrew	1102 4 ST NE	PLAN 470P BLOCK 45 THE SOUTH 30 FEET THROUGHOUT LOTS 18 TO 20 INCLUSIVE
Renfrew	1104 4 ST NE	PLAN CALGARY 470P BLOCK FORTY FIVE (45) THE NORTH THIRTY (30) FEET OF THE SOUTH SIXTY (60) FEET OF LOTS EIGHTEEN (18), NINETEEN (19) AND TWENTY (20)
Renfrew	540 10 AV NE	PLAN 470P BLOCK 45 LOTS 1 AND 2
Renfrew	529 10 AV NE	PLAN 470P BLOCK 44 LOT 35
Renfrew	520 10 AV NE	PLAN 470P BLOCK 45 LOT 11
Renfrew	528 10 AV NE	PLAN 470P BLOCK 45 LOT 7
Renfrew	539 10 AV NE	PLAN CALGARY 470P BLOCK FORTY FOUR (44) THAT PORTION OF LOT THIRTY NINE (39) WHICH LIES EAST OF THE WEST SEVEN (7) FEET THEREOF, AND ALL OF LOT FORTY (40)
Renfrew	519 10 AV NE	PLAN 470P BLOCK 44 LOT 29 AND THE WEST HALF OF LOT 30
Renfrew	512 10 AV NE	PLAN 470P BLOCK 45 LOT 15
Renfrew	536 9 AV NE	PLAN 470P BLOCK 44 LOT 3 AND THE EAST HALF OF LOT 4
Renfrew	508 10 AV NE	PLAN 470P BLOCK 45 LOT 17
Renfrew	530 10 AV NE	PLAN 470P BLOCK 45 LOT 6
Renfrew	521 10 AV NE	PLAN 470P BLOCK 44 THE EAST HALF OF LOT 30 AND THE WHOLE OF LOT 31
Renfrew	527 10 AV NE	PLAN 470F BLOCK 44 LOT 34
Renfrew	509 10 AV NE	PLAN 470F BLOCK 44 LOT 25
Renfrew	522 9 AV NE	PLAN 470P BLOCK 44 LOTS 9 AND 10
Renfrew		PLAN 470P BLOCK 44 LOT 8
Renfrew	526 9 AV NE	
/EIIIEW	518 10 AV NE	PLAN 470P BLOCK 45 LOT 12 AND THE EAST HALF OF LOT 13

Tuxedo Park	252 19 AV NE	PLAN 13670 BLOCK 2 LOT 26 AND THE WESTERLY 17 FEET THROUGHOUT LOT 27
Tuxedo Park	231 19 AV NW	PLAN 21290 BLOCK 14 LOT 40
		PLAN 21290 BLOCK 17 LOT 15
Tuxedo Park	232 19 AV NW	PLAN 21290 BLOCK 17 LOT 13 PLAN 21290 BLOCK 18 LOT 5
Tuxedo Park	132 19 AV NE	PLAN 13670 BLOCK 18 LOT 3 PLAN 13670 BLOCK 2 LOTS 17 AND 18
Tuxedo Park	234 19 AV NE	PLAN 13670 BLOCK 2 LOT 13 PLAN 13670 BLOCK 2 LOT 13
Tuxedo Park	224A 19 AV NE	
Tuxedo Park	238 19 AV NW	PLAN 21290 BLOCK 17 LOTS 17 AND 18
Tuxedo Park	240 19 AV NW	PLAN 21290 BLOCK 17 LOTS 19 AND 20
Tuxedo Park	244 19 AV NW	PLAN 21290 BLOCK 17 LOTS 21 AND 22
Tuxedo Park	248 19 AV NW	PLAN 21290 BLOCK 17 LOTS 23 AND 24 PLAN 2129 O BLOCK 14 THAT PORTION OF LOT 31 WHICH LIES WEST OF THE EAST 12 FEET, EXCEPTING THEREOUT THAT PORTION DESCRIBED AS FOLLOWS: COMMENCING AT THE SOUTH WEST CORNER OF SAID LOT, THENCE EASTERLY ALONG A
		LINE DRAWN AT RIGHT ANGLES TO THE EASTERN BOUNDARY OF SAID LOT TO INTERSECTION WITH A LINE DRAWN PARALLEL WITH AND 12 FEET PERPENDICULARLY DISTANT WESTERLY FROM SAID EASTERN BOUNDARY, THENCE SOUTHERLY PARALLEL WITH SAID EASTERN BOUNDARY TO INTERSECTION WITH THE SOUTH WESTERLY BOUNDARY OF SAID LOT, THENCE NORTH
Tuxedo Park	251 19 AV NW	WESTERLY ALONG SAID SOUTH WESTERLY BOUNDARY TO THE POINT OF COMMENCEMENT
Tuxedo Park	214 19 AV NE	PLAN CALGARY 13670 BLOCK TWO (2) THAT PORTION OF LOT SEVEN (7) WHICH LIES EAST OF THE WESTERLY 0.25 METRES IN PERPENDICULAR WIDTH THROUGHOUT AND THE WEST HALF OF LOT EIGHT (8)
Tuxedo Park	201 20 AV NW	PLAN 2129 O BLOCK 17 THE EASTERLY 18 FEET 9 INCHES THROUGHOUT LOT 54 AND ALL OF LOT 55
Tuxedo Park	215 20 AV NW	PLAN 2129O BLOCK 17 LOT 48 AND THE WEST HALF OF LOT 49
Tuxedo Park	240 20 AV NW	PLAN 21290 BLOCK 22 LOT 20 AND THE EAST HALF OF LOT 21 PLAN CALGARY 21290 BLOCK TWENTY TWO (22) THE WEST HALF OF LOT TWENTY ONE (21) AND ALL OF LOT TWENTY TWO
Tuxedo Park	244 20 AV NW	(22)
Tuxedo Park	250 20 AV NW	PLAN 21290 BLOCK 22 LOTS 25 AND 26
Tuxedo Park	256 20 AV NW	PLAN 21290 BLOCK 22 LOTS 27 AND 28
	-1	PLAN 21290 BLOCK 17 LOTS 30 AND 31
Tuxedo Park	249 20 AV NW	PLAN 13670 BLOCK 2 LOT 23
Tuxedo Park	246 19 AV NE	PLAN 21290 BLOCK 27 LOT 14
Tuxedo Park	230 19 AV NW	
Tuxedo Park	258 20 AV NW	PLAN 21290 BLOCK 22 LOT 29
Tuxedo Park	209 19 AV NW	PLAN 21290 BLOCK 14 LOT 51
Tuxedo Park	224 19 AV NW	PLAN 21290 BLOCK 17 LOTS 12 AND 13
Tuxedo Park	214 20 AV NW	PLAN 21290 BLOCK 22 LOT 7
Tuxedo Park	234 20 AV NW	PLAN 21290 BLOCK 22 THE WEST HALF OF LOT 16 AND THE WHOLE OF LOT 17
Tuxedo Park	248 20 AV NW	PLAN 21290 BLOCK 22 LOT 24
Tuxedo Park	221 19 AV NW	PLAN 21290 BLOCK 14 LOT 45
Tuxedo Park	222 19 AV NE	PLAN 13670 BLOCK 2 LOT 11
Tuxedo Park	114 19 AV NE	PLAN 21290 BLOCK 18 LOT 15
Tuxedo Park	118 19 AV NE	PLAN 2129O BLOCK 18 THE WEST HALF OF LOT 12 AND THE WHOLE OF LOT 13
Tuxedo Park	239 20 AV NW	PLAN 21290 BLOCK 17 THE EAST HALF OF LOT 36 AND THE WHOLE OF LOT 37
Tuxedo Park	228 20 AV NW	PLAN 2010186 BLOCK 22 LOT 63 PLAN CALGARY 21290 BLOCK FOURTEEN (14) LOT THIRTY (30) AND THAT PORTION OF LOT THIRTY ONE (31) DESCRIBED AS
		FOLLOWS COMMENCING AT THE SOUTH WEST CORNER OF SAID LOT, THENCE EASTERLY ALONG A LINE DRAWN AT RIGHT ANGLES TO THE EASTERN BOUNDARY OF SAID LOT TO INTERSECTION WITH A LINE DRAWN PARALLEL WITH AND TWELVE (12) FEET PERPENDICULARLY DISTANT WESTERLY FROM THE SAID EASTERN BOUNDARY, THENCE SOUTHERLY PARALLEL WITH SAID EASTERN BOUNDARY TO INTERSECTION WITH THE SOUTH WESTERLY BOUNDARY OF SAID LOT; THENCE NORTH WESTERLY
Tuxedo Park	1912 2 ST NW	ALONG SAID SOUTH WESTERLY BOUNDARY TO THE POINT OF COMMENCEMENT
Tuxedo Park	241 20 AV NW	PLAN 21290 BLOCK 17 LOT 35 AND THE WEST HALF OF LOT 36
Tuxedo Park	248 19 AV NE	PLAN 13670 BLOCK 2 LOT 24
Tuxedo Park	225 20 AV NW	PLAN 21290 BLOCK 17 LOT 43
Tuxedo Park	238 20 AV NW	PLAN 21290 BLOCK 22 LOT 19
Tuxedo Park	243 19 AV NW	PLAN 21290 BLOCK 14 LOT 34
Tuxedo Park	210 19 AV NE	PLAN 13670 BLOCK 2 LOTS 4 AND 5 PLAN CALGARY 21290 BLOCK SEVENTEEN (17) LOT ONE (1) AND THE EASTERLY EIGHT (8) FEET FOUR (4) INCHES OF LOT TWO
Tuxedo Park	202 19 AV NW	(2)
Tuxedo Park	243 20 AV NW	PLAN 21290 BLOCK 17 THE EAST HALF OF LOT 33 AND ALL OF LOT 34

. .	E40 40 4VAVE	PLAN 470P BLOCK 45 LOT 16
Renfrew	510 10 AV NE	PLAN 470P BLOCK 44 LOTS 1 AND 2
Renfrew	540 9 AV NE	PLAN 470P BLOCK 52 LOT 9
Renfrew	624 9 AV NE	PLAN 470P BLOCK 44 LOT 32
Renfrew	523 10 AV NE	
Renfrew	526 10 AV NE	PLAN 470P BLOCK 45 LOT 8
Renfrew	524 10 AV NE	PLAN 470P BLOCK 45 LOT 9
Renfrew	538 10 AV NE	PLAN 470P BLOCK 45 LOT 3 AND EAST 12.5 FEET OF LOT 4
Renfrew	1014 4 ST NE	PLAN 470P BLOCK 44 LOTS 21 TO 24 INCLUSIVE EXCEPTING THEREOUT: A) THE NORTHERLY 50 FEET IN PERPENDICULAR WIDTH THROUGHOUT OF SAID LOTS B) THE SOUTHERLY 30 FEET IN PERPENDICULAR WIDTH THROUGHOUT OF SAID LOTS
Renfrew	508 9 AV NE	PLAN 470P BLOCK 44 LOTS 17 AND 18
inciniew .	300 3717 112	
Renfrew	514 9 AV NE	PLAN CALGARY 470P BLOCK FORTY FOUR (44) THAT PORTION OF LOT THIRTEEN (13) WHICH LIES TO THE WEST OF THE EASTERLY SIXTEEN (16) FEET EIGHT (8) INCHES THROUGHOUT THE SAID LOT THIRTEEN (13) AND ALL OF LOT FOURTEEN (14)
Renfrew	518 9 AV NE	PLAN 470P BLOCK 44 LOT 11 AND THE EAST 8 1/3 FEET OF LOT 12
Renfrew	602 9 AV NE	PLAN 470P BLOCK 52 LOTS 19 AND 20
Renfrew	530 9 AV NE	PLAN 470P BLOCK 44 LOT 6
Renfrew	614 9 AV NE	PLAN 470P BLOCK 52 LOT 14
Renfrew	626 9 AV NE	PLAN 470P BLOCK 52 LOT 8
Renfrew	1106 4 ST NE	PLAN CALGARY 470P BLOCK FORTY FIVE (45) THE SOUTHERLY THIRTY (30) FEET OF THE NORTHERLY SIXTY (60) FEET THROUGHOUT LOTS EIGHTEEN (18) AND NINETEEN (19) AND TWENTY (20)
Renfrew	1108 4 ST NE	PLAN CALGARY 470P BLOCK FORTY FIVE (45) THE NORTH THIRTY (30) FEET THROUGHOUT OF LOTS EIGHTEEN (18) NINETEEN (19) AND TWENTY (20)
Renfrew	628 9 AV NE	PLAN 470P BLOCK 52 LOT 7
Renfrew	620 9 AV NE	PLAN 470P BLOCK 52 LOT 11
Renfrew	622 9 AV NE	PLAN 470P BLOCK 52 LOT 10
Renfrew	516 9 AV NE	PLAN 470P BLOCK 44 THAT PORTION OF LOT 12 WHICH LIES TO THE WEST OF THE EASTERLY 8 FEET 4 INCHES THROUGHOUT THE SAID LOT 12 AND THE EASTERLY 16 FEET 8 INCHES OF LOT 13
Renfrew	511 10 AV NE	PLAN 470P BLOCK 44 LOT 26 AND THE WEST HALF OF LOT 27
Renfrew	525 10 AV NE	PLAN 470P BLOCK 44 LOT 33
Renfrew	1012 4 ST NE	PLAN 470P BLOCK 44 THE SOUTHERLY 30 FEET THROUGHOUT LOTS 21 TO 24
Renfrew	535 10 AV NE	PLAN 470P BLOCK 44 THE EAST 9 FEET THROUGHOUT OF LOT 37 ALL OF LOT 38 AND THE WEST 7 FEET OF LOT 39
Renfrew	515 10 AV NE	PLAN 470 P BLOCK 44 THE EAST HALF OF LOT 27 AND ALL OF LOT 28
Renfrew	528 9 AV NE	PLAN 470P BLOCK 44 LOT 7
Renfrew	502 9 AV NE	PLAN 470P BLOCK 44 LOTS 19 AND 20
Renfrew	632 9 AV NE	PLAN 470P BLOCK 52 LOT 5
Renfrew	630 9 AV NE	PLAN 470P BLOCK 52 LOT 6
Renfrew	612 9 AV NE	PLAN 470P BLOCK 52 LOT 15
Renfrew	636 9 AV NE	PLAN 470P BLOCK 52 LOTS 3 AND 4
Renfrew	501 10 AV NE	PLAN 1113689 BLOCK 44 LOT 41
Renfrew	512 9 AV NE	PLAN 470P BLOCK 44 LOTS 15 AND 16
Renfrew	610 9 AV NE	PLAN 470P BLOCK 52 LOT 16
Renfrew	532 9 AV NE	PLAN 470P BLOCK 44 THE WEST HALF OF LOT 4 AND THE WHOLE OF LOT 5
Renfrew	616 9 AV NE	PLAN 470P BLOCK 52 LOT 13
Renfrew	618 9 AV NE	PLAN 470P BLOCK 52 LOT 12
Renfrew	640 9 AV NE	PLAN 470P BLOCK 52 LOTS 1 AND 2
Renfrew	1016 4 ST NE	PLAN 1113689 BLOCK 44 LOT 42
Renfrew	608 9 AV NE	PLAN 470P BLOCK 52 LOT 17
Renfrew	606 9 AV NE	PLAN 470P BLOCK 52 LOT 18
Tuxedo Park	250 19 AV NW	PLAN 21290 BLOCK 17 LOTS 25 AND 26
Tuxedo Park	136 19 AV NE	PLAN 21290 BLOCK 18 LOTS 3 AND 4
Tuxedo Park	234 19 AV NW	PLAN 21290 BLOCK 17 LOT 16
Tuxedo Park	244 19 AV NE	PLAN 13670 BLOCK 2 LOTS 21 AND 22
Tuxedo Park	218 19 AV NW	PLAN 21290 BLOCK 17 THE WEST HALF OF LOT 8 AND ALL OF LOT 9

Tuxedo Park	247 20 AV NW	PLAN 21290 BLOCK 17 LOT 32 AND THE WEST HALF OF LOT 33
		PLAN 21290 BLOCK 17 LOT 42
Tuxedo Park	227 20 AV NW	PLAN 21290 BLOCK 22 LOT 23
Tuxedo Park	246 20 AV NW	PENAZIZIO BEGGN ZZ EGI ZZ
Tuxedo Park	255 20 AV NW	PLAN CALGARY 2129O BLOCK SEVENTEEN (17) THE EAST HALF OF LOT TWENTY EIGHT (28) AND ALL OF LOT TWENTY NINE (29)
Tuxedo Park	218 20 AV NW	PLAN 21290 BLOCK 22 LOT 9
Tuxedo Park	220 19 AV NE	PLAN 13670 BLOCK 2 LOT 10
Tuxedo Park	201 19 AV NW	PLAN 21290 BLOCK 14 THE EAST HALF OF LOT 54 AND THE WHOLE OF LOT 55
Tuxedo Park	205 19 AV NW	PLAN 21290 BLOCK 14 LOT 53 AND THE WEST HALF OF LOT 54
Tuxedo Park	227 19 AV NW	PLAN 21290 BLOCK 14 LOT 42
Tuxedo Park	233 19 AV NW	PLAN 21290 BLOCK 14 THE EAST 1/2 OF LOT 38 AND ALL OF LOT 39
Tuxedo Park	230 19 AV NE	PLAN 13670 BLOCK 2 LOTS 15 AND 16
Tuxedo Park	224 19 AV NE	PLAN 13670 BLOCK 2 LOT 12
Tuxedo Park	206 20 AV NW	PLAN 21290 BLOCK 22 LOT 3
Tuxedo Park	208 20 AV NW	PLAN 21290 BLOCK 22 LOT 4
TUXEGO FAIR	200 20 AV NV	PLAN 13670 BLOCK TWO (2) LOT SIX (6) AND THE WESTERLY 0.25 METRES IN PERPENDICULAR WIDTH THROUGHOUT LOT
Tuxedo Park	212 19 AV NE	SEVEN (7)
		PLAN CALGARY 21290 BLOCK SEVENTEEN (17) THAT PORTION OF LOT TWO (2) WHICH LIES TO THE WEST OF THE EASTERLY
	204 40 87/884/	EIGHT (8) FEET FOUR (4) INCHES THEREOF, AND THAT PORTION OF LOT THREE (3) WHICH LIES TO THE EAST OF THE WESTERLY EIGHT (8) FEET FOUR (4) INCHES THEREOF
Tuxedo Park	204 19 AV NW	PLAN 21290 BLOCK 17 THE WESTERLY 8 FEET 4 INCHES OF LOT 3 AND ALL OF LOT 4
Tuxedo Park	206 19 AV NW	PLAN 21290 BLOCK 17 LOTS 5 AND 6
Tuxedo Park	210 19 AV NW	PLAN 21290 BLOCK 17 LOTS 37 AND 6
Tuxedo Park	217 19 AV NW	PLAN CALGARY 21290 BLOCK SEVENTEEN (17) LOT SEVEN (7) AND THE EAST HALF OF LOT EIGHT (8)
Tuxedo Park	216 19 AV NW	
Tuxedo Park	223 20 AV NW	PLAN 21290 BLOCK 17 LOTS 44 AND 45
Tuxedo Park	210 20 AV NW	PLAN 21290 BLOCK 22 LOT 5
Tuxedo Park	212 20 AV NW	
Tuxedo Park	216 20 AV NW	PLAN 21290 BLOCK 22 LOT 8
Tuxedo Park	220 20 AV NW	PLAN 21290 BLOCK 22 LOT 10
Tuxedo Park	222 20 AV NW	PLAN 21290 BLOCK 22 LOT 11 PLAN 21290 BLOCK 17 THE EAST HALF OF LOT 52, ALL OF LOT 53 AND THAT PORTION OF LOT 54 WHICH LIES WEST OF THE
Tuxedo Park	205 20 AV NW	EAST 18 FEET 9 INCHES THEREOF
Tuxedo Park	209 20 AV NW	PLAN 21290 BLOCK 17 LOT 51 AND THE WEST HALF OF LOT 52
Tuxedo Park	213 20 AV NW	PLAN 21290 BLOCK (17) THE EAST HALF OF LOT (49) AND ALL OF LOT (50)
Tuxedo Park	240 19 AV NE	PLAN 13670 BLOCK 2 LOT 20
Tuxedo Park	241 19 AV NW	PLAN 21290 BLOCK 14 LOT 35
Tuxedo Park	239 19 AV NW	PLAN 21290 BLOCK 14 LOT 36
Tuxedo Park	257 20 AV NW	PLAN 21290 BLOCK 17 LOT 27 AND THE WEST HALF OF LOT 28
Tuxedo Park	224 20 AV NW	PLAN CALGARY 21290 BLOCK TWENTY TWO (22) LOT TWELVE (12) AND THE EAST HALF OF LOT THIRTEEN (13)
Tuxedo Park	128 19 AV NE	PLAN CALGARY 21290 BLOCK EIGHTEEN (18) THE WEST HALF OF LOT SEVEN (7) AND ALL OF LOT EIGHT (8)
Tuxedo Park	250 19 AV NE	PLAN 13670 BLOCK 2 LOT 25
Tuxedo Park	247 19 AV NW	PLAN 21290 BLOCK 14 THE EAST 12 FEET OF LOT 31 AND ALL OF LOT 32
Tuxedo Park	218 19 AV NE	PLAN 13670 BLOCK 2 THE EAST HALF OF LOT 8 AND ALL OF LOT 9
Tuxedo Park	130 19 AV NE	PLAN 21290 BLOCK 18 LOTS 6 AND THE EAST HALF OF LOT 7
Tuxedo Park	229 20 AV NW	PLAN 21290 BLOCK 17 LOT 41
Tuxedo Park	2103 1 ST NW	PLAN 21290 BLOCK 22 LOT 1
	202 19 AV NE	PLAN 13670 BLOCK 2 LOTS 1 TO 3 INCLUSIVE
Tuxedo Park		PLAN 21290 BLOCK 18 LOT 14
Tuxedo Park	116 19 AV NE	PLAN 21290 BLOCK 17 LOT 11
Tuxedo Park	222 19 AV NW	PLAN 21290 BLOCK 17 LOT 10 PLAN 21290 BLOCK 17 LOT 10
Tuxedo Park	220 19 AV NW	PLAN CALGARY 21290 BLOCK SEVENTEEN (17) THE EAST HALF OF LOT THIRTY NINE (39) AND ALL OF LOT FORTY (40)
Tuxedo Park	231 20 AV NW	
Tuxedo Park	235 20 AV NW	PLAN 2129O BLOCK 17 LOT 38 AND THE WEST HALF OF LOT 39
Tuxedo Park	202 20 AV NW	PLAN 21290 BLOCK 22 LOT 2

Tuxedo Park	219 20 AV NW	PLAN 21290 BLOCK 17 LOT 46
Tuxedo Park	217 20 AV NW	PLAN 21290 BLOCK 17 LOTS 47
Tuxedo Park	207 19 AV NW	PLAN 21290 BLOCK 14 LOT 52
Tuxedo Park	211 19 AV NW	PLAN 21290 BLOCK 14 LOTS 49 AND 50
Tuxedo Park	225 19 AV NW	PLAN 21290 BLOCK 14 LOTS 43 AND 44
Tuxedo Park	229 19 AV NW	PLAN 21290 BLOCK 14 LOT 41
Tuxedo Park	237 19 AV NW	PLAN CALGARY 21290 BLOCK 14 (14) LOT THIRTY SEVEN (37) AND THE WEST HALF OF LOT THIRTY EIGHT (38)
Tuxedo Park	122 19 AV NE	PLAN CALGARY 21290 BLOCK EIGHTEEN (18) THAT PORTION OF LOT ELEVEN (11) WHICH LIES TO THE WEST OF THE EASTERLY SIX AND TWENTY FIVE HUNDREDTHS (6.25) FEET THROUGHOUT, AND THE EAST HALF OF LOT TWELVE (12)
Tuxedo Park	228 19 AV NE	PLAN 13670 BLOCK 2 LOT 14
Tuxedo Park	245 19 AV NW	PLAN 21290 BLOCK 14 LOT 33
Tuxedo Park	236 20 AV NW	PLAN 21290 BLOCK 22 LOT 18
Tuxedo Park	238 19 AV NE	PLAN 13670 BLOCK 2 LOT 19
Tuxedo Park	219 19 AV NW	PLAN 21290 BLOCK 14 LOT 46
Tuxedo Park	230 20 AV NW	PLAN 2010186 BLOCK 22 LOT 64
Tuxedo Park	2005 1 ST NE	CONDOMINIUM PLAN 2010639 UNIT 2
Tuxedo Park	2007 1 ST NE	CONDOMINIUM PLAN 2010639 UNIT 3
Tuxedo Park	2009 1 ST NE	CONDOMINIUM PLAN 2010639 UNIT 4
Tuxedo Park	2003 1 ST NE	CONDOMINIUM PLAN 2010639 UNIT 1
Tuxedo Park	#3 124 19 AV NE	CONDOMINIUM PLAN 9211425 UNIT 3
Tuxedo Park	#1 124 19 AV NE	CONDOMINIUM PLAN 9211425 UNIT 1
Tuxedo Park	#2 124 19 AV NE	CONDOMINIUM PLAN 9211425 UNIT 2
Tuxedo Park	#5 124 19 AV NE	CONDOMINIUM PLAN 9211425 UNIT 5
Tuxedo Park	#4 124 19 AV NE	CONDOMINIUM PLAN 9211425 UNIT 4

Object: North Hill communities heritage Guidelines affecting on our property.

We received a letter regarding the north Hill communities heritage guidelines recently. we are extremely worried with the content and the damage that the heritages guidelines may cause to our property which is already affected by Enmax restrictions. We were about to file our plan and it all fell apart.

Our property located on 1311 3 ST NW is our investment for life. We chose this house to accommodate my wife low vision handicap and for her incapacity to drive. We rented the house for around 7 years and we bought it when it was for sale 6 years ago.

Before the purchase, we knew the property needs renovation, it has 37.5 ft wide. We contacted Enmax regarding the power line passing near this property. We purchased the property because even with Enmax clearance, we still have the option to add a third level to compensate the space lost on the second level (Same idea as the house facing our parcel:1312 3 ST NW Calgary).

After the purchase, we started to save money by working hard and depriving sometimes even our health. All members of the family contributed to design our dream house. we put all our hearts, efforts and We spent lot of time to collect ideas and adapt them to our dream house. We also contacted the city building permit department many times regarding building code. During this process, each of our 3 kids has already chosen his room. At the end of the tunnel, we heart about this project which maybe destroying our dream.

My parcel is RC2. It has only 37.5 ft Wide. To measure the specificity of our parcel, in case of a partial damage on our actual house, we can't even renovate to existing because of Enmax restrictions. We fill, in case of redevelopment, the combination of Enmax restrictions and the heritage guidelines may have a negative impact on our parcel particularity if we can't add a third level. With out a third level, we can't have enough rooms to fit our family.

We called many times the city to get the exact impact on our parcel, we still didn't get the answer.

In conclusion, because of the specific conditions of our parcel, we are requesting your help to exempt our parcel from the heritage guidelines or by making the necessary corrections.

Thank you

Djebbar Benmoumene

Djouher Mouhoub

1311 3 ST NW Calgary T2M 2x7





Calgary

PUBLIC SUBMISSION FORM

Please use this form to send your comments relating to an upcoming Council or Committee matter, or to request to speak on an upcoming public hearing item.

In accordance with sections 43 through 45 of <u>Procedure Bylaw 35M2017</u>, the information provided **may be included** in the written record for Council and Council Committee meetings which are publicly available through <u>www.calgary.ca/ph</u>. Comments that are disrespectful or do not contain required information may not be included.

FREEDOM OF INFORMATION AND PROTECTION OF PRIVACY ACT

Personal information provided in submissions relating to matters before Council or Council Committees is collected under the authority of Bylaw 35M2017 and Section 33(c) of the *Freedom of Information and Protection of Privacy (FOIP) Act* of Alberta, and/or the Municipal Government Act (MGA) Section 636, for the purpose of receiving public participation in municipal decision-making and scheduling speakers for Council or Council Committee meetings. **Your name and comments will be made publicly available in the Council agenda.** If you have questions regarding the collection and use of your personal information, please contact City Clerk's Legislative Coordinator at 403-268-5861, or City Clerk's Office, 700 Macleod Trail S.E., P.O. Box 2100, Postal Station 'M' 8007, Calgary, Alberta, T2P 2M5.

Please note that your name and comments will be made publicly available in the Council agenda. Your e-mail address will not be included in the public record.

I have read and understand the above statement.

ENDORSEMENT STATEMENT ON ANTI-RACISM, EQUITY, DIVERSITY AND INCLUSION

The purpose of The City of Calgary is to make life better every day. To fully realize our purpose, we are committed to addressing racism and other forms of discrimination within our programs, policies, and services and eliminating barriers that impact the lives of Indigenous, Racialized, and other marginalized people. It is expected that participants will behave respectfully and treat everyone with dignity and respect to allow for conversations free from bias and prejudice.

I have read and understand the above statement.

First name (required)	Tim
Last name (required)	Edwards
Are you speaking on behalf of a group or Community Association? (required)	No
What is the group that you represent?	



What do you wish to do? (required)	Submit a comment	
How do you wish to attend?		
You may bring a support person should you require language or translator services. Do you plan on bringing a support person?		
What meeting do you wish to attend or speak to? (required)	Council	
Date of meeting (required)	Dec 6, 2022	
What agenda item do you wish to comme	ent on? (Refer to the Council or Committee agenda published here.)	
(required - max 75 characters)	Heritage Guidelines and amendments to Bylaws - Concern	
Are you in favour or opposition of the issue? (required)	In opposition	
If you are submitting a comment or wish to bring a presentation or any additional materials to Council, please insert below. Maximum of 15 MB per submission (5 attachments, 3 MB per pdf document, image, video) If you have additional files to attach, email them to publicsubmissions@calgary.ca		
Comments - please refrain from providing personal information in this field (maximum 2500 characters)		

Tim Edwards 312 & 314 13 Ave NW Calgary, Alberta T2M 0E7

November 29, 2022

Re: <u>Crescent Heights Heritage Guidelines</u>

I am writing to express my concern regarding amendments to the Land Use Bylaws 1P2007 affecting Crescent Heights Community. My concern is the arbitrary designation of homes being subset into "Heritage Guideline Areas" and by "re-zoning" those homes with 'preferred character' out of the Bylaws is inequitable. Bylaws should apply equally to all within a neighbouhood.

Although I support Heritage guidelines and encourage 'character' architecture in these communities, I feel it is inequitable to penalize those of us who have invested into the character of this community by adding/forcing "discretionary" elements and process that will add time to the permitting process and in many ways add cost in time, materials, finishes, space and other costs. Bylaws should be applied equally to all members of the community, not just those that currently have heritage 'looking' homes....or happen to own one in these areas.

If the City wants to encourage Heritage Guidelines, I would prefer that they incent design elements through reduced property tax rates for old and new homes that could apply for that support.

I was born and raised in an 'inner city' community of Calgary and moved into the community of Crescent Heights in 2000. I currently own two homes situated on 4 ½ lots at the corner of 2a and 13 Ave NW (in the middle of the NW quadrant being designate to follow these guidelines). I bought one property in 2003 and added the adjacent property in 2018 based upon its long-term potential for redevelopment. One house I redeveloped in 2016. The other was 'cleaned up' for a rental property until I can generate funds to develop a more effective and better use concept

I am invested and impacted by these Guidelines, Bylaws and the permitting processes for this area. I invested into this area enjoying the character and the value of higher density living in the inner city.

I hope the City Council will reject the proposed changes to the Bylaws that would allow City bureaucrats to arbitrarily influence design that they prefer and leave the design of homes to the market and community.

Sincerely,

Tim Edwards (403) 606-9303 / tim.edwards555@gmail.com



Please use this form to send your comments relating to an upcoming Council or Committee matter, or to request to speak on an upcoming public hearing item.

In accordance with sections 43 through 45 of <u>Procedure Bylaw 35M2017</u>, the information provided may be included in the written record for Council and Council Committee meetings which are publicly available through <u>www.calgary.ca/ph</u>. Comments that are disrespectful or do not contain required information may not be included.

FREEDOM OF INFORMATION AND PROTECTION OF PRIVACY ACT

Personal information provided in submissions relating to matters before Council or Council Committees is collected under the authority of Bylaw 35M2017 and Section 33(c) of the *Freedom of Information and Protection of Privacy (FOIP) Act* of Alberta, and/or the Municipal Government Act (MGA) Section 636, for the purpose of receiving public participation in municipal decision-making and scheduling speakers for Council or Council Committee meetings. **Your name and comments will be made publicly available in the Council agenda.** If you have questions regarding the collection and use of your personal information, please contact City Clerk's Legislative Coordinator at 403-268-5861, or City Clerk's Office, 700 Macleod Trail S.E., P.O. Box 2100, Postal Station 'M' 8007, Calgary, Alberta, T2P 2M5.

Please note that your name and comments will be made publicly available in the Council agenda. Your e-mail address will not be included in the public record.

I have read and understand the above statement.

ENDORSEMENT STATEMENT ON ANTI-RACISM, EQUITY, DIVERSITY AND INCLUSION

The purpose of The City of Calgary is to make life better every day. To fully realize our purpose, we are committed to addressing racism and other forms of discrimination within our programs, policies, and services and eliminating barriers that impact the lives of Indigenous, Racialized, and other marginalized people. It is expected that participants will behave respectfully and treat everyone with dignity and respect to allow for conversations free from bias and prejudice.

I have read and understand the above statement.

First name (required)	Nicolas
Last name (required)	Wong
Are you speaking on behalf of a group or Community Association? (required)	No
What is the group that you represent?	



What do you wish to do? (required)	Submit a comment
How do you wish to attend?	
You may bring a support person should you require language or translator services. Do you plan on bringing a support person?	
What meeting do you wish to attend or speak to? (required)	Council
Date of meeting (required)	Dec 6, 2022
What agenda item do you wish to comme	ent on? (Refer to the Council or Committee agenda published here.)
(required - max 75 characters)	Council Meeting - Combined
Are you in favour or opposition of the issue? (required)	In opposition
	to bring a presentation or any additional materials to Council, please insert below. cachments, 3 MB per pdf document, image, video) il them to publicsubmissions@calgary.ca
Comments - please refrain from providing personal information in this field (maximum 2500 characters)	Please consider how this bylaw will negatively affect the designated home owners, communities, and the city as a whole. The growth and development of this vibrant city will be lost to the 1945 era.

Additional Comments and Questions:

- 1. Why are Heritage Guidelines applies to only North hill Communities? Also why are homes constructed prior to 1945 targeted in comparison to other homes built in historic communities (ie: Sunny Side, Hill Hurst, Inglewood, Bridgeland) are unaffected?
- 2. There are heritage homes located all across the city, why does the Heritage Guidelines target areas only in the NW and not in other quadrants of the city?
- 3. How were homes being selected as part of the Heritage Guidelines and based what criteria?

 My home does not conform to the Heritage guidelines as it was rebuilt and completed in 2021 located in Mount Pleasant. How and why is my home still considered a "Heritage Home"?
- 4. The homes all along the "Crescent Road NW" are unaffected and these homes were built prior to 1945. Why are these houses exempt from the "Heritage Guidelines"?
- 5. With adherence to the Heritage Guidelines within the North Hill Communities, how will it promote growth and revitalization within the city (short and long term)? If anything the homes selected to be part of this new 'bylaw' will be singled out and would deter potential home buyers and builders interest to buy and rebuild based on constrictive guidelines.

Calgary (5)

PUBLIC SUBMISSION FORM

Please use this form to send your comments relating to an upcoming Council or Committee matter, or to request to speak on an upcoming public hearing item.

In accordance with sections 43 through 45 of <u>Procedure Bylaw 35M2017</u>, the information provided may be included in the written record for Council and Council Committee meetings which are publicly available through <u>www.calgary.ca/ph</u>. Comments that are disrespectful or do not contain required information may not be included.

FREEDOM OF INFORMATION AND PROTECTION OF PRIVACY ACT

Personal information provided in submissions relating to matters before Council or Council Committees is collected under the authority of Bylaw 35M2017 and Section 33(c) of the *Freedom of Information and Protection of Privacy (FOIP) Act* of Alberta, and/or the Municipal Government Act (MGA) Section 636, for the purpose of receiving public participation in municipal decision-making and scheduling speakers for Council or Council Committee meetings. **Your name and comments will be made publicly available in the Council agenda.** If you have questions regarding the collection and use of your personal information, please contact City Clerk's Legislative Coordinator at 403-268-5861, or City Clerk's Office, 700 Macleod Trail S.E., P.O. Box 2100, Postal Station 'M' 8007, Calgary, Alberta, T2P 2M5.

Please note that your name and comments will be made publicly available in the Council agenda. Your e-mail address will not be included in the public record.

I have read and understand the above statement.

ENDORSEMENT STATEMENT ON ANTI-RACISM, EQUITY, DIVERSITY AND INCLUSION

The purpose of The City of Calgary is to make life better every day. To fully realize our purpose, we are committed to addressing racism and other forms of discrimination within our programs, policies, and services and eliminating barriers that impact the lives of Indigenous, Racialized, and other marginalized people. It is expected that participants will behave respectfully and treat everyone with dignity and respect to allow for conversations free from bias and prejudice.

I have read and understand the above statement.

First name (required)	Krista
Last name (required)	Beavis
Are you speaking on behalf of a group or Community Association? (required)	No
What is the group that you represent?	



What do you wish to do? (required)	Submit a comment
How do you wish to attend?	
You may bring a support person should you require language or translator services. Do you plan on bringing a support person?	
What meeting do you wish to attend or speak to? (required)	Council
Date of meeting (required)	Dec 6, 2022
What agenda item do you wish to comme	ent on? (Refer to the Council or Committee agenda published here.)
(required - max 75 characters)	Prop amend's to Land Use Bylaw 1P2007 to support Heritage Guidelines
Are you in favour or opposition of the issue? (required)	In favour

If you are submitting a comment or wish to bring a presentation or any additional materials to Council, please insert below. Maximum of 15 MB per submission (5 attachments, 3 MB per pdf document, image, video) If you have additional files to attach, email them to publicsubmissions@calgary.ca

In general I support changes to the bylaw to support implementation of Heritage Guidelines, in this case to the North Hill Communities Local Area Plan. I support changes that will help to maintain the look, feel and history of my heritage community of Crescent Heights. My lot is included in the list of parcels subject to the Heritage Guidelines Area Land Use Bylaw, and I only wish these change were made a couple of years ago to save the heritage home next door and prevent the current development which is a 3-storey townhouse that does not improve upon the look and feel of the street.

Comments - please refrain from providing personal information in this field (maximum 2500 characters)

I do wish the guidelines went a bit further, and used "must" or "should" more frequently, or completely replaced the "encouraged" statements. In my experience working for a regulatory body, encouragement does little to change behaviour, and only requirements achieve the desired outcome.

I also object to the images in Schedule C. In my opinion, they do not represent the Heritage Guidelines working group's intention as described in the text of the document.

I support the use of "discretionary" rather than "contextual" for development applications, and hope this will discourage developers from changing the overall look and feel of the neighbourhood, as has been done to date.

I would like to see a review period added to the document, indicating the guidelines will be reviewed at some set frequency to ensure they are achieving the desired result.



Please use this form to send your comments relating to an upcoming Council or Committee matter, or to request to speak on an upcoming public hearing item.

In accordance with sections 43 through 45 of <u>Procedure Bylaw 35M2017</u>, the information provided **may be included** in the written record for Council and Council Committee meetings which are publicly available through <u>www.calgary.ca/ph</u>. Comments that are disrespectful or do not contain required information may not be included.

FREEDOM OF INFORMATION AND PROTECTION OF PRIVACY ACT

Personal information provided in submissions relating to matters before Council or Council Committees is collected under the authority of Bylaw 35M2017 and Section 33(c) of the *Freedom of Information and Protection of Privacy (FOIP) Act* of Alberta, and/or the Municipal Government Act (MGA) Section 636, for the purpose of receiving public participation in municipal decision-making and scheduling speakers for Council or Council Committee meetings. **Your name and comments will be made publicly available in the Council agenda.** If you have questions regarding the collection and use of your personal information, please contact City Clerk's Legislative Coordinator at 403-268-5861, or City Clerk's Office, 700 Macleod Trail S.E., P.O. Box 2100, Postal Station 'M' 8007, Calgary, Alberta, T2P 2M5.

Please note that your name and comments will be made publicly available in the Council agenda. Your e-mail address will not be included in the public record.

I have read and understand the above statement.

ENDORSEMENT STATEMENT ON ANTI-RACISM, EQUITY, DIVERSITY AND INCLUSION

The purpose of The City of Calgary is to make life better every day. To fully realize our purpose, we are committed to addressing racism and other forms of discrimination within our programs, policies, and services and eliminating barriers that impact the lives of Indigenous, Racialized, and other marginalized people. It is expected that participants will behave respectfully and treat everyone with dignity and respect to allow for conversations free from bias and prejudice.

I have read and understand the above statement.

First name (required)	Isabelle
Last name (required)	Jankovic
Are you speaking on behalf of a group or Community Association? (required)	Yes
What is the group that you represent?	Crescent Heights Community Association Planning Committee



What do you wish to do? (required)	Submit a comment	
How do you wish to attend?		
You may bring a support person should you require language or translator services. Do you plan on bringing a support person?		
What meeting do you wish to attend or speak to? (required)	Council	
Date of meeting (required)	Dec 6, 2022	
What agenda item do you wish to comme	ent on? (Refer to the Council or Committee agenda published here.)	
(required - max 75 characters)	Heritage Guideline Public Hearing - Agenda is not posted as 9:15 am Nov 29	
Are you in favour or opposition of the issue? (required)	In favour	
If you are submitting a comment or wish to bring a presentation or any additional materials to Council, please insert below. Maximum of 15 MB per submission (5 attachments, 3 MB per pdf document, image, video) If you have additional files to attach, email them to publicsubmissions@calgary.ca		
Comments - please refrain from providing personal information in this field (maximum 2500 characters)		

IPC2022 – 1045 Heritage Guidelines Public Hearing, 6 Dec 2022

To City Council:

My name is Isabelle Jankovic. I am writing on behalf of the Crescent Heights Community Association (CHCA) Planning Committee and I was a member of the Heritage Guidelines working committee. First, I would like to thank Troy Gonzalez and Ian Harper and their team for all the work that they have done over the past few years. This is the first heritage guideline document for Calgary and it has taken a lot of work to get to where we are today. Over the past two years the heritage planners have been reviewing discretionary development applications in the heritage guideline areas and working with developers resulting in developments that better fit the streetscape and the intent of the proposed guidelines.

The CHCA Planning Committee considers these guidelines to be the strongest support for conserving our heritage community that we have had for many years. Except for Guidelines 9 and 11, we support the wording of the heritage guidelines and the land use bylaw amendments which will ensure all new development in heritage guideline areas will be discretionary development permits.

Currently there are two versions of the proposed Heritage Guidelines. Excerpts from website version posted on 20 Sept 2022 are shown in Figures 3-5. The full version Is found at https://engage.calgary.ca/NHCheritageguidelines.. The website version was the one the public viewed and commented on. Our only issue with the illustrations is that there are no three storey developments. In the IPC2022-1045 version that will replace Section 2.6.2 of the North Hills Communities Local Area Plan (NHCLAP), the wording of the numbered guidelines is the same but the illustrations have been replaced by Schedule C. According to Troy Gonzalez, the illustrations were changed so that they were similar in style as those in the NHCLAP.



We do not support the illustrations in Schedule C (Figures 1 & 2) or the related illustrations on pages 4, 6 and 7 of the Implementation Guide (Figures 6-8). Our major concern is that developers, City planners and other users will focus in on these two new developments shown at the bottom of Figure 1 and Figure 1A as an acceptable interpretation of the guidelines.

The two new developments in Figure 1A are multi family and single family. Overall, the heaviness of the two developments overwhelms the heritage assets and do not reflect the rhythm of the streetscape which is the intent of the guidelines. Both new developments are similar in style: three storeys with the third storey set back, front third floor balconies, heavy looking finishes on

Figure 1A Enlarged Streetscape from Schedule C




the first and second storeys with a change of finishes on the third storey. From the street, the most prominent roof line is at the second storey which is a flat horizontal line. The pitched roof on the third storey is set back so it becomes secondary. This is the same principal used on commercial buildings to hide mechanical equipment on top of the building.


If the illustration in Figure 1A is an interpretation of the heritage guidelines for larger developments, then the wording is not strong enough. Guidelines 9 and 11 both offer 3 options and developments only need to comply with one option when all three options are required. Both developments are better suited to locations outside the heritage guideline areas.



In the other two illustrations in Schedule C, it is hard to discern if these are new developments or heritage assets. They are also in the Implementation Guide (Figure 6). In the website version (top of Figure 5), these three developments are also included and clearly identified as a heritage assets with a major renovation in the centre. It has never been the intent of the Heritage Guidelines that new developments copy or replicate heritage assets. The CHCA Planning Committee has always encouraged new and innovative design that fits the streetscape. We have many fine examples in the community of new developments with a contemporary look that reflect and respect the heritage character of our community.













We feel **very strongly** that any illustration or photograph in the Heritage Guidelines and the Implementation Guide clearly support the words. They are not just pretty pictures and people use the illustrations in planning documents to support their applications.

These guidelines were developed specifically for the North Hill Communities. The NHCLAP Heritage Guidelines are the first and will become the blueprint and set a precedent for future heritage guidelines as new Local Area Plans are developed. It is important to get this one right.

We do not want to delay passing the heritage guidelines and land use bylaw amendments for the sake of a few illustrations. Therefore, we propose three changes:

- 1. We propose an amendment that Schedule C be removed and replaced by more appropriate illustrations by a future date determined today by Council and Administration.
- 2. In Guideline Sentences 9b and 11b, we propose changing "or" at the end of both sentences to "and".
 - 9. Where new development is larger than nearby **heritage assets**, the visual impact of upper storeys of buildings should be reduced by employing design measures such as:
 - a. The use of compound roofs (e.g., cross-gabled) to hide the upper storey;
 - b. Shifting massing away from smaller-scale buildings; or, and
 - c. Reduced building massing on upper storeys.
 - 11. Buildings with a front façade width exceeding 12 metres or a height exceeding two storeys are encouraged to mitigate their visual impact through variations in:
 - a. massing;
 - b. rooflines; or, and
 - c. materials.
- 3. To ensure that the Heritage Guidelines are working as intended, we propose that all development permit applications in the heritage guideline areas to be reviewed and monitored for the next 2 years and Administration to report back to the communities and Council in Q1 of 2025 with a report and recommendations for any amendments required. Depending on when the new residential land use bylaws are introduced and passed, this should allow enough time to assess how they will affect new developments in heritage guideline areas.

Thank you for your time.

Isabelle Jankovic

for the Crescent Heights Community Association Planning Committee