Background and Planning Evaluation

Background and Site Context

This large 1.20 hectare parcel is located in the community of Wildwood and is currently developed with a single detached dwelling. The subject site is accessed from a private road that is off Edworthy Park. The private road provides access to an additional two residential parcels.

The subject parcel is currently designated DC District (<u>Bylaw 58Z91</u>) which provides direction to follow the R-1 Residential Single-Detached District, as per Land Use Bylaw 2P80. The purpose of the existing DC District is to allow for residential development in the form of only a single detached residence.

A development permit to accommodate a suite has not been submitted at this time.

Community Peak Population Table

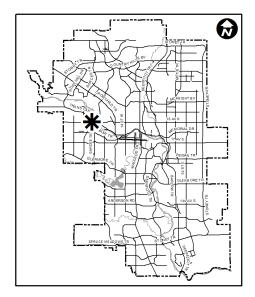
As identified below, the community of Wildwood reached its peak population in 1968, and the population has decreased.

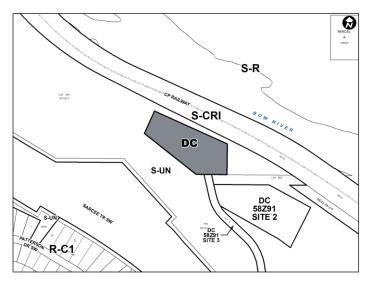
Wildwood	
Peak Population Year	1968
Peak Population	4,294
2019 Current Population	2,709
Difference in Population (Number)	-1,585
Difference in Population (Percent)	-36.9%

Source: The City of Calgary 2019 Civic Census

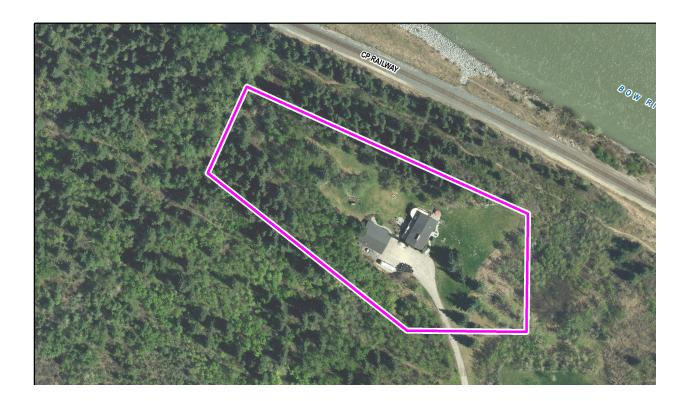
Additional demographic and socio-economic information may be obtained online through the Wildwood Community Profile.

Location Maps









Previous Council Direction

None.

Planning Evaluation

Land Use

The existing DC District is based on the R-1 District of Land Use Bylaw 2P80, which does not allow for a secondary suite and requires a minimum lot area. This land use amendment application proposes a new DC District based on the R-C1s District of Bylaw 1P2007 with the minimum lot area.

The proposed DC District includes rule (Section 8) that allows the Development Authority to relax Section 6 of the DC. Section 6 incorporates the rules of the base district in Bylaw 1P2007 where the DC does not provide for specific regulation. In a standard district, many of these rules can be relaxed if they meet the test for relaxation of Bylaw 1P2007. The intent of this DC rule is to ensure that rules regulating aspects of development that are not specifically regulated by the DC can also be relaxed in the same way that they would be in a standard district.

Development and Site Design

The rules of the proposed DC District and the R-C1s District will provide guidance for development on this site.

Transportation

The site is accessed via a private road through Edworthy Park which provides access to three parcels. The subject parcel has adequate parking to accommodate both the existing single detached dwelling and a potential secondary suite.

Environmental Site Considerations

No environmental concerns were identified.

Utilities and Servicing

Administration supports a land use amendment to accommodate a secondary suite on this parcel but will not support subdivision on this site at this time due to current servicing limitations.

Legislation and Policy

South Saskatchewan Regional Plan (2014)

The recommendation by Administration in this report has considered and is aligned with the policy direction of the <u>South Saskatchewan Regional Plan</u> which directs population growth in the region to Cities and Towns and promotes the efficient use of land.

Interim Growth Plan (2018)

The recommendation aligns with the policy direction of the Calgary Metropolitan Region Board's <u>Interim Growth Plan</u> (IGP). The proposed land use amendment builds on the principles of the IGP by means of promoting efficient use of land, regional infrastructure, and establishing strong, sustainable communities.

Municipal Development Plan (Statutory – 2009)

The subject parcel is located within the Established – Developed Residential as identified on Map 1: Urban Structure in the <u>Municipal Development Plan</u> (MDP). The proposal conforms to the relevant policies of the MDP, including policy 2.2.5.a, encourage growth and change in low-density neighbourhoods through development and redevelopment that is similar in scale and built form and increases the mix of housing types such as accessory suites (secondary suites).

There is no local policy plan for the subject site.

Climate Resilience Strategy (2018)

This application does not include any specific actions that address objectives of the <u>Climate Resilience Strategy</u>. Further opportunities to align development of this site with applicable climate resilience strategies may be explored and encouraged at subsequent development approval stages.