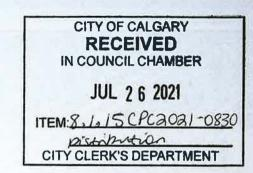


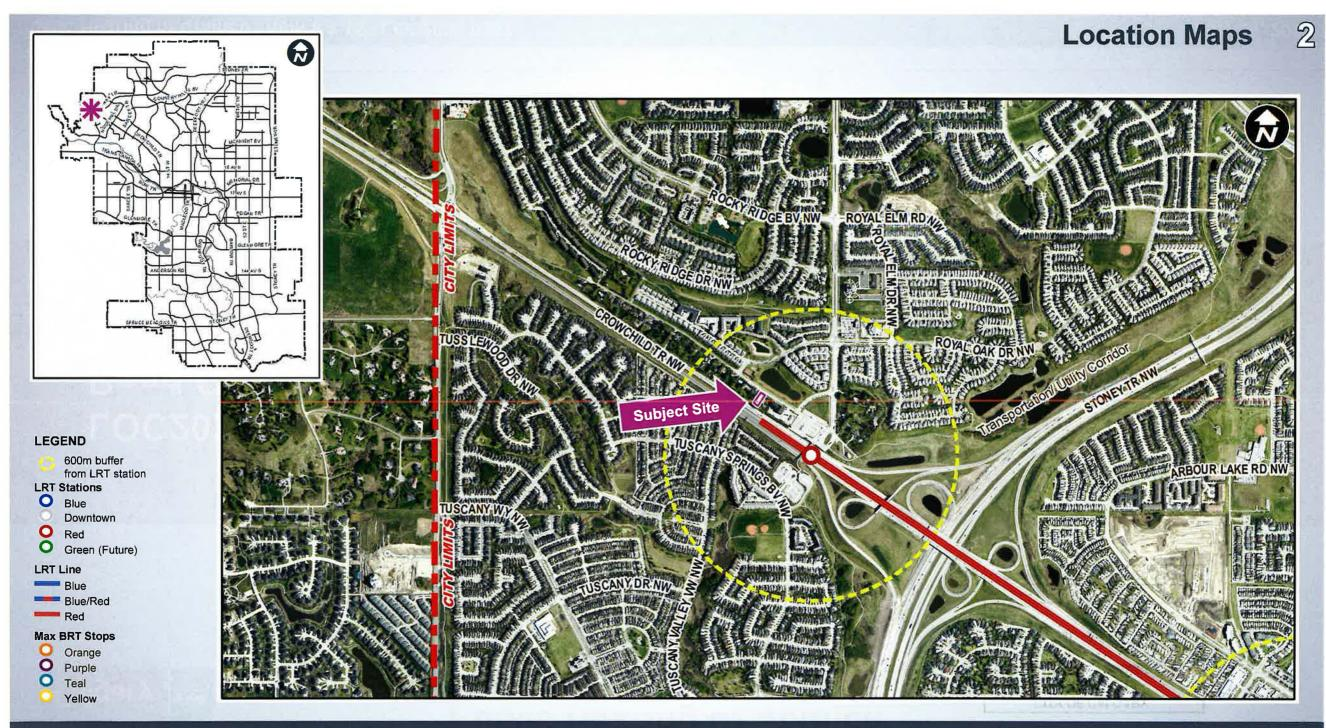
Public Hearing of Council Agenda Item: 8.1.15



LOC2020-0202 / CPC2021-0830 Road Closure & Land Use Amendment July 26, 2021

Public Hearing of Council - Item 8.1.15 - LOC2020-0202

July 26, 2021



Public Hearing of Council - Item 8.1.15 - LOC2020-0202

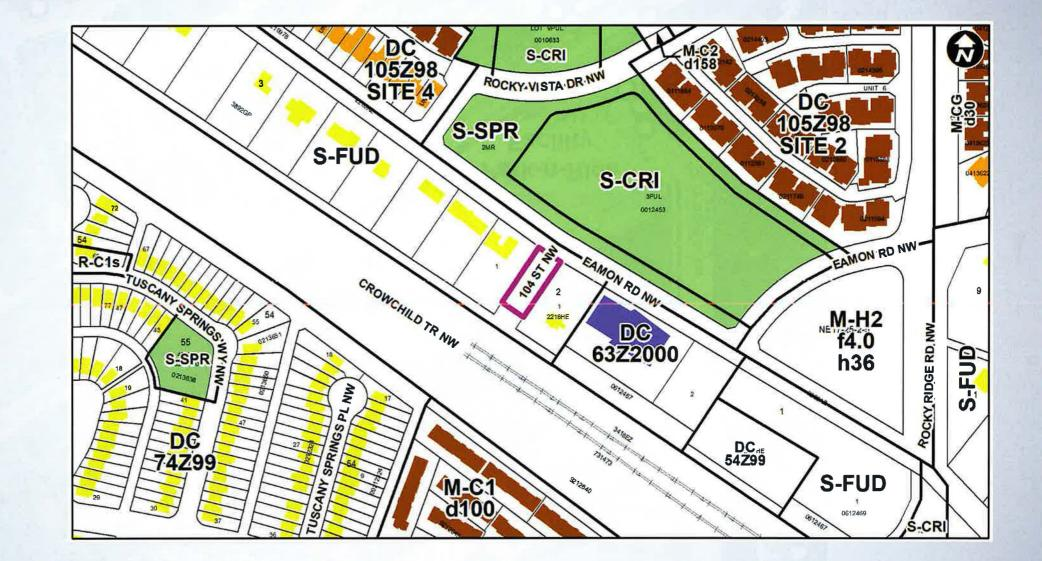


Public Hearing of Council - Item 8.1.15 - LOC2020-0202

July 26, 2021

Location Map Z

Surrounding Land Use



LEOFN

LEGEND Residential Low Density Residential Medium Density Residential High Density Commercial Heavy Industrial Light Industrial Parks and Openspace Public Service Service Station Vacant Transportation, Communication, and Utility Rivers, Lakes Land Use Site Boundary

Public Hearing of Council - Item 8.1.15 - LOC2020-0202



View of the site from Eamon Road NW

Public Hearing of Council - Item 8.1.15 - LOC2020-0202

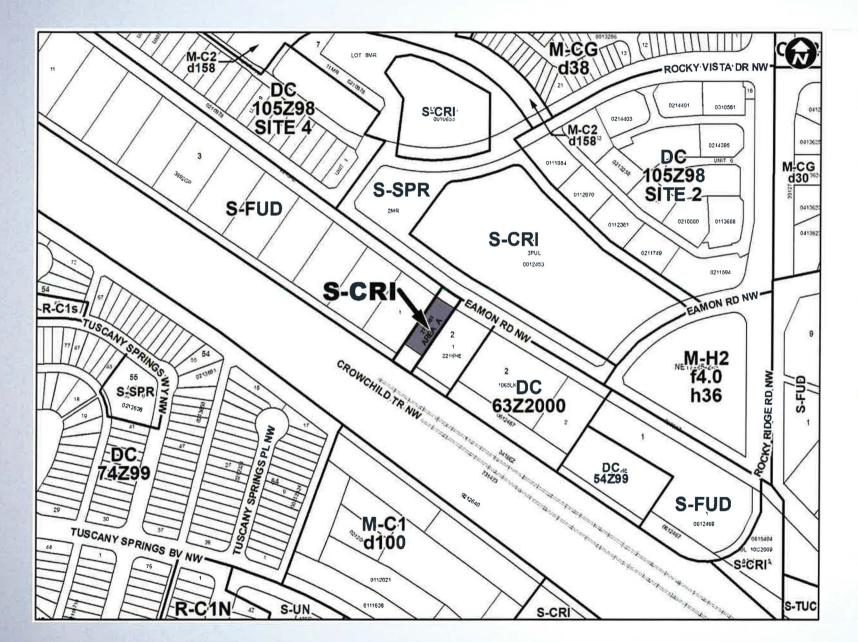


View of Eamon Road NW from the site

Public Hearing of Council - Item 8.1.15 - LOC2020-0202

Proposed Land Use Map

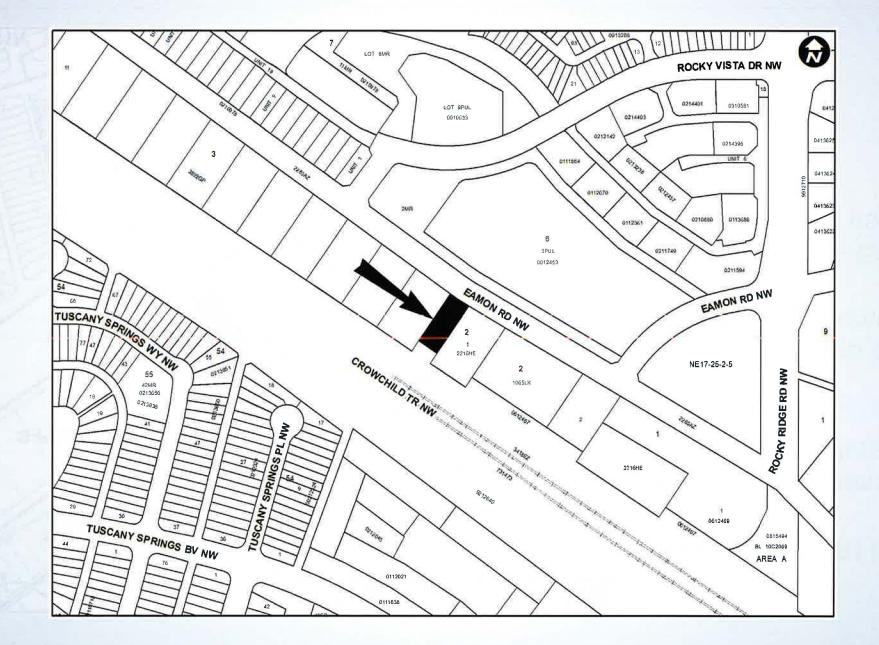




Proposed S-CRI District:

- Intended to primarily provide for infrastructure and utility facilities
- Uses operated by different levels of government
- Parking Lot Grade use is a discretionary use

Road Closure Sketch 8



Public Hearing of Council - Item 8.1.15 - LOC2020-0202

Calgary Planning Commission's Recommendation:

That Council hold a Public Hearing; and

- Give three readings to Proposed Bylaw 6C2021 for the closure of 0.10 hectares ± (0.25 acres ±) of road (Plan 2110081, Area 'A'), adjacent to 10313 Eamon Road NW, with conditions (Attachment 4); and
- Give three readings to Proposed Bylaw 116D2021 for the redesignation of 0.10 hectares ± (0.25 acres ±) of the closed road (Plan 2110081, Area 'A') adjacent to 10313 Eamon Road NW from Undesignated Road Right-of-Way to Special Purpose City and Regional Infrastructure (S-CRI) District.

Supplementary Slides

Site Photos 11





Driveway#1 for the residence located to the southeast

Driveway#2 for the residence located to the southeast

Public Hearing of Council - Item 8.1.15 - LOC2020-0202

Site Photos 12



View of the Crowchild Trail NW from the site View of the residence located to the northwest to the site

Public Hearing of Council - Item 8.1.15 - LOC2020-0202

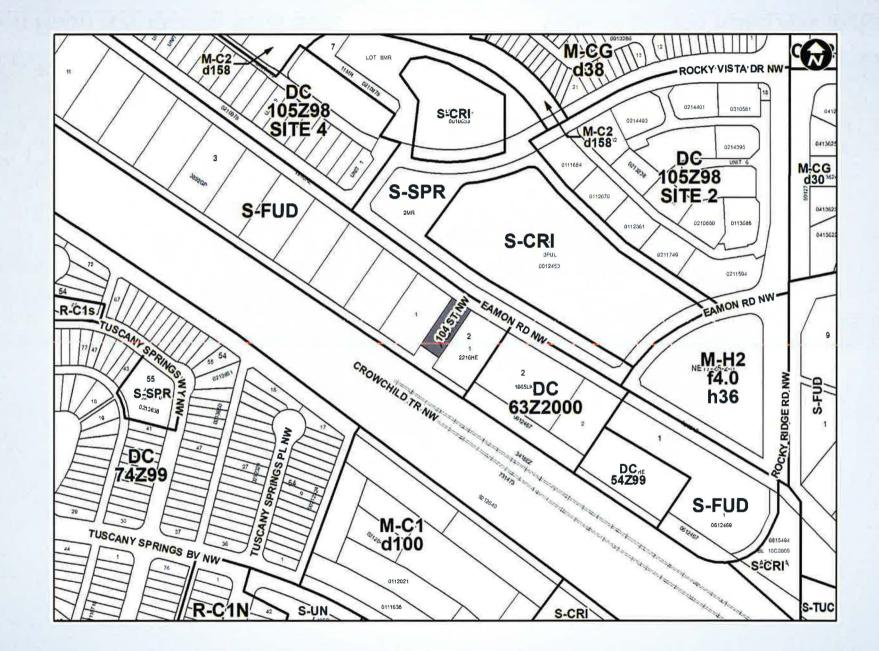


View of Eamon Road NW looking southeast

View of Eamon Road NW looking northwest

Public Hearing of Council - Item 8.1.15 - LOC2020-0202

Existing Land Use Map 14



Public Hearing of Council - Item 8.1.15 - LOC2020-0202

Public Outreach Summary 15

Applicant-led Outreach:

- Delivered letters
- Virtual information session
- On-site meeting

Administration-led Outreach:

- Seven (7) letters of opposition
- Petition in opposition signed by 20 residents