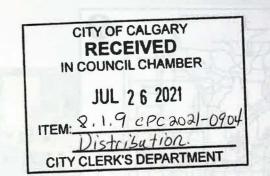
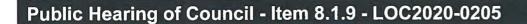


# Public Hearing of Council Agenda Item: 8.1.9



LOC2020-0205 / CPC2021-0904 Land Use Amendment July 26, 2021



July 26, 2021



Public Hearing of Council - Item 8.1.9 - LOC2020-0205



Public Hearing of Council - Item 8.1.9 - LOC2020-0205

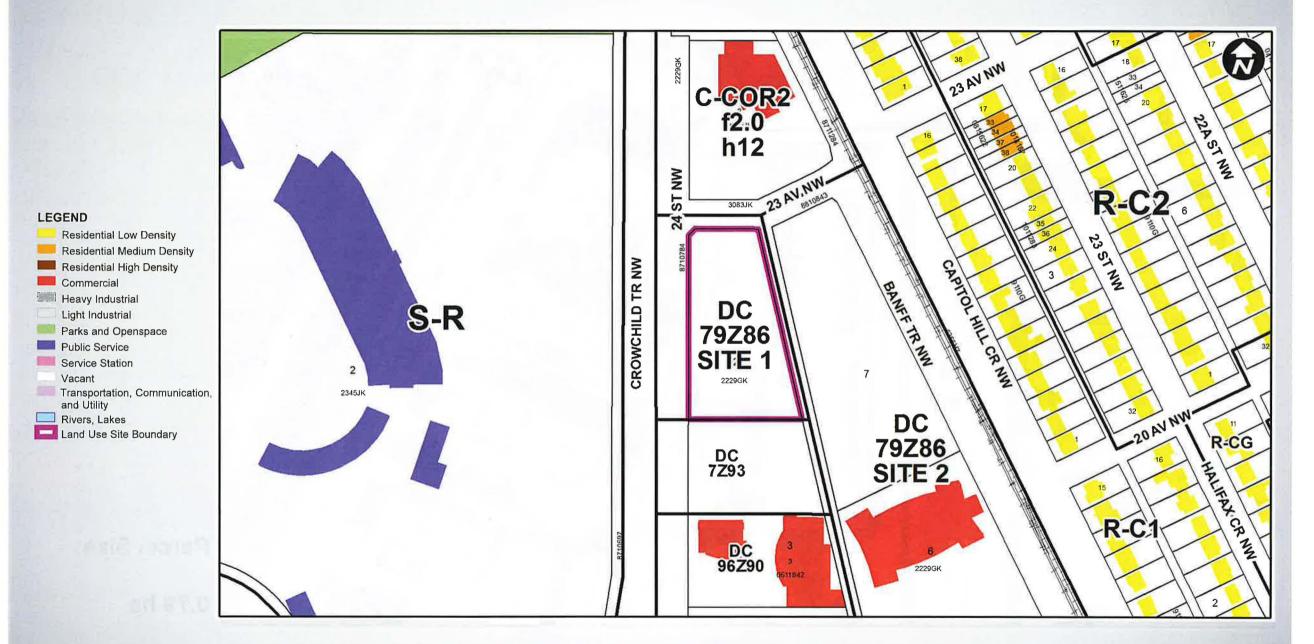
July 26, 2021

**Location Map** 

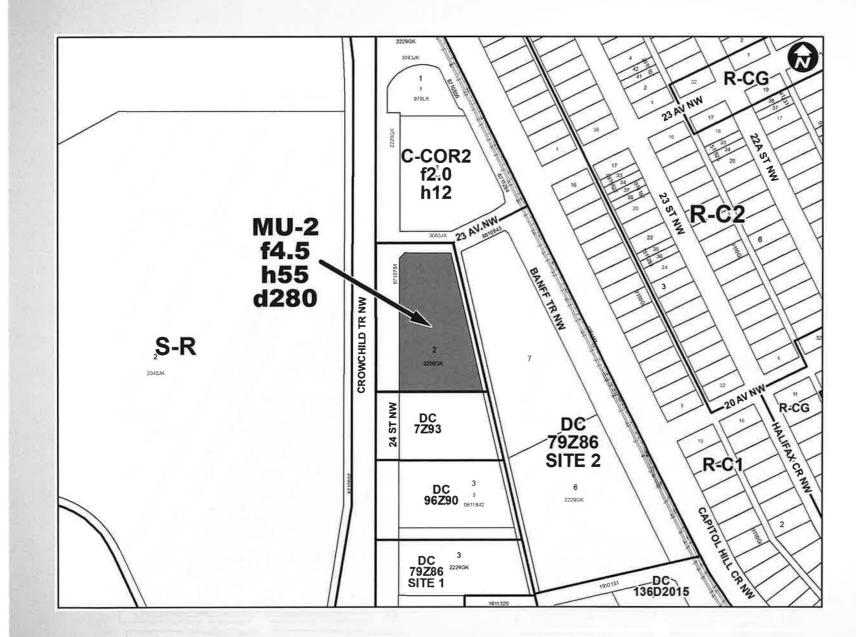
Z

### Surrounding Land Use

4



Public Hearing of Council - Item 8.1.9 - LOC2020-0205

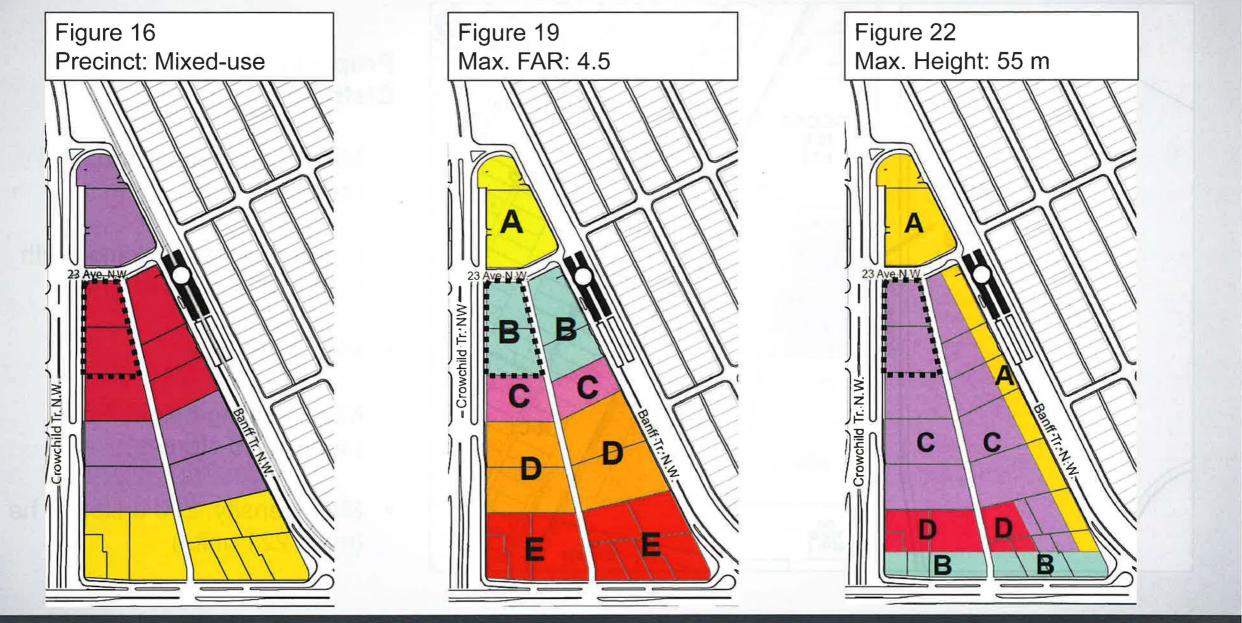


### Proposed Land Use Map

# Proposed MU-2f4.5h55d280 District:

- Mix of commercial and residential uses
- Street-oriented buildings with commercial uses at-grade
- Max. FAR: 4.5
- Max. building height: 55 m (approx. 16 storeys)
- Max. density: 280 units per ha (max. 221 units)

### **Banff Trail Station Area Redevelopment Plan (2011)**



Public Hearing of Council - Item 8.1.9 - LOC2020-0205

July 26, 2021

# **Calgary Planning Commission's Recommendation:**

That Council:

Give three readings to Proposed Bylaw 119D2021 for the redesignation of 0.79 hectares ± (1.96 acres ±) located at 2020 and 2112 Crowchild Trail NW (Portion of Plan 2229GK, Block 2) from Direct Control District to Mixed Use – Active Frontage (MU-2f4.5h55d280) District.

# **Supplementary** Slides

REPAIRED A PARTY AND A REPAIR AND A PARTY AND A PARTY





View of the site from 24 Street NW

Looking south on 24 Street NW

Public Hearing of Council - Item 8.1.9 - LOC2020-0205

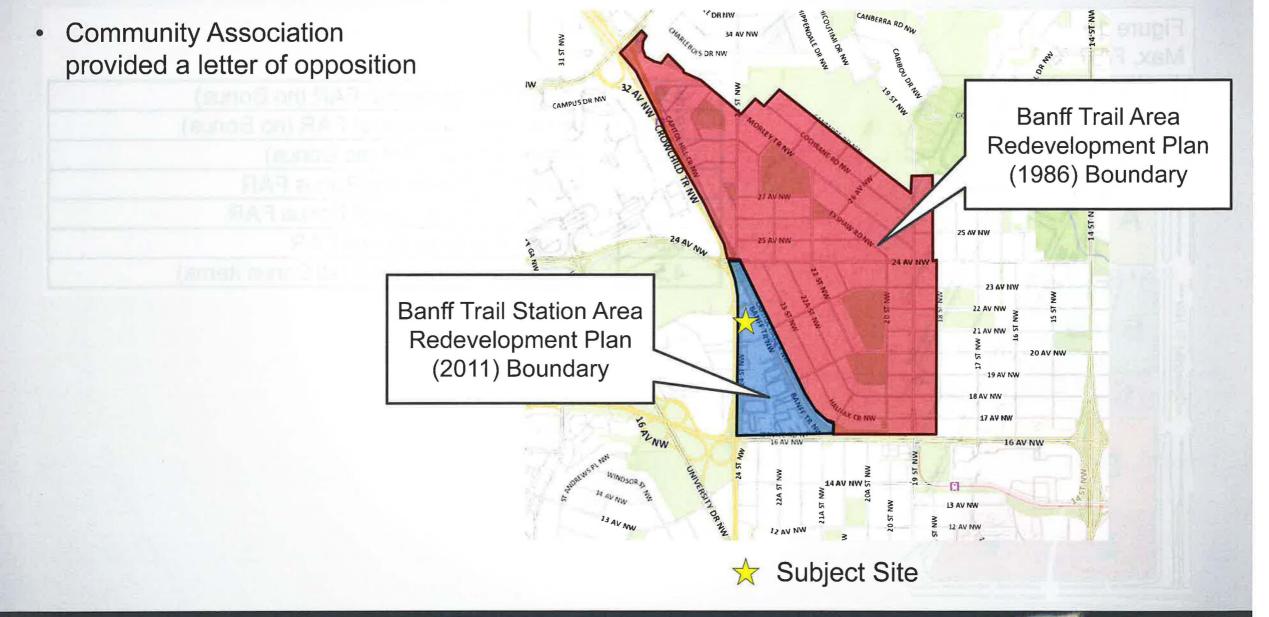


View of the site from 24 Street NW

Looking east at 23 Avenue NW

Public Hearing of Council - Item 8.1.9 - LOC2020-0205

Community Association Response

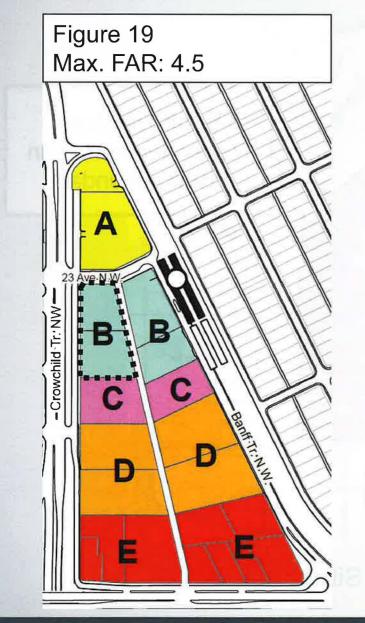


Public Hearing of Council - Item 8.1.9 - LOC2020-0205



Banff 1

# Banff Trail Station Area Redevelopment Plan (2011)

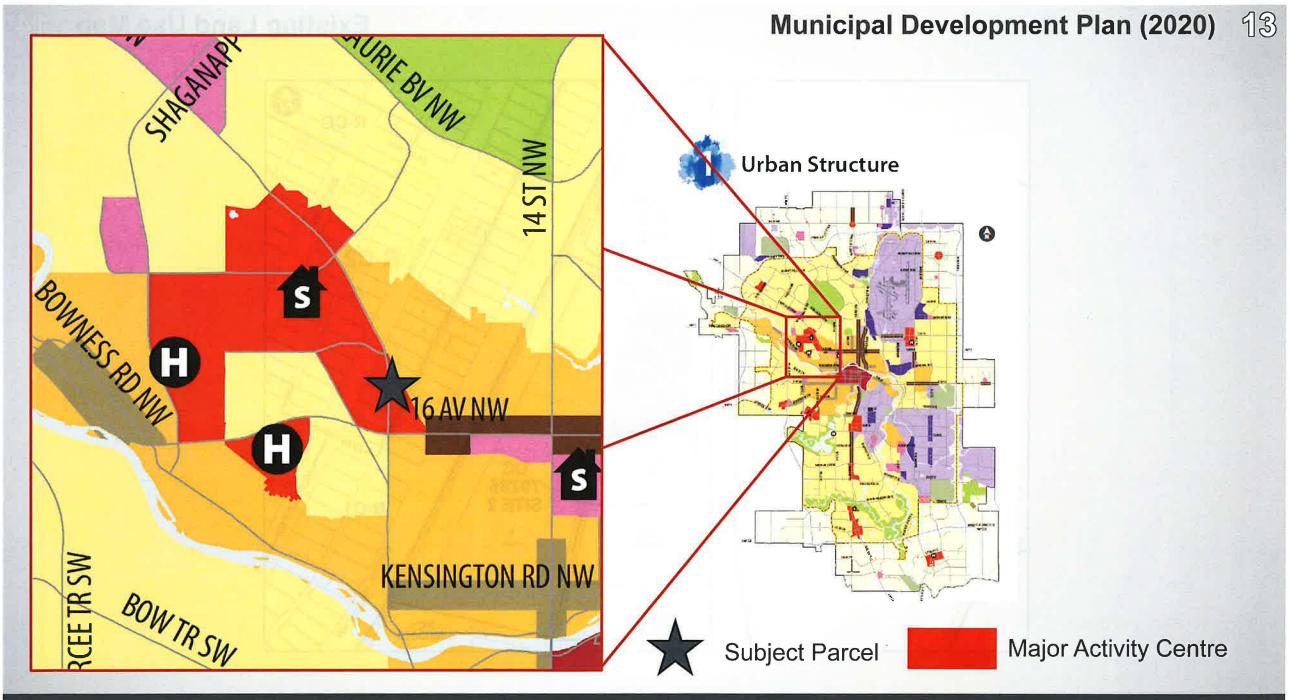


### Zone B

Γ	4.0	
Γ	3.0	
	4.0	
	-	
	-	
Γ	0.5	
	4.5	
_		

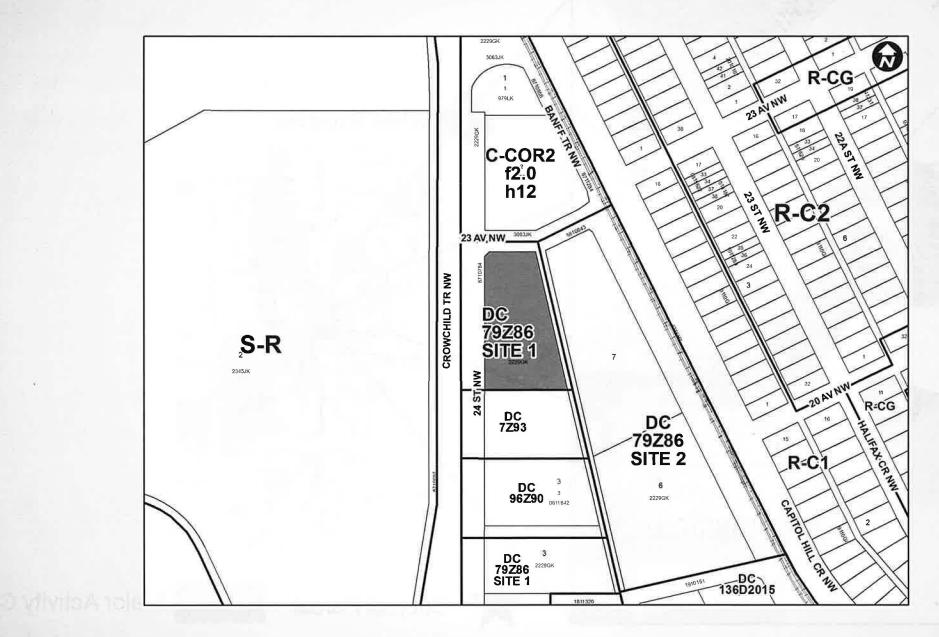
1		
maximum residential FAR (no Bonus)		
maximum commercial FAR (no Bonus)		
ſ	maximum site FAR (no Bonus)	
r	maximum residential Bonus FAR	
maximum commercial Bonus FAR		
	Active Frontage Bonus FAR	
r	maximum Bonus FAR (all Bonus items)	

Public Hearing of Council - Item 8.1.9 - LOC2020-0205



Public Hearing of Council - Item 8.1.9 - LOC2020-0205

### Existing Land Use Map 14



Public Hearing of Council - Item 8.1.9 - LOC2020-0205