#### BYLAW NUMBER 166D2017

### BEING A BYLAW OF THE CITY OF CALGARY TO AMEND THE LAND USE BYLAW 1P2007 (LAND USE AMENDMENT LOC2017-0011)

**WHEREAS** it is desirable to amend the Land Use Bylaw Number 1P2007 to change the land use designation of certain lands within the City of Calgary;

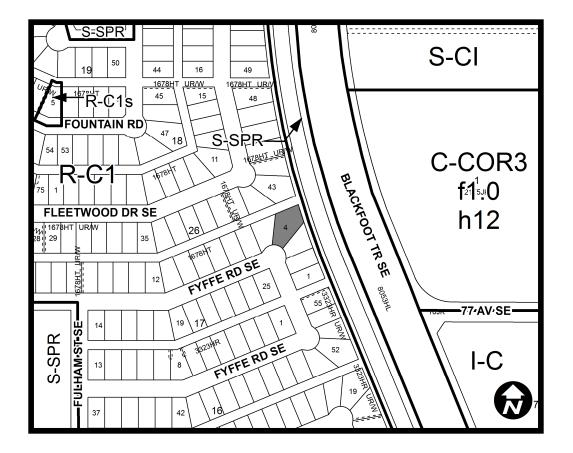
AND WHEREAS Council has held a public hearing as required by Section 692 of the <u>Municipal Government Act</u>, R.S.A. 2000, c.M-26 as amended;


# NOW, THEREFORE, THE COUNCIL OF THE CITY OF CALGARY ENACTS AS FOLLOWS:

1. The Land Use Bylaw, being Bylaw 1P2007 of the City of Calgary, is hereby amended by deleting that portion of the Land Use District Map shown as shaded on Schedule "A" to this Bylaw and substituting therefor that portion of the Land Use District Map shown as shaded on Schedule "B" to this Bylaw, including any land use designation, or specific land uses and development guidelines contained in the said Schedule "B".

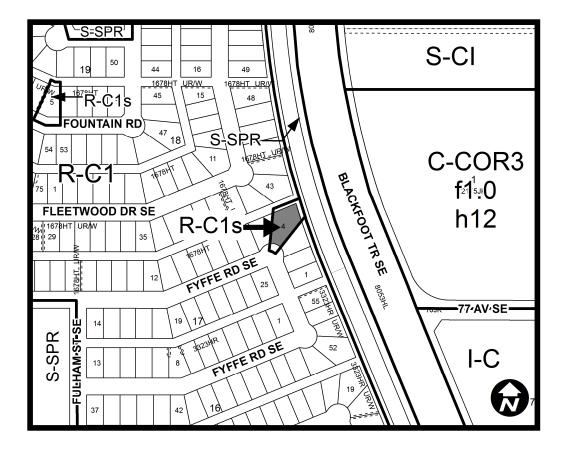
| 2. This Bylaw comes into force on the c    | late it is passed.                |          |         |
|--|-----------------------------------|----------|---------|
|  | $\langle \backslash \lor \rangle$ |          |         |
| READ A FIRST TIME THIS DAY OF              |                                   | _, 2017. |         |
| READ A SECOND TIME THIS DAY OF             | <u> </u>                          | , 2017.  |         |
|  | $\searrow$                        | , 2017.  |         |
|  |                                   |          |         |
| $\langle \bigcirc \rangle \rangle \rangle$ | MAYOR<br>SIGNED THIS              | DAY OF   | , 2017. |
|  |                                   |          | -       |
|  | CITY CLERK<br>SIGNED THIS         | DAY OF   | , 2017. |

## SCHEDULE A





### SCHEDULE B



PROPOSED