BYLAW NUMBER 34P2017

BEING A BYLAW OF THE CITY OF CALGARY TO AMEND THE SOUTH CALGARY/ALTADORE AREA REDEVELOPMENT PLAN BYLAW 13P86

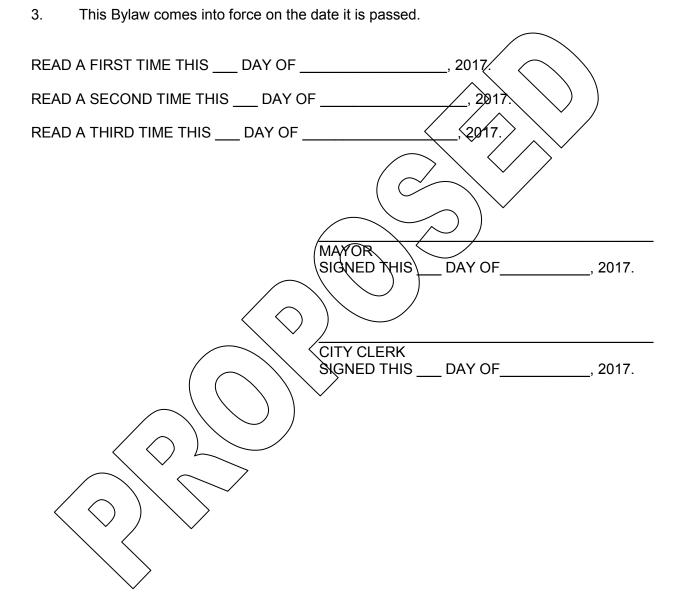
WHEREAS it is desirable to amend the South Calgary/Altadore Area Redevelopment Plan Bylaw 13P86, as amended;

AND WHEREAS Council has held a public hearing as required by Section 692 of the Municipal Government Act, R.S.A. 2000, c.M-26, as amended:

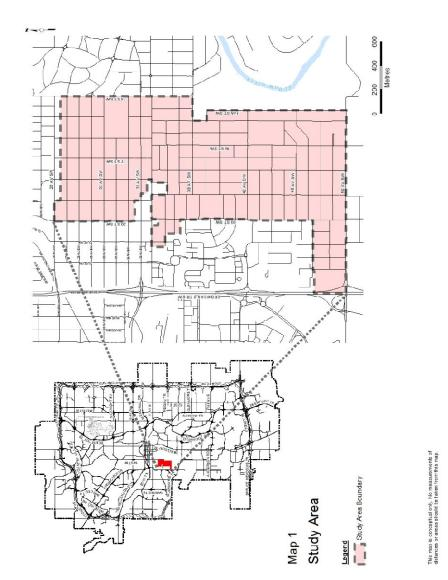
NOW, THEREFORE, THE COUNCIL OF THE CITY OF CALGARY ENACTS AS

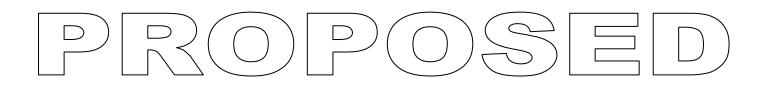
- 1. This Bylaw may be cited as the "South Calgary/Altadore Area Redevelopment Plan Amendment Number 26 Bylaw."
- 2. The South Calgary/Altadore Area Redevelopment Plan-attached) to and forming part of Bylaw 13P86, as amended, is hereby further amended as follows:
 - (a) Delete the existing Map 1 entitled "Study Area" and replace with the revised Map 1 entitled "Study Area", attached hereto as Schedule A.
 - (b) Delete the existing Map 2 entitled "Land Use Policy" and replace with the revised Map 2 entitled "Land Use Policy", attached hereto as Schedule B.
 - (c) Delete the existing Map 3 entitled "Sites Requiring Implementation Action" and replace with the revised Map 3 entitled "Sites Requiring Implementation Action", attached hereto as Schedule C.
 - (d) Delete the existing Map 4 entitled "Area School Facilities & Park / Open Space" and replace with the revised Map 4 entitled "Area School Facilities & Park / Open Space", attached hereto as Schedule D.

(e) Delete the existing Map 5 entitled "Transportation System" and replace with the vised Map 8 entitled "Transportation System", attached hereto as Schedule E.



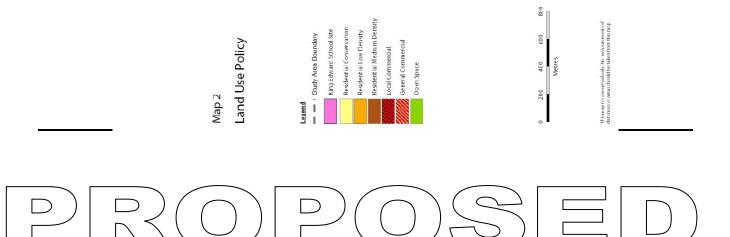




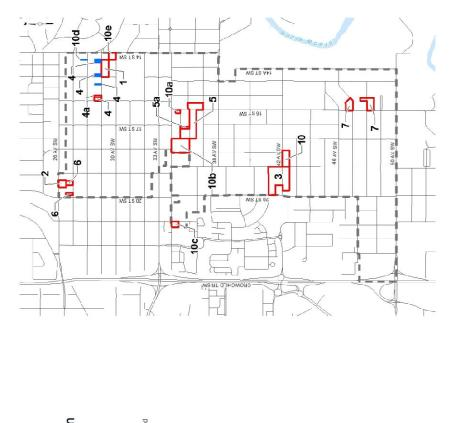


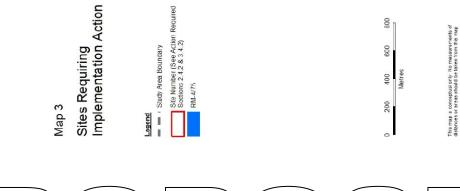
Schedule B











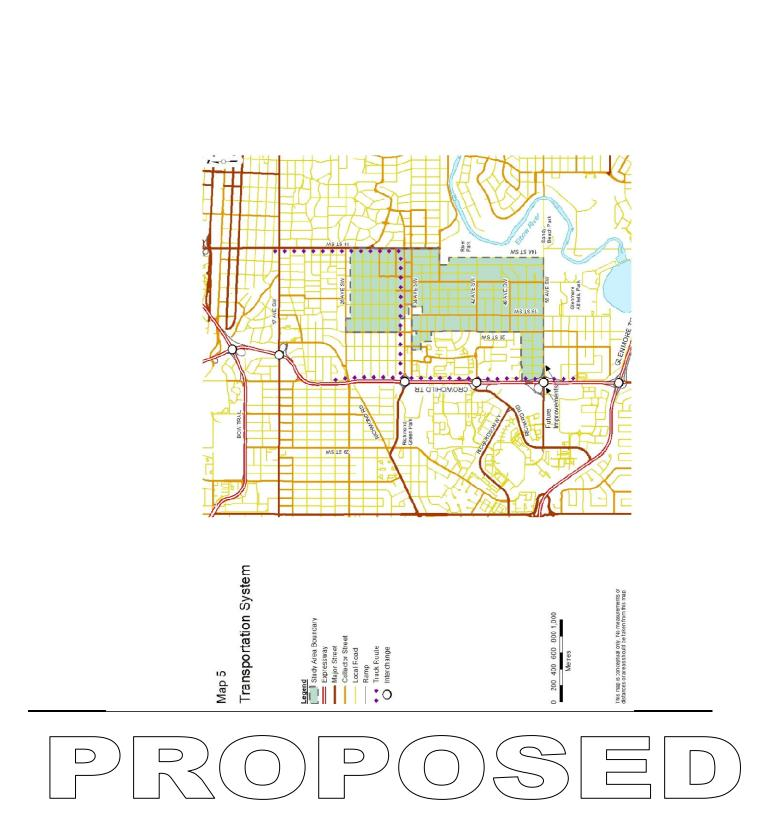
 \square



 \subset







Schedule E