

# Calgary Planning Commission Agenda Item: 7.2.4

51



# LOC2023-0370 Land Use Amendment

April 25, 2024

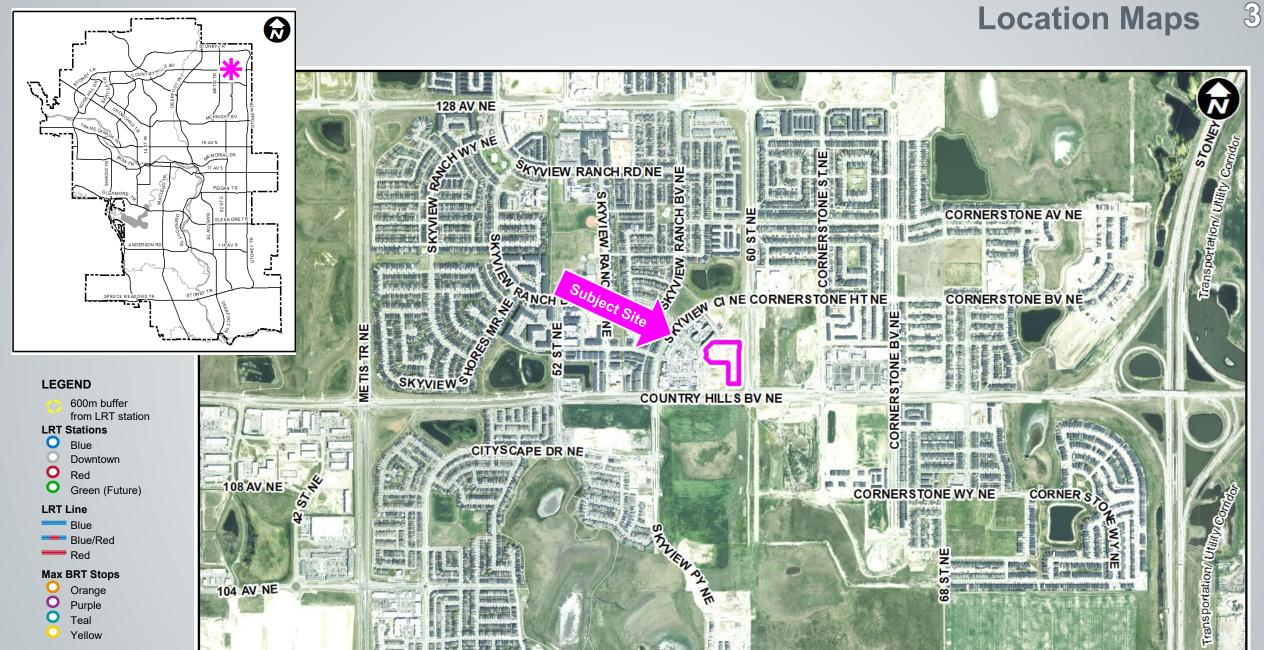
## **RECOMMENDATION:**

That Calgary Planning Commission recommend that Council:

Give three readings to the proposed bylaw for the redesignation of 1.91 hectares ± (4.72 acres ±) located at 6086 Country Hills Boulevard NE (Portion of Plan 1610366, Block 41, Lot 5) from the Commercial – Community 2 f3.0h26 (C-C2f3.0h26) District **to** Multi-Residential – High Density Medium Rise (M-H2) District.

2

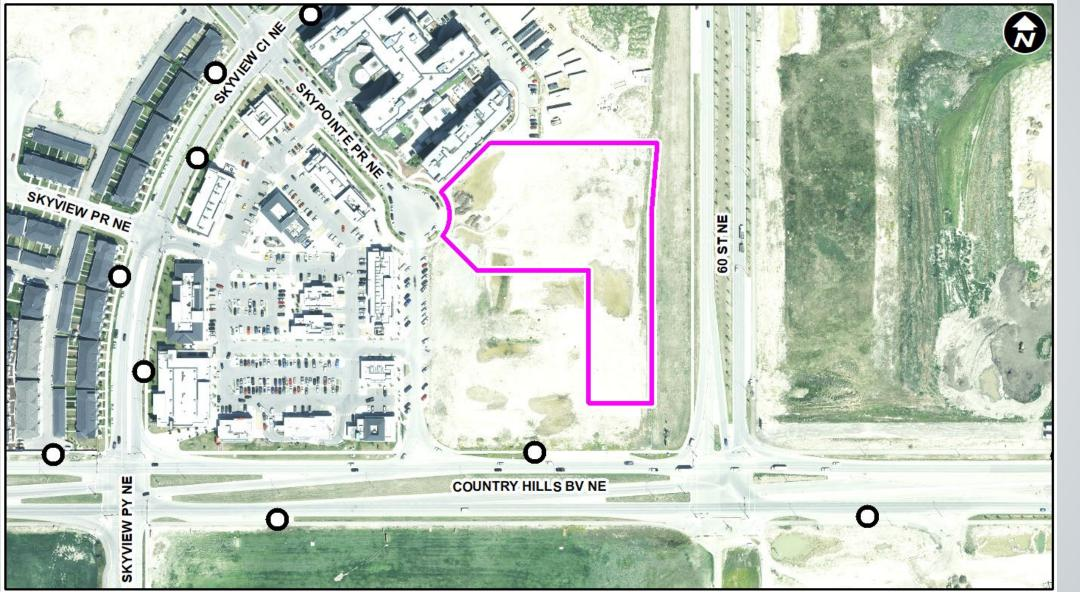
## **Location Maps**



### Calgary Planning Commission - Item 7.2.4 - LOC2023-0370

Location Map

4



LEGEND 600m buffer from LRT station LRT Stations 0 Blue Downtown 0 Red 0 Green (Future) LRT Line Blue Blue/Red Red Max BRT Stops 0 Orange Ο Purple 0 Teal Yellow O Bus Stop

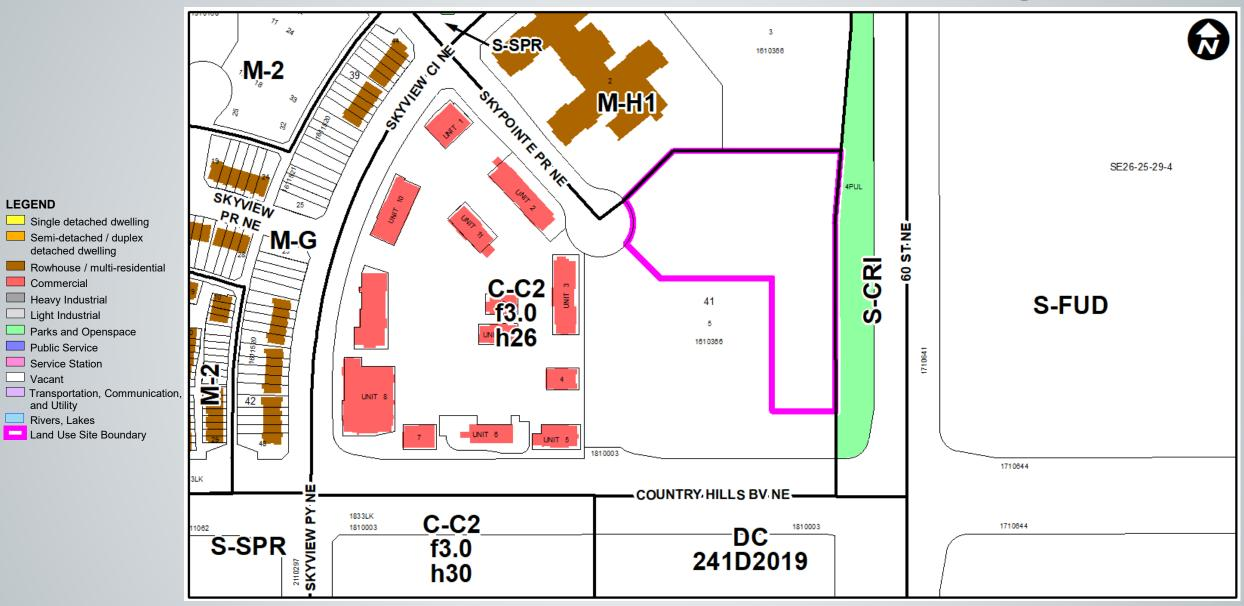
## Site Photos

5





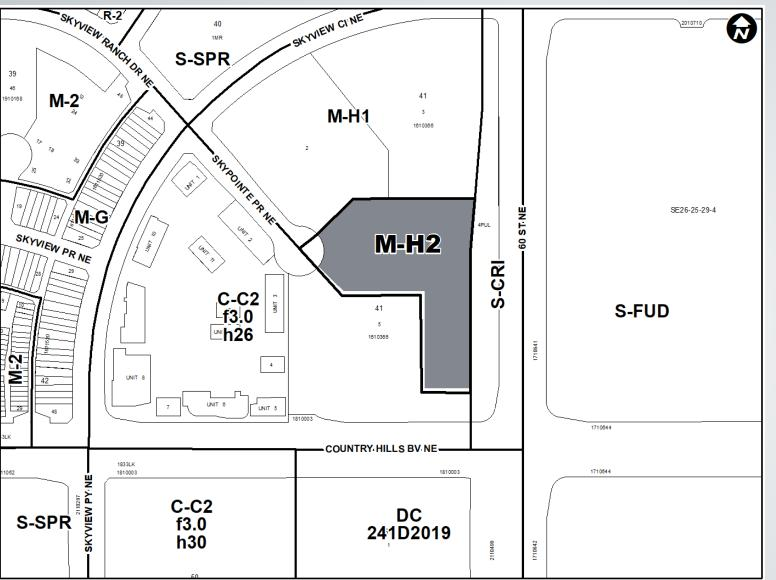
## Surrounding Land Use 6



# Surrounding Land Use 7





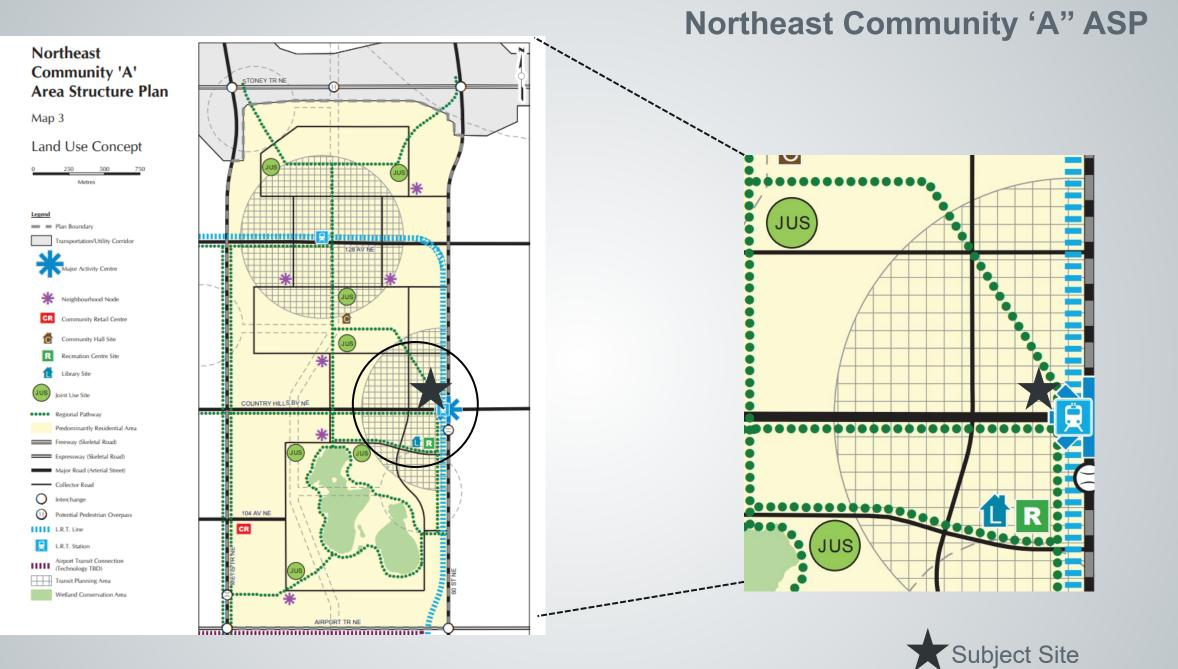


### Proposed Land Use Map

8

### **Proposed M-H2 District:**

- intended to accommodate high density multi-residential development;
- Allows for commercial uses on ground floor, however not required; and
- maximum FAR 5.0 and height of 52 metres



#### Calgary Planning Commission - Item 7.2.4 - LOC2023-0370

### April 25, 2024

9

# **RECOMMENDATION:**

That Calgary Planning Commission recommend that Council:

Give three readings to the proposed bylaw for the redesignation of 1.91 hectares ± (4.72 acres ±) located at 6086 Country Hills Boulevard NE (Portion of Plan 1610366, Block 41, Lot 5) from the Commercial – Community 2 f3.0h26 (C-C2f3.0h26) District **to** Multi-Residential – High Density Medium Rise (M-H2) District.

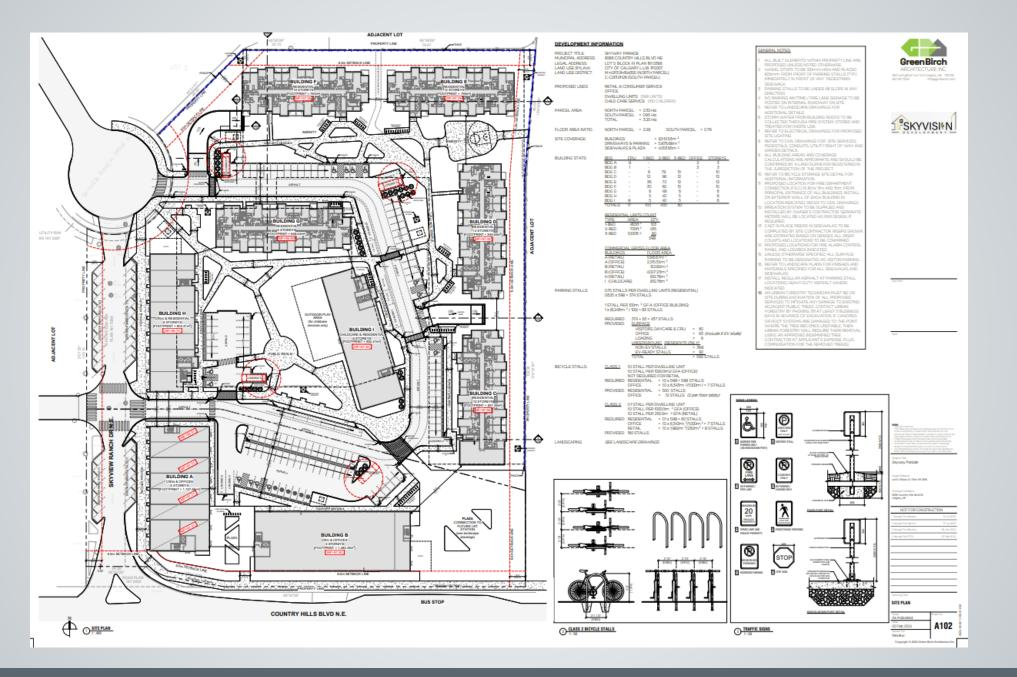
## 11

# **Supplementary Slides**

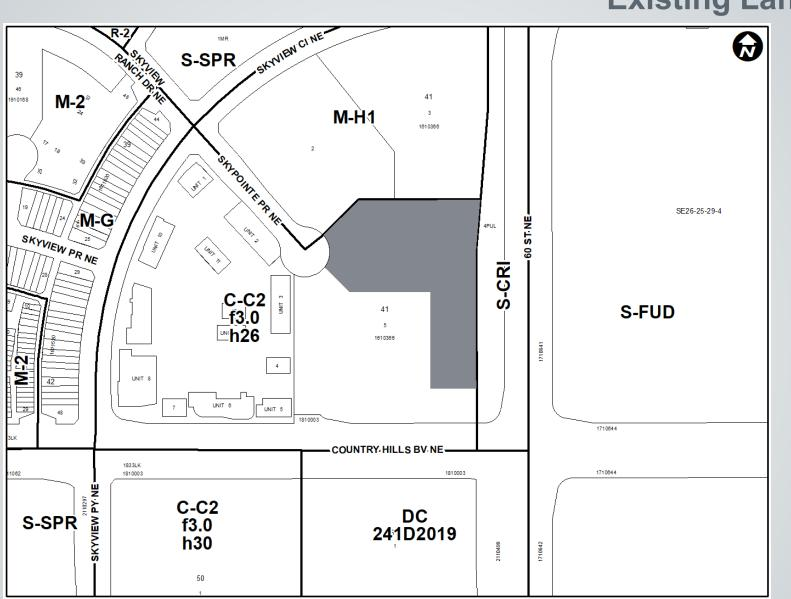
Calgary Planning Commission - Item 7.2.4 - LOC2023-0370

April 25, 2024





#### Calgary Planning Commission - Item 7.2.4 - LOC2023-0370



Existing Land Use Map 13