

## **Calgary Planning Commission**

Agenda Item: 7.1.2

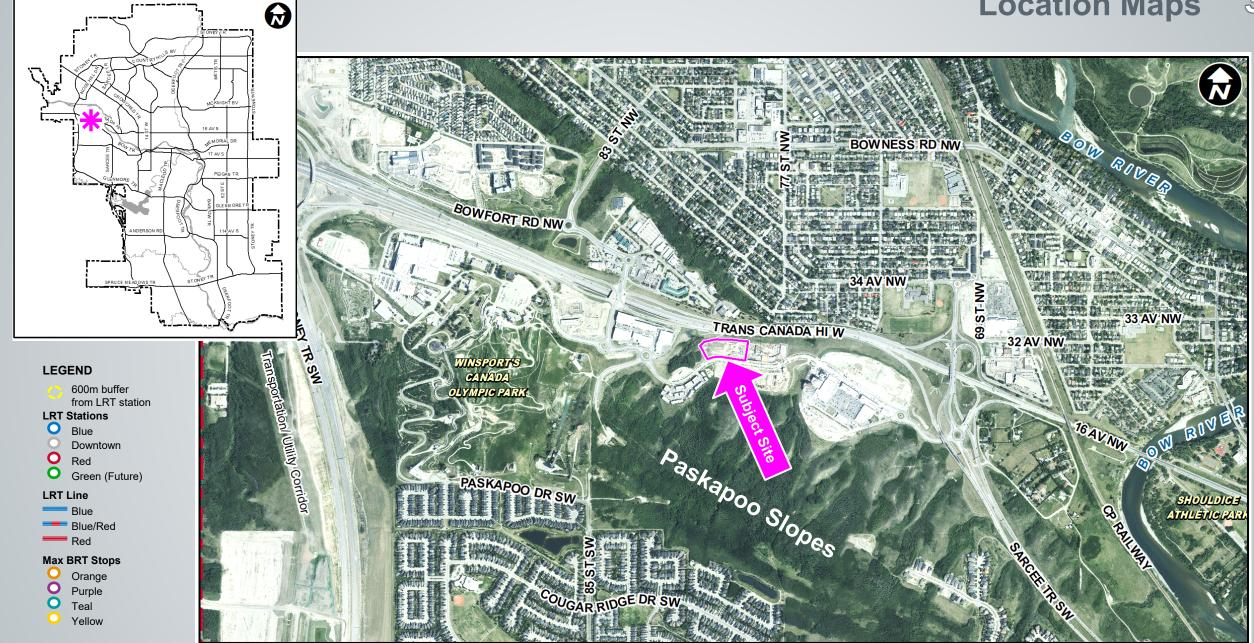


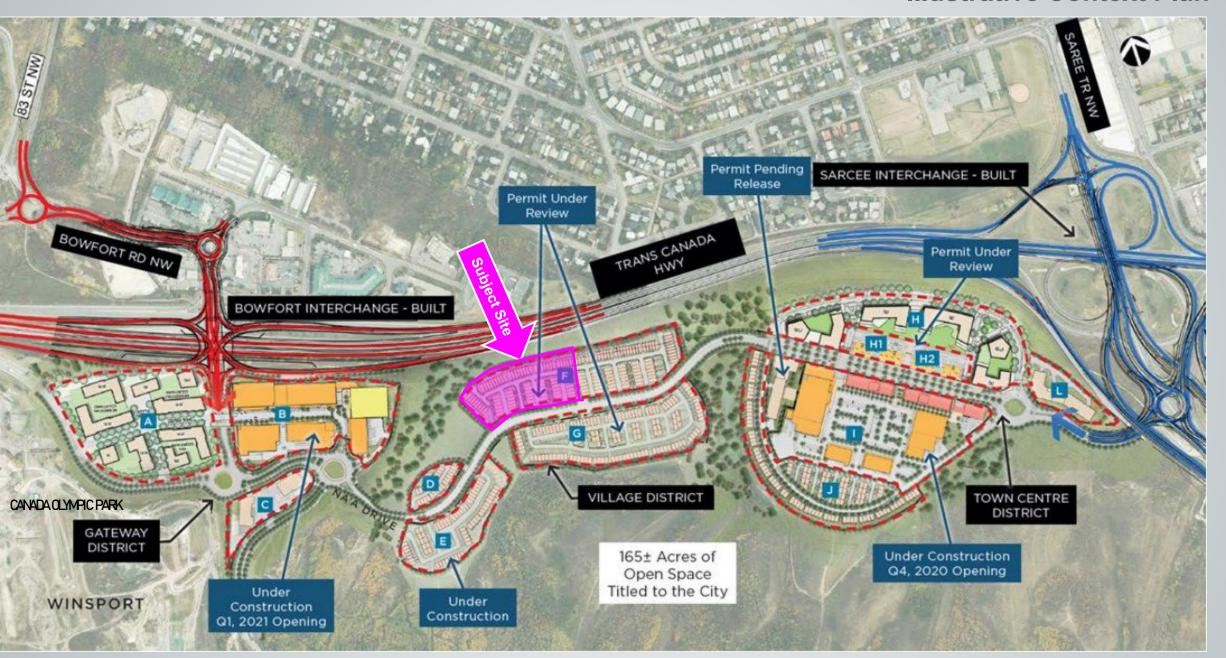
# DP2023-06487 Development Proposal

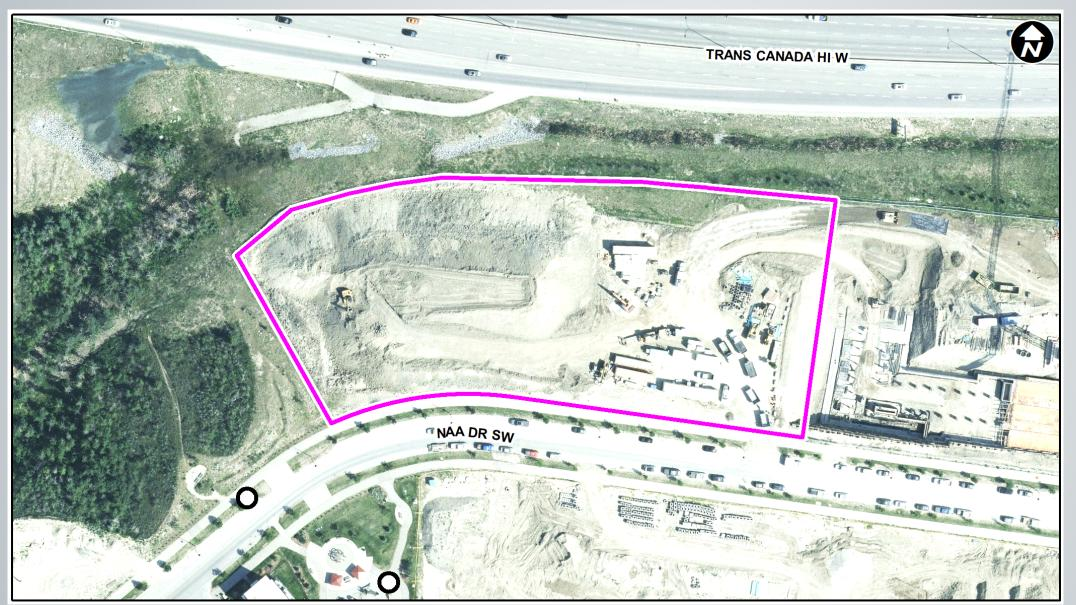
April 25, 2024

#### **RECOMMENDATION:**

That Calgary Planning Commission **APPROVE** the Development Permit (DP2023-06487) for New: Multi-Residential Development (3 phases, 2 buildings), Accessory Residential Building (clubhouse) at 1550 Na'a Drive SW (Plan 2110351, Block 2, Lot 9) with conditions (Attachment 2).







O Bus Stop


Parcel Size:

1.38 ha (3.41 ac)









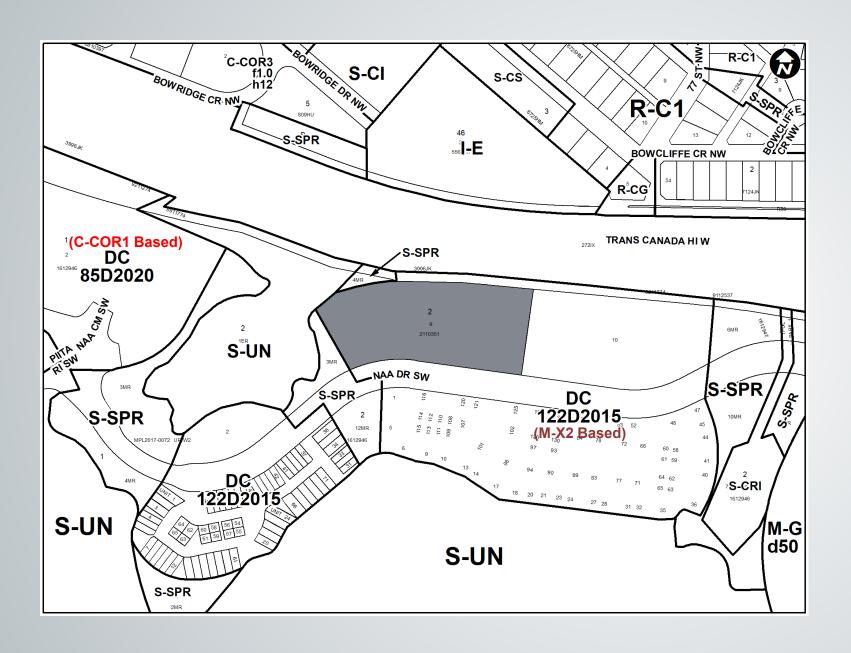


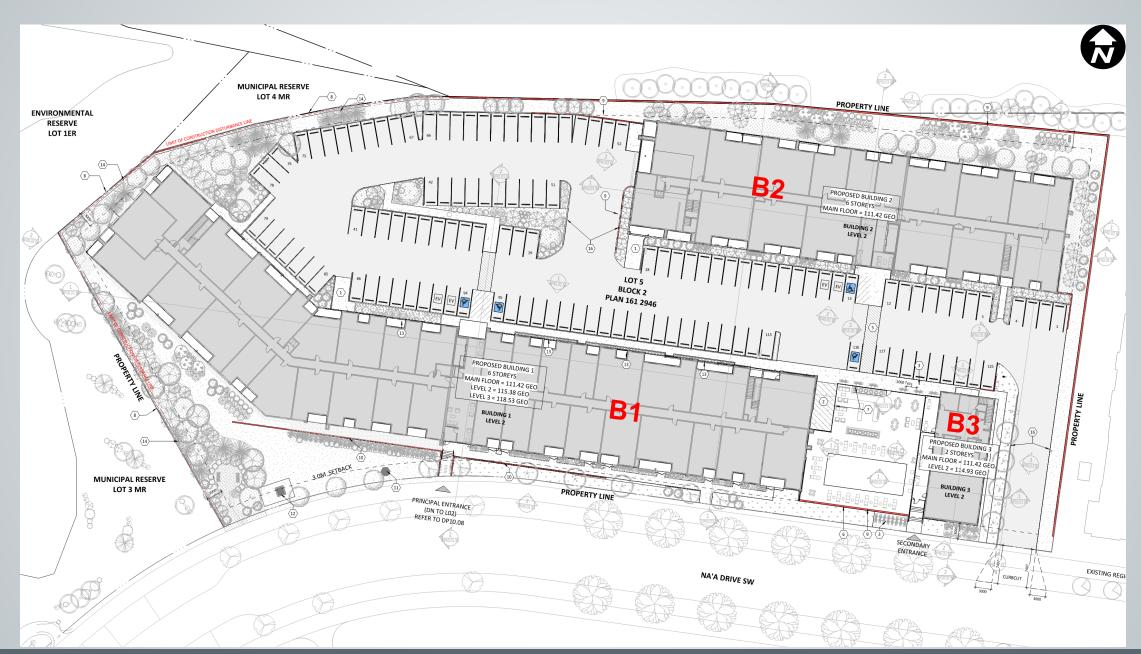


#### **Existing Land Use Map**

## **Direct Control (DC122D2015) District:**

- Based on Multi-Residential –
- Medium Profile Support Commercial (M-X2) District
- Maximum height = 21 metres
- No limits on floor area ratio





#### **Site Layout and Landscaping**



#### Clubhouse and Main Entry Way Along Na'a Drive 12





## Street-Oriented Units in Building B1 Along Na'a Drive 13





#### Pedestrian Entrance to Building B1 Along Na'a Drive 14



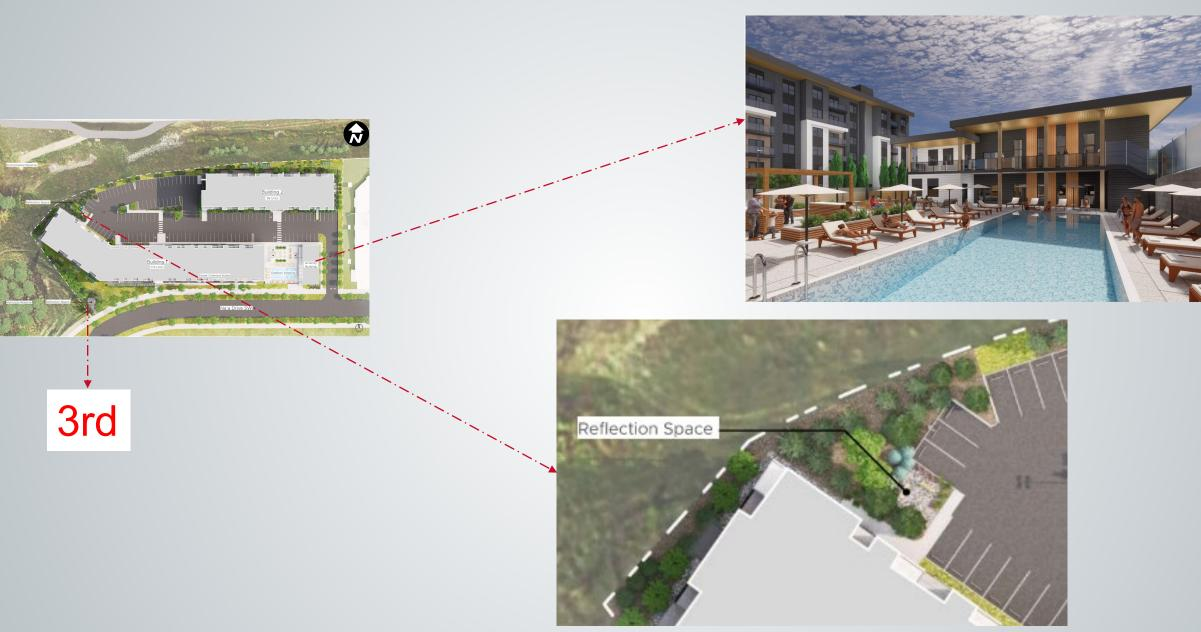


#### Interface of Building B1 Along Na'a Drive 15





#### Building B3 (Clubhouse) and Outdoor Amenity 16












#### Cultural & Indigenous Representations – Siiksinoko (Juniper) Circle 19





#### Cultural & Indigenous Representations – Street Facing Graphic Art 20



## Cultural & Indigenous Representations – Entry Pageantry 21



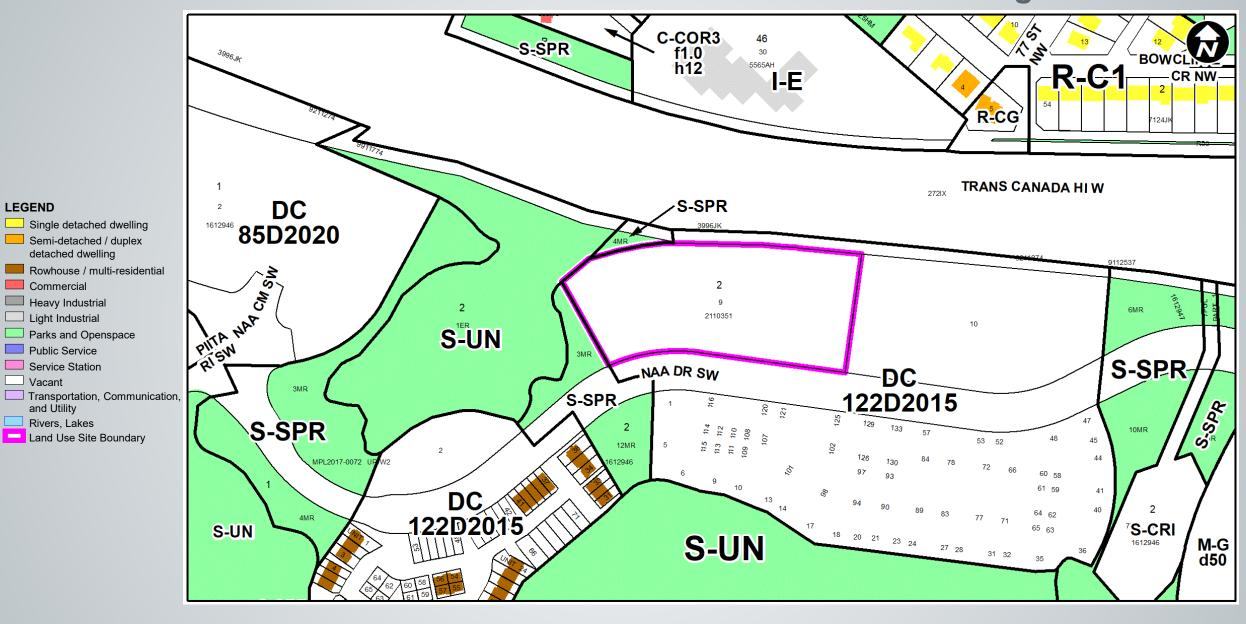
#### Cultural & Indigenous Representations – Large Format Artwork 22



#### **RECOMMENDATION:**

That Calgary Planning Commission **APPROVE** the Development Permit (DP2023-06487) for New: Multi-Residential Development (3 phases, 2 buildings), Accessory Residential Building (clubhouse) at 1550 Na'a Drive SW (Plan 2110351, Block 2, Lot 9) with conditions (Attachment 2).

#### **Supplementary Slides**





## ASP Building Heights Map 27

